# McKinlay Shire Biosecurity Plan 2019



#### **SUMMARY**

Invasive plants and animals have a significant impact on the environment, the economy (agriculture) and the community (culture, recreation, human health and social amenity).

The *Biosecurity Act 2014* (the Act) sets out a legal framework for the management of invasive plants and animals across the state of Queensland. The *Biosecurity Act 2014* mandates that Local Government must have a biosecurity plan for the management of Invasive Biosecurity Matter within its Local Government Area and is responsible for ensuring Invasive Biosecurity Matter is managed within its Local Government Area, in compliance with the *Biosecurity Act 2014*.

Under the Act, land managers, industry, the community and all levels of Government who deals with Invasive Biosecurity Matter or a carrier, or carries out an activity which poses a Biosecurity Risk, of causing a Biosecurity Event, to a Biosecurity Consideration, have a General Biosecurity Obligation to take all "Reasonable and Practical" measures to prevent or minimise that risk and adverse effects, to that Biosecurity Consideration.

The input of obligated stakeholders from across all sectors of the community is essential and has been drawn on through the development of the McKinlay Shire Biosecurity Plan 2019.

The McKinlay Shire Biosecurity Plan 2019 contains an integrated planning framework, which aims to facilitate communication, planning and commitment to "reasonable and practical" levels of management among all obligated stakeholders across the Local Government Area, in compliance with the Act.

The Plans integrated framework includes a linking five-year action plan and concludes with a review and evaluation process to monitor the adoption and effectiveness of the plans programs and actions to meet invasive biosecurity matter obligations listed under the *Biosecurity Act 2014*.

#### **ACKNOWLEDGMENTS**

The McKinlay Shire Biosecurity Plan 2019 has been developed by Gulf Catchments Biosecurity and Agribusiness Innovation (GCB&AI) and is inclusive of critical planning concepts identified within the North West Regional Biosecurity Strategy "The NW Vision".

GCB&AI would like to acknowledge the invaluable contributions from McKinlay Shire Council staff, landholders and organisations, which have supported the development of the McKinlay Shire Biosecurity Plan 2019.

- McKinlay Shire Council
- Pest Advisory Group members

#### © COPYRIGHT 2019

Published by, Gulf Catchments Biosecurity and Agribusiness Innovation.

The Copyright Act 1968 permits fair dealing for research or study, criticism or review including news reporting.

Select quotes, tables and diagrams maybe reproduced providing acknowledgement of the source is referenced. Please reference as Gulf Catchments Biosecurity and Agribusiness Innovation, McKinlay Shire Biosecurity Plan 2019, including date and pages.

Apart from any use permitted under the Copyright Act 1968, no part may be reproduced by any process, nor may any other exclusive right be exercised, without written permission from:

Gulf Catchments Biosecurity and Agribusiness Innovation Director, Scott Middleton PO Box 264 Normanton, QLD, 4890

#### Disclaimer

While every care is taken to ensure the accuracy of information contained within this document, Gulf Catchments Biosecurity and Agribusiness Innovation, McKinlay Shire Council or any other department or organisation involved in the development of this document shall not be liable for technical or other errors or omissions within its content. The reader/user accepts all risks and responsibility for losses, damage, expenses or consequence resulting from using or relying on information within this document.

## **Table of Contents** PART A: CONSULTATION AND PLANNING FRAMEWORK .......12 SECTION 2: STRATEGIC PROGRAMS.......21 STRATEGIC PROGRAM 1: STRATEGIC PLANNING AND MANAGEMENT......22 STRATEGIC PROGRAM 4: MONITORING AND ASSESSMENT.......27

SECTION 3: PEST ASSESSMENTSINVASIVE PEST ANIMALS ASSESSMENT	
Table 9: Invasive Pest Animal Assessment	
INVASIVE PEST PLANTS ASSESSMENT	
Table 10: Invasive Pest Plant Assessment	
SECTION 4: PEST PROGRAMS	
INVASIVE PEST ANIMAL PROGRAMS	
PREVENTION PROGRAM	
Table 11: Prevention	
ERADICATION PROGRAM	
Table 12: Eradication	
CONTAINMENT (A) PROGRAM	
Table 13: Containment (A)	
CONTAINMENT (B) PROGRAM	
Table 14: Containment (B)	
CONTAINMENT (C) PROGRAM	
Table 15: Containment (C)	45
INVASIVE PEST PLANT PROGRAMS	
PREVENTION PROGRAM	47
Table 16: Prevention	47
ERADICATION PROGRAM	50
Table 17: Eradication	50
CONTAINMENT (A) PROGRAM	51
Table 18: Containment (A)	51
CONTAINMENT (B) PROGRAM	54
Table 19: Containment (B)	54
CONTAINMENT (C) PROGRAM	57
Table 20: Containment (C)	57
SECTION 5: IMPLEMENTATION	
Figure 4: McKinlay Shire Council Invasive Pest Plant and Animal Programs	60
SECTION 6: REVIEW AND EVALUATION	
Table 21: Review and Evaluation – Operational Programs	
INVASIVE PEST PLANTS - CONTROL PROGRAMS	
Table 22: Review and Evaluation – Invasive Pest Plants - Control Programs	
INVASIVE PEST ANIMALS - CONTROL PROGRAMS	
Table 23: Review and Evaluation – Invasive Pest Animals - Control Programs	

LANDHOLDER PEST PLANTS INCENTIVE PROGRAM	64
Table 24: Review and Evaluation – Landholder Pest Plants Incentive Program	64
LANDHOLDER PEST ANIMALS INCENTIVE PROGRAM	64
Table 25: Review and Evaluation – Landholder Pest Animals Incentive Programs	64
PART C: APPENDICES	
APPENDIX 1: KEY FUNCTIONS, TOOLS AND POWERS UNDER THE BIOSECURITY ACT 2014	
The General Biosecurity Obligation (GBO)	
Invasive Biosecurity Matter	
•	
Prohibited Matter	
Restricted Matter	
KEY FUNCTIONS OF LOCAL GOVERNMENT	
Local Government Responsibilities	
Table 26: Local Government Responsibilities	
LOCAL GOVERNMENT COMPLIANCE TOOLS AND POWERS	
Figure 5: Biosecurity Act Instruments	
Authorised Officer (General Powers)	
Biosecurity Instruments	71
Local Government Subordinate Local Laws	72
APPENDIX 2: NATIONAL, STATE, REGIONAL AND LOCAL PEST PLANNING FRAMEWORKS	73
Commonwealth Government Frameworks	73
Table 27: Commonwealth Government frameworks	73
Queensland Government Frameworks	75
Table 28: Queensland Government frameworks	75
Local Government Frameworks	77
Table 29: Local Government frameworks	77
NRM Frameworks	77
Table 30: NRM frameworks	77
Land Management Frameworks	77
Table 31: Land Management Frameworks	77
APPENDIX 3: STAKEHOLDERS AND RESPONSIBILITIES	78
Table 32: Stakeholders and Responsibilities	
APPENDIX 4: INVASIVE PLANTS AND ANIMALS LISTED UNDER THE BIOSECURITY ACT 2014	81
PROHIBITED INVASIVE BIOSECURITY MATTER - INVASIVE ANIMALS	
Table 33: Prohibited Invasive Biosecurity Matter – Invasive Animals (Schedule 1, Part 4)	81
RESTRICTED INVASIVE BIOSECURITY MATTER – INVASIVE ANIMALS	82

Table 34: Restricted Invasive Biosecurity Matter – Invasive Animals (Schedule 2, Part 2)	82
PROHIBITED INVASIVE BIOSECURITY MATTER - INVASIVE PLANTS	83
Table 35: Prohibited Invasive Biosecurity Matter – Invasive Plants (Schedule 1, Part 3)	83
RESTRICTED INVASIVE BIOSECURITY MATTER – INVASIVE PLANTS	84
Table 36: Restricted Invasive Biosecurity Matter – Invasive Plants (Schedule 2, Part 2)	84
APPENDIX 5: CATCHMENT BASED INVASIVE PLANTS AND ANIMALS OF THE MCKINLAY SHIRE LOCAL GOVER	
APPENDIX 6: A GUIDE TO SECTION 3: PEST ASSESSMENTS	
STEP 1: GEOGRAPHICAL ASSESSMENT	
STEP 2: RISK ASSESSMENT	93
STEP 3: STATE AND NATIONAL SIGNIFICANCE	98
STEP 4: Threshold	102
Figure 6: Pest Continuum of Activity and Correlation to Threshold Management Objective Variations	103
Threshold Management Objective Definitions	104
APPENDIX 7: MCKINLAY SHIRE COUNCIL BIOSECURITY ACTION PLAN	106
MCKINLAY SHIRE COUNCIL BIOSECURITY ACTION PLAN	
Five Year Invasive Plants and Animals Program Table 39: McKinlay Shire Council Invasive Plant and Animal Programs and Budget 2019 / 2020	
Table 40: McKinlay Shire Council Five Year Invasive Plant and Animal Programs and Budget 2019 / 2024	
McKinlay Shire - Operational Programs	
Operational Program - Commitment to Effective Planning and Management (Prevention, Surveillance, Contai	
Impact Reduction, Monitoring and Assessment)	
Table 41: Commitment to Effective Planning and Management	109
Operational Program - Education and Awareness	113
Table 42: Education and Awareness	113
McKinlay Shire - Control Programs	117
Invasive Pest Plants Program: Urban Districts (Local Government Lands and Trustee Reserves)	117
Table 43: Invasive Pest Plants Program: Urban Districts	117
Invasive Pest Plants Program: Rural Districts (Local Government Lands and Trustee Reserves)	119
Table 44: Invasive Pest Plants Program: Rural Districts	119
Invasive Pest Plants Program: Rural Districts (Stock Routes)	122
Table 45: Invasive Pest Plants Program: Rural Districts (Stock Routes)	122
Invasive Pest Plants Program: Rural Districts (Rural Roads)	124
Table 46: Invasive Pest Plants Program: Rural Districts (Rural Roads)	124
Invasive Pest Animals Program: Urban Districts (Local Government Lands, Trustee Reserves and Residential Lo	
Table 47: Pest Animals Program: Urban Districts	

Pest Animals Program: Urban Districts (Local Government Lands, Trustee Reserves and Residential Local Law	
Compliance) - (Budget Item No. 7 & 8)	126
APPENDIX 8: MCKINLAY SHIRE LANDHOLDER INCENTIVE PROGRAMS	128
McKinlay Shire Council Invasive Pest Plants Incentive Program	129
Table 48: Landholders Invasive Pest Plants Incentive Program	130
McKinlay Shire Council Invasive Pest Animals Incentive Program	132
Table 49: Landholders Invasive Pest Animals Incentive Program	133
APPENDIX 9: INVASIVE BIOSECURITY MATTER DECLARATION	135
APPENDIX 10: MCKINLAY SHIRE PEST ALERT LIST	
Table 50: McKinlay Shire Pest Animal Alert List	137
Table 51: McKinlay Shire Pest Plant Alert List	138
APPENDIX 11: MCKINI AY SHIRE COLINCII BIOSECURITY SURVEILLANCE PROGRAM	139

#### **GLOSSARY**

MSC McKinlay Shire Council

**GCB&AI** Gulf Catchments Biosecurity and Agribusiness Innovation

SGNRM Southern Gulf NRM Ltd

**DCQ** Desert Channels Queensland Ltd

NRM Natural Resource Management

**BQ** Biosecurity Queensland

**DES** Department of Environment and Science

**TMR** Transport and Main Roads

Rangers Indigenous Ranger Groups

**The Plan** McKinlay Shire Biosecurity Plan 2019

The Act Biosecurity Act 2014

**GBO** General Biosecurity Obligation

**LGA** Local Government Area

PAG Pest Advisory Group

**BPM** Best Practice Management

**IBMD** Invasive Biosecurity Matter Declaration

**WoNS** Weed of National Significance

**TAP** Threat Abatement Plan

QIP&AS Queensland Invasive Plants & Animals Strategy 2019-2024

**SOP** Standard Operating Procedure

**COP** Code of Practice

**IBM** Invasive Biosecurity Matter

**GCPTF** Gulf Catchments Pest Task Force

**ACDC** Agricultural Chemicals Distribution Control, chemical user certification

#### **DEFINITIONS**

#### Stakeholder / All Stakeholders

Stakeholder refers to land owners, leasee, trustee, managers, employees, contractors, industry, community, visitors and all levels of Government who deal with invasive biosecurity matter, a carrier or carry out an activity which mandates General Biosecurity Obligations (responsibility) for the management of invasive plants and animals.

#### **All Landholders**

All landholders refers to private landholders, leasee, trustee, land managers, corporations or Government agencies that own or have responsibility for land within the Local Government Area.

#### \*Note:

As the *Biosecurity Act 2014* does not provide a quantitative or tangible definition for "reasonable and practical" or "Significant", it is up to Local Government to determine the definition of what is "Significant" and what is a "Reasonable and Practical" level of management under the General Biosecurity Obligation and in compliance with the Act.

#### "Reasonable and Practical"

"Reasonable and Practical" refers to operational and on ground management, demonstrated through a generalised pest invasion curve of best practice management (feasibility and achievability) under the full spectrum or on ground continuum of activity (Figure 6) which applies to all pests generally, regardless of significance. As the continuum of activity reflects reasonable and practical levels of management. Any variation to Threshold Management Objectives outside of the (reasonable and practical) continuum of activity (at a catchment level), should be limited to reflect on ground feasibility and achievability, with the aim of progressing through the full spectrum or continuum of activity and ensuring correlation with obligations under the Act.

#### "Significant" (refers to both risk and adverse effect)

"Significant" risk;

- Pests listed as Prohibited Matter
- An invasive pest listed as a significant threatening process and/or a priority for management across a designated area, within one or more State or National Frameworks.
- An <u>isolated or localised</u> (declared or non-declared) emerging pest which is currently demonstrating extensive establishment, spread and likely adverse effect (biosecurity event), and the risk or cause of adverse effects can be quantified and validated as "Significant" to a biosecurity consideration across a catchment area, Local Government Area or the region.

#### "Significant" adverse effect;

• An invasive pest (declared or non-declared) which is currently demonstrating extensive establishment, spread and likely adverse effect (biosecurity event) and the cause of adverse effects can be quantified and validated as "Significant" to a biosecurity consideration across a catchment area, Local Government Area or the region.

#### **KEY TERMS AND DEFINITIONS UNDER THE BIOSECURITY ACT 2014**

#### **General Biosecurity Obligation (GBO)**

The general biosecurity obligation applies to a person who deals with biosecurity matter or a carrier, or carries out an activity, if the person knows or ought reasonably to know that the biosecurity matter, carrier or activity poses or is likely to pose a biosecurity risk. The person has a general biosecurity obligation (GBO) to take all reasonable and practical measures to prevent or minimise the biosecurity risk. The person(s) has an obligation (GBO) to prevent or minimise adverse effects on a biosecurity consideration, of the person's dealing with the biosecurity matter or carrier or carrying out the activity. The person(s) must also minimise the likelihood of causing a biosecurity event or limit the consequences of a biosecurity event caused, by dealing with the biosecurity matter or carrier or carrying out the activity. The Person(s) must not to do or omit to do something if the person knows or ought reasonably to know that doing or omitting to do the thing may exacerbate the adverse effects, or potential adverse effects, of the biosecurity matter, carrier or activity on a biosecurity consideration.

#### **Biosecurity Matter**

Biosecurity matter is a living thing, other than a human or part of a human; or a pathogenic agent that can cause disease in a living thing, other than a human; or in a human, by the transmission of the pathogenic agent from an animal to the human; or a disease; or a contaminant.

#### **Biosecurity Risk**

A biosecurity risk is a risk of any adverse effect on a biosecurity consideration caused by, or likely to be caused by biosecurity matter; or dealing with biosecurity matter or a carrier; or carrying out an activity relating to biosecurity matter or a carrier.

#### **Biosecurity Event**

A biosecurity event is an event comprising something that has happened, is happening or may happen; and has had, is having or may have a "significant" adverse effect on a biosecurity consideration and was or is being caused by, or may be or may have been caused by, biosecurity matter.

#### **Biosecurity Consideration**

A biosecurity consideration is defined as being; human health, social amenity, the economy or the environment.

#### **Deals With**

The term "Deals With" refers to biosecurity matter or a carrier, including to keep or possess, whether intentionally or otherwise, conduct experiments with, produce, manufacture, use in the course of manufacture, breed, propagate, grow, raise, feed, culture, distribute, import, transport, dispose of, buy or supply biosecurity matter or carrier.

#### Carrier

A carrier is any animal or plant, or part of any animal or plant, or any other thing capable of moving biosecurity matter attached to, or contained in, the animal, plant or other thing from a place to another place. Or containing biosecurity matter that may attach to or enter another animal or plant, or part of another animal or plant, or another thing.

#### Thing

Means a thing, whether dead, alive, or inanimate and includes a human.

#### Contaminant

A contaminant is anything that may be harmful to animal or plant health or pose a risk of any adverse effect on a biosecurity consideration.

#### Key Terms and Definitions under the Biosecurity Act 2014 continued......

#### **Prohibited Matter - Invasive Biosecurity Matter**

Is not currently present in Queensland and there are reasonable grounds to believe that the matter may have a significant adverse effect on a biosecurity consideration. Prohibited matter must be reported to an inspector without delay (s36).

#### **Restricted Matter - Invasive Biosecurity Matter**

Found in Queensland and may have an adverse effect on a biosecurity consideration if restrictions are not imposed.

#### **Restricted Matter Category**

Category 1: must be reported to an inspector

Category 2: must be reported to an authorised officer

Category 3: not to be distributed or disposed

Category 4: not to be moved Category 5: not to be kept Category 6: not to be fed Category 7: must be killed

#### Notifiable incident

Notifiable incident means a biosecurity event which must be reported to an inspector (s47(7))

#### Inspector

A person appointed by the Director General (or delegated public servant) to exercise the full range of powers available under the Act including those required to respond to biosecurity emergencies. An authorised person of a Local Government may receive temporary appointment of an inspector (authorised officer) where working in partnership to exercise emergency powers under a biosecurity emergency order.

#### **Authorised Officer**

A person who is authorised by the chief executive officer of a Local Government (authorised person) to exercise general powers in relation to invasive biosecurity matter for the particular Local Government Area of authorisation.

An Authorised officers general powers include those listed under chapter 10 of the Act, with the exception of emergency powers of an inspector (Chapter 10, part 3) and (s291) the power to stop or move travelling animals.

An authorised officer has powers to enter a property, investigate, monitor and enforce compliance (seize, dispose, issue fines, recover costs and commence prosecutions and injunctions) with the Act, under a Biosecurity instrument.

McKinlay Shire Council authorised officer – Colin Malone (07) 47 467 166.

# PART A: CONSULTATION AND PLANNING FRAMEWORK

#### **SECTION 1: CONSULTATION AND PLANNING**

#### 1.0 INTRODUCTION

The *Biosecurity Act 2014* sets out a legal framework for the management of invasive plants and animals across the state of Queensland. The Act contains key functions, tools and powers to shape roles and shared responsibility among stakeholders as described in Appendix 1.

Under the Biosecurity Act 2014,

- (s23) General Biosecurity Obligation: All persons who deal with Invasive Biosecurity Matter or a carrier, or
  carries out an activity that poses or is likely to pose a biosecurity risk, of causing a biosecurity event, to a
  biosecurity consideration has a General Biosecurity Obligation (GBO). Obligated persons must take all
  reasonable and practical measures to prevent or minimise the biosecurity risk and adverse effects to that
  biosecurity consideration.
- (s48), Local Government is responsible for ensuring invasive biosecurity matter is managed within its Local Government Area, in compliance with the Act.
- Invasive Biosecurity Matter includes those listed in Schedule 1 Prohibited Matter (parts 3 & 4) and Schedule 2 Restricted Matter (part 2), categories 1-7.
- (s53) Local Government must have a biosecurity plan in place for the management of Invasive Biosecurity Matter within its Local Government Area.
- (s54), A written or electronic copy of the Local Government biosecurity plan must be made available for inspection, free of charge, for members of the public, at the Local Government's public office.

#### **Purpose**

The McKinlay Shire Council acknowledge key functions, tools and powers (roles and responsibilities) listed under the *Biosecurity Act 2014* and as such, have sought to establish the McKinlay Shire Biosecurity Plan for its Local Government Area, in compliance with the Act.

The purpose of the plan is to establish a systematic planning framework, which effectively facilitates communication, planning and commitment to an agreed level of "reasonable and practical" management (achievable and feasible) among all obligated stakeholders from across the Local Government Area, in compliance with the Act.

#### Vision

To establish and maintain an effective, community driven approach to preventing or minimising the risk of entry, establishment, spread and adverse effects of Invasive Biosecurity Matter across the McKinlay Shire Local Government Area, in accordance with Act and linking Commonwealth and State best practice planning frameworks.

#### 1.1 LEGISLATION, STRATEGIES, POLICIES, PLANS AND GUIDELINES

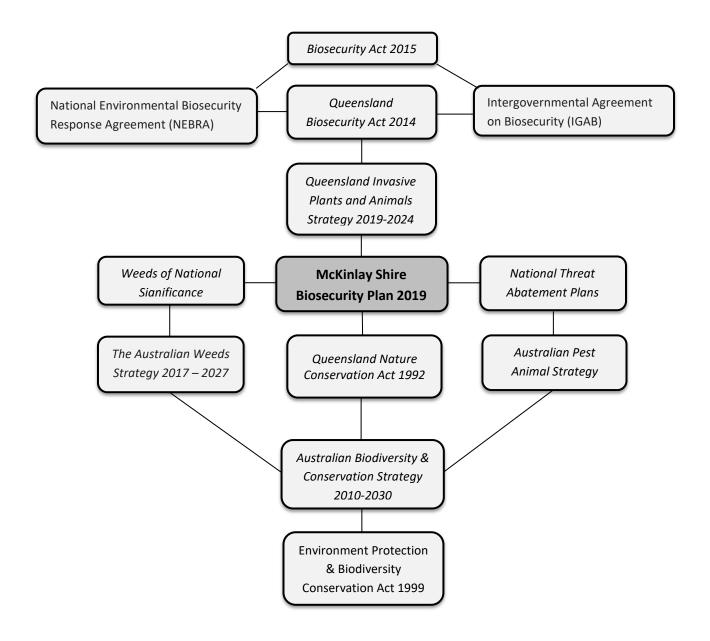
There are various National, State, Regional and Local pest planning frameworks (legislation, strategies, policies, plans and guidelines) which contribute to the management of pests either directly or indirectly as described further in Appendix 2.

Although, the *Biosecurity Act 2014* sets out the primary legal framework for the management of invasive plants and animals across the state of Queensland and was developed to ensure it "dove-tailed" with provisions contained in other legislation.

Commonwealth and State frameworks illustrated in Figure 1 define the overarching frameworks, which establish a systematic approach to planning and management of Invasive Biosecurity Matter.

These overarching frameworks are incorporated throughout the plan for the strategic alignment with, and between State obligations and Commonwealth priorities.

Figure 1: Overarching Commonwealth and State Pest Planning Frameworks.



#### 1.2 INTEGRATED PLANNING FRAMEWORK

The McKinlay Shire Biosecurity Plan 2019 contains an integrated planning framework (illustrated in Figure 2) which aims to effectively facilitate stakeholder communication, planning and commitment to reasonable and practical management of invasive biosecurity matter, in compliance with the Act.

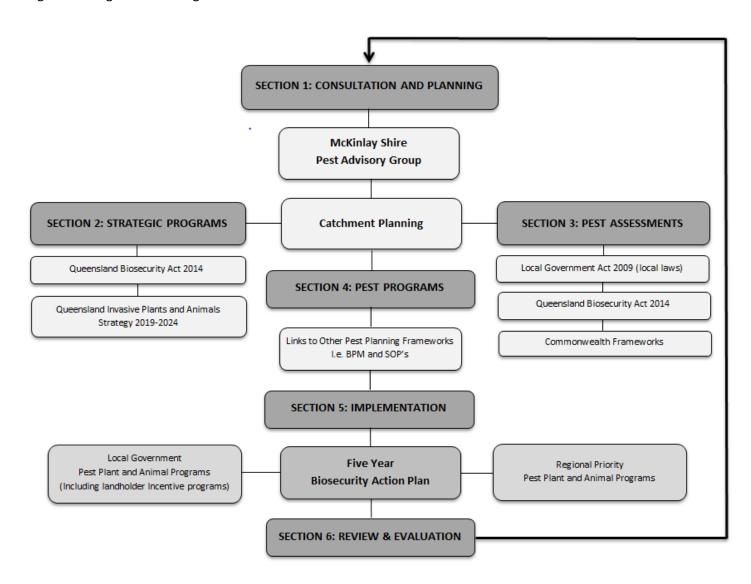
The integrated framework incorporates catchment based planning to segment and more effectively facilitate communication, planning and management among all stakeholder sectors across the Local Government Area.

Catchment based segmentation also facilitates strategic links with, and between the critical components of overarching, State obligations ("reasonable and practical") and Commonwealth priorities ("Significant") to ensure a systematic approach, consistent with obligations under the Act and overarching planning frameworks.

The integrated framework concludes with a linking Five Year Biosecurity Action Plan inclusive of Local Government programs and simplified multi species landholder incentive programs to support implementation of agreed "reasonable and practical" levels of management among obligated stakeholders across the Local Government Area, in compliance with the Act and overarching planning frameworks.

The plans framework is further described under relevant sections throughout the plan.

Figure 2: Integrated Planning Framework



#### 1.3 CATCHMENT PLANNING

The McKinlay Shire Local Government Area covers a total area of 40,880km2 and consists of six (6) sub catchment areas including the Cloncurry, Diamantina, Eyre, Flinders, Norman and Saxby Rivers.

The McKinlay Shire Biosecurity Plan 2019 incorporates catchment based planning into the plan's integrated framework (illustrated in Figure 2) as to geographically segment and facilitate communication, planning and commitment to management outcomes among all stakeholder sectors across the Local Government Area.

As such, the Shire has been segmented into six (6) sub catchment management areas according to land parcels and with consideration to similarities in land types, land use, pest distribution and existing pest vectors.

The six (6) sub catchment areas include the Urban Districts, Norman, Flinders/Saxby, Lower Cloncurry, Upper Cloncurry and Eyre/Diamantina, as illustrated in Figure 3.

Urban district management areas have been defined to specifically prevent or minimise risk and impacts to community based biosecurity considerations (culture, recreation, human health and social amenity) whilst also enabling more effective use of local declarations and local laws. Four urban districts have been identified as per McKinlay Shire Councils Planning Scheme (Julia Creek, McKinlay, Kynuna and Nelia).

#### 1.31 Catchment Based Communication, Planning and Management:

Catchment based segmentation enables the establishment of non-incorporated catchment based groups and willing stakeholder representatives to form the McKinlay Shire Pest Advisory Group. The plans integrated planning framework (Figure 2) relies heavily on the (catchment based) geographical representation of the Pest Advisory Group throughout the entire planning process.

Catchment based segmentation also facilitates strategic links with, and between the critical components of overarching invasive pest planning frameworks such as, State obligations ("reasonable and practical") and Commonwealth priorities ("Significant") to ensure a systematic approach, consistent with obligations under the Act and overarching planning frameworks.

Catchment based segmentation and stakeholder representation is envisaged to significantly enhance; geographical communication, planning, collaboration and commitment to (ownership) adopting; implementing and monitoring of catchment based planning outcomes among the wider community, across the large scale Local Government Area.

Maintaining a catchment based stakeholder collective (the pest advisory group) and non-incorporated catchment based management groups is critical to sustain community driven communication, planning and management among all stakeholder sectors across the Local Government Area.

Implementation (ownership) of catchment based planning outcomes will be supported through Local Government incentive programs, thus facilitating a shared, risk based approach (foundational principles) to compliance under the Act.

Landholder adoption and commitment to the Local Government incentive program, particularly among catchment based neighbours is envisaged to automatically create (non-incorporated) catchment based landholder groups who are actively implementing best practice to address biosecurity obligations. Therefore, greatly increase the potential for attracting further incentive funding (Local, State or Commonwealth) by means of presenting a collaborative low risk, high return and protected catchment based biosecurity investment.

#### 1.4 STAKEHOLDERS AN RESPONSIBILITIES

The *Biosecurity Act 2014* is the primary legislative framework for which outlines key functions, tools and powers that shape the roles and responsibilities among all obligated stakeholders, for the effective management of invasive plants and animals across the state of Queensland as described in Appendix 1.

All stakeholders (government agencies, industry groups, community groups and private landholders) with a General Biosecurity Obligation or responsibility for Invasive Biosecurity Matter (under the Act) within the McKinlay Shire Local Government Area are invited to contribute to the plan's development through the Pest Advisory Group and/or public submission (via review) of the McKinlay Shire Biosecurity Plan 2019.

Stakeholders and responsibilities for Invasive Biosecurity Matter are listed within Appendix 3: Table 32 and should reflect agreed stakeholder roles and responsibilities listed in Section 2: Strategic Programs.

#### 1.5 MCKINLAY SHIRE PEST ADVISORY GROUP

The McKinlay Shire Pest Advisory Group (see below Table 1) forms a local communication framework to facilitate communication, planning and management among all sectors of government, industry, community and private landholders with a General Biosecurity Obligation or a keen interest in Invasive Biosecurity Matter across the McKinlay Shire Local Government Area.

The Pest Advisory Group includes a diverse collective of key stakeholders including catchment based (geographical) stakeholder representation to significantly enhance geographical communication, planning, collaboration and commitment to (ownership) developing, adopting, implementing and monitoring of catchment based planning outcomes among all stakeholders within the wider community, across the large scale Local Government Area.

The Pest Advisory Group will not only provide critical support with the planning and development of the Biosecurity Plan, it will also play a key role with informing council on various biosecurity management matters more generally as issues are identified into the future.

Table 1: Pest Advisory Group Representatives

Stakeholder Name	Stakeholder Sector	Position Title
Colin Malone	McKinlay Shire Council	Council Ranger
Peter Verhoeven	McKinlay Shire Council	Local Laws
David McKinlay	McKinlay Shire Council	Manager Environment
Scott Middleton	McKinlay Shire Council	Biosecurity Consultatnt
Neil Walker	McKinlay Shire Council and Landholder (Flinders / Saxby Catchment)	Councilor / Land Manager
Ray Campbell	Landholder (Upper Cloncurry Catchment)	Owner / Manager
Ray Flemming	Landholder (Upper Cloncurry Catchment)	Owner / Manager
John Davison	Landholder (Upper Cloncurry Catchment)	Owner / Manager
Scott Harrington	Landholder (Lower Cloncurry catchment)	Owner / Manager
Georgie Westlun	Resident (Nelia)	Owner
Stephen Malone	Resident (Julia Creek)	Owner
Charles Curry	Southern Gulf Catchments	Project Officer
TBC		

#### 1.6 INVASIVE PLANTS AND ANIMALS COVERED IN THE PLAN

To ensure consistency with the *Biosecurity Act 2014 (S48)*, the McKinlay Shire Biosecurity plan includes all invasive plants and animals;

- Listed within Schedule 1 Prohibited Matter (parts 3 and 4) and Schedule 2 Restricted Matter (part 2) which are present or pose a high risk of entry within the Local Government Area (See Appendix 4).
- Declared locally within the McKinlay Shire Local Government Area under the Local Government Act 2009, subordinate local laws No 3 (Community and Environment Management).
- Emerging as invasive pests which are present in the Local Government Area and pose a biosecurity risk, although are not yet declared under the *Biosecurity Act 2014 or* the *Local Government Act 2009*. These pests are identified within the plan to be considered for future local declaration under the *Local Government Act 2009*.

The plan does not include other Prohibited or Restricted Biosecurity Matter listed under the Act, nor does it include native species, domestic animals, nuisance house pests (e.g. mice, cockroaches and mosquitos), marine pests, crop and lawn weeds or pathogens to humans, livestock and plants.

All pests present (or pose risk of entry) in the Local Government Area are listed in Appendix 5: Catchment based Invasive Plants and Animals of the McKinlay Shire Local Government Area.

#### 1.7 AREA COVERED BY THE PLAN

To ensure consistency with the *Biosecurity Act 2014 (S48)*, the plan covers all lands within the McKinlay Shire Local Government Area regardless of tenure.

The Local Government Area in its entirety is segmented into six (6) sub catchment areas including Urban Districts, Norman, Flinders/Saxby, Lower Cloncurry, Upper Cloncurry and Eyre/Diamantina, as illustrated below in Figure 3.

McKinlay Shire Council Local Government Area Map Legend Property Boundary State Controlled Road Roads and Tracks - Major Watercourse **Catchment Management Area** Norman Flinders\_Saxby Lower Cloncurry Eyre\_Diamentina Upper Cloncurry Urban Districts Map Grid of Australia Zone 54 (GDA 94)

Figure 3: McKinlay Shire Local Government Area Covered In the Plan

# **PART B: PEST PROGRAMS**

#### **SECTION 2: STRATEGIC PROGRAMS**

Section 2: Strategic Programs, integrates the six (6) key themes as listed within the *Queensland Invasive Plants and Animals Strategy 2019-2024* (QIP&AS) and described below in Table 2.

As part of the plans integrated planning framework (Figure 2), the six (6) predetermined QIP&AS objectives establish a systematic approach to facilitating the Pest Advisory Group through the initial stages of the stakeholder planning process, with the aim of establishing stakeholder roles, responsibilities and general direction for how pests can and will be managed in accordance with the *Biosecurity Act 2014* and other linking pest planning frameworks.

Stakeholder ownership of agreed, reasonable and practical actions defined in Section 2 is critical to the commitment, adoption and implementation of the plan.

Agreed stakeholder roles and responsibilities listed throughout Section 2: Strategic Programs, should reflect Stakeholder Responsibilities listed in Appendix 3, Table 32.

Table 2: Queensland Invasive Plants and Animals Strategy 2019-2024 (QIP&AS)) Key Themes

Strategic planning and management	Develop risk-based strategic directions that maximise stakeholder responsibility in managing invasive plants and animal.
Prevention and preparedness	Prevent the establishment and spread of invasive plants and animals.
Effective management systems	Develop and implement integrated practices for managing and minimising the impacts of invasive plants and animals.
Monitoring and assessment	Standardise information on invasive plants and animals to form the basis for effective decision-making.
Commitment, roles and responsibilities	Gain commitment from all land managers, industries, communities and governments to a coordinated approach to managing invasive plants and animals.
Awareness and education	Increase the number of stakeholders who understand their role in, and best practice of, the management of invasive plants and animals.

#### STRATEGIC PROGRAM 1: STRATEGIC PLANNING AND MANAGEMENT

#### Table 3: Strategic Program 1: Strategic Planning and Management

#### **Strategic Program 1: Strategic Planning and Management**

Develop risk-based strategic directions that maximise stakeholder responsibility in managing invasive plants and animal...

- (s23) A person who deals with invasive biosecurity matter or a carrier or carries out an activity which is likely to pose a biosecurity risk, if the person knows or reasonably ought to know, has a General Biosecurity Obligation.

  Obligated persons must take all reasonable and practical measures to prevent or minimise that biosecurity risk (entry, establishment, spread) and any adverse effects from dealing with that invasive biosecurity matter. Obligated persons must also minimise the likelihood or limit the consequences of that biosecurity risk from causing a biosecurity event (significant adverse effect), to a biosecurity consideration.
- Matters relating to Prohibited Matter ((s36) reporting and (s37) dealing with) and Restricted Matter obligations (Categories 1-7).
- (\$48) Local Government must ensure invasive biosecurity matter is managed within its Local Government Area, in compliance with the Act.
- (s53) Local Government must have a biosecurity plan in place for the management of Invasive Biosecurity Matter within its Local Government Area.

<b>Management Obligation</b>	Reasonable and Practical Actions		
(s23) All persons who deal with Invasive Biosecurity Matter, a carrier or carries out an activity posing a biosecurity risk has a General Biosecurity Obligation and must "reasonably ought to know".	Establish "reasonable and practical" measures to ensure stakeholders are aware of pests, their risks, impacts and General Biosecurity Obligations for management (i.e. defined protocol, practices and actions for prevention, surveillance, reporting, monitoring, containment, best practice management and available services).	<ul> <li>See Strategic Program 6: Education and Awareness (Table 8).</li> <li>See Strategic Program 4: Monitoring and Assessment (Table 6).</li> </ul>	MSC / All Stakeholders MSC / All Stakeholders
(\$23) Prevent or minimise the likelihood of	Establish "reasonable and practical" prevention measures to minimise the likelihood of spread by carriers or by carrying out an activity.	• See Strategic Program 2: Prevention and Preparedness (Table 4).	MSC / All Stakeholders
spread (entry and establishment) by carriers or carrying out an activity (biosecurity event).	Establish "reasonable and practical" prevention, surveillance and reporting measures to minimise the likelihood of spread (entry and establishment) of potentially new or prohibited pests.	• See Strategic Program 2: Prevention and Preparedness (Table 4).	MSC / All Stakeholders
(s23) Prevent or minimise the likelihood of spread (biosecurity risk) by natural processes and adverse effects (biosecurity event) to a biosecurity consideration.	Establish "reasonable and practical" measures for preventing or minimising natural spread risk.	See Strategic Program 2: Prevention and Preparedness (Table 4).	MSC / All Stakeholders
(s23) Prevent or minimise adverse effects (any and significant) to a biosecurity consideration.	Establish "reasonable and practical" best practice control measures to prevent or minimise (any and significant) adverse effects.	• See Strategic Program 3: Effective Management Systems (Table 5).	MSC / All Stakeholders
(s48) Local Government must ensure IBM is managed within its LGA, in compliance with the Act. (GBO, restricted matter categories and prohibited matter responsibilities).	Establish "reasonable and practical" measures and available services to support compliance with obligations under the Act.	<ul> <li>See Strategic Program 4: Monitoring and Assessment (Table 6).</li> <li>See Strategic Program 5: Commitment, Roles and Responsibilities (Table 7).</li> </ul>	MSC / All Stakeholders MSC / All Stakeholders
(s53) A Local Government must have a Biosecurity Plan for IBM in its LGA.	Establish "reasonable and practical" measures to ensure availability of Councils Biosecurity Plan.	• See Strategic Program 5: Commitment, Roles and Responsibilities (Table 7).	MSC / All Stakeholders

#### STRATEGIC PROGRAM 2: PREVENTION AND PREPAREDNESS

#### Table 4: Strategic Program 2: Prevention and Preparedness

#### **Strategic Program 2: Prevention and Preparedness**

Prevent the establishment and spread of invasive plants and animals.

- (s23) A person who deals with invasive biosecurity matter or a carrier or carries out an activity which is likely to pose a biosecurity risk, if the person knows or reasonably ought to know, has a General Biosecurity Obligation.

  Obligated persons must take all reasonable and practical measures to prevent or minimise that biosecurity risk (entry, establishment, spread) and any adverse effects from dealing with that invasive biosecurity matter. Obligated persons must also minimise the likelihood or limit the consequences of that biosecurity risk from causing a biosecurity event (significant adverse effect), to a biosecurity consideration.
- Matters relating to Prohibited Matter ((s36) reporting and (s37) dealing with) and Restricted Matter obligations (Categories 1-7)
- (s48) Local Government must ensure invasive biosecurity matter is managed within its Local Government Area, in compliance with the Act.
- (s53) Local Government must have a biosecurity plan in place for the management of Invasive Biosecurity Matter within its Local Government Area.

Management Obligation		Reasonable and Practical Actions	Stakeholder
(s23) Prevent or minimise the likelihood of spread (entry and establishment) by carriers or carrying out an activity (biosecurity event)	Establish "reasonable and practical" prevention measures to minimise the likelihood of spread by carriers or by carrying out an activity.	<ul> <li>Consider high-risk pests, pathways, vectors, incursion areas associated with high-risk activities and likely spread triggers during surveillance and monitoring programs.         <ul> <li>High-risk pests or contaminants (i.e. P.acacia, Parthenium, GRT, Gamba, Sickle pod, Prohibited Matter etc.).</li> <li>High-risk pathways (i.e. state roads, local roads, property access roads).</li> <li>High-risk vectors or carriers (i.e. livestock, fodder, machinery, vehicles, tourists, hunters, or other carriers).</li> <li>High-risk incursion areas (i.e. roadsides, rest areas, tourist sites, stock yards, stock routes, stock feeding areas, stock water points, camp reserves etc.).</li> <li>High-risk activities (i.e. roadside slashing, road construction, earth works, tourism sites, pubic gardens, markets, nurseries, the transport of fodder, cattle or contaminated thing).</li> <li>High-risk periods (i.e. post drought, flood, fire or post high-risk activity).</li> </ul> </li> <li>Promote local and regional prevention associated with high-risk carriers and activities through education programs (i.e. roadside signage, social media, tourism apps, websites, newsletters, public notice boards etc.).</li> <li>Prevent the intentional transport, moving, dispersal or disposal of invasive pests and reproductive material.</li> <li>Establish clean down sites and implement clean down protocol and practices for staff, contractors and visitors (high-risk carriers).</li> <li>Implement prevention protocol into operational activities to manage spread risk (entry, establishment, spread and liability) associated with carriers and carrying out high-risk activities.</li></ul>	MSC / All Stakeholders  MSC / All Stakeholders  MSC / All Stakeholders  MSC / All Stakeholders  MSC / All Stakeholders

		• Establish and disseminate a pest alert list inclusive of reporting and containment protocol for potentially new or Prohibited invasive	MSC / All Stakeholders
		biosecurity matter incursions through education programs (i.e. social media, emails, fact sheets etc.).	NACC / All Challada II
1		Prevent the deliberate keeping, feeding, sale, dispersal and disposal of Restricted and Prohibited pests.	MSC / All Stakeholders
		<ul> <li>Implement prevention, surveillance and reporting protocol (for new, restricted or prohibited matter) into general operational activities (mustering, maintenance programs etc).</li> </ul>	MSC / All Landholders
1	Establish "reasonable and	Report and or contain suspected Prohibited Matter or potentially new invasive biosecurity matter incursions.	MSC / All Stakeholders
1		• Establish clean down sites and implement clean down protocol and practices for staff, contractors and visitors (high-risk carriers).	MSC / All Stakeholders
	practical" prevention, surveillance and reporting	• Implement and promote prevention, surveillance and reporting protocol into State and local road maintenance activities to manage	MSC / DTMR
	measures to minimise the	risk (entry, establishment, spread and liability) from new, Restricted or Prohibited Matter.	
	likelihood of spread (entry and	o RMPC - Implement surveillance and reporting measures during rest area servicing and other roadside works.	MSC / DTMR
	establishment) of potentially	o RMPC - Implement interpretation and reporting protocol at rest areas (include registered existing unregistered).	MSC / DTMR
	new or prohibited pests.	o RMPC - Implement pre slasher treatments into roadside herbicide spraying tenders or contracts to support surveillance of	MSC / DTMR
	new or promotted pests.	high-risk pathways and containment of new isolated incursions.	
!		o NDRRA - Implement prevention protocol for contractors including use of IBMD's, funding for rock pad clean down sites and	MSC / DTMR
		clean down protocol.	1466
		o Local Roads - Implement surveillance and reporting during maintenance works.	MSC / All Staliah aldara
		o Ensure contractors, supervisors and key staff commit to clean downs and inspections of "carriers" prior to entering the shire,	MSC / All Stakeholders
1		property or before shifting camps (from high risk areas) to new areas.	MSC / BQ / NRM
	ļ	Provide pest identification support to enhance the reliability and early detection of invasive biosecurity matter.	* **
1		Implement weed and pest animal control programs to contain natural spread from lands;	MSC / Landholders
		o Implement a weed free, property boundary buffer zone to contain and minimise natural spread (of all invasive pest plants	MSC / Landholders
		listed within the McKinlay Shire Biosecurity plan 2019) from outside of the property boundary: minimum of 40m from all	
		boundaries, including minimum 10m either side of the bed and banks of a watercourse, 250m upstream from a property	
(s23) Prevent or minimise the	Establish "reasonable and	boundary.	NACC / Levelle aldere
likelihood of spread by natural	practical" measures for	o Implement pest animal control programs (baiting / trapping / Shooting) targeting critical habitats (wild dogs and feral pigs) and	MSC / Landholders
processes (biosecurity event) and	preventing or minimising	critical focal points (wild dogs) of pest animals with consideration to (home range) property boundaries to minimise	
adverse effects to a biosecurity	natural spread risk.	connectivity and natural spread outside property boundaries.  o Implement catchment based property and site containment measures for all (Restricted, locally declared and non-declared)	MSC / Landholders
consideration.		o Implement catchment based property and site containment measures for <u>all</u> (Restricted, locally declared and non-declared) invasive pests in accordance with catchment based management objectives (Eradication and Containment A, B & C) as listed	iviac / Lanundiuers
		within the McKinlay Shire Biosecurity Plan 2019.	
		o Implement property and site containment measures for new (Restricted, locally declared and non-declared) invasive pest	MSC / Landholders
		incursions in accordance with catchment based management objectives (Prevention, Eradication and Containment A) as listed	moc/ Editationació
		within the McKinlay Shire Biosecurity Plan 2019, Section 4: Pest Programs.	
	Establish "reasonable and	• Ensure new Restricted or Prohibited Matter incursions are contained and methods are consistent with registered products,	All Stakeholders
(c22) Proyent or minimise adverse	Establish "reasonable and practical" best practice	approved methods and applications.	
(s23) Prevent or minimise adverse effects (any and significant) to a	control measures to prevent	• Ensure training is up to date for key staff and supervisors (pest identification, GBO, best practice management and clean down	MSC / All Stakeholders
biosecurity consideration.	or minimise (any and	practices).	•
biosecurity consideration.	significant) adverse effects.		
1	Significantly daverse effects.		

#### STRATEGIC PROGRAM 3: EFFECTIVE MANAGEMENT SYSTEMS

Table 5: Strategic Program 3: Effective Management Systems

#### **Strategic Program 3: Effective Management Systems**

Develop and implement integrated practices for managing and minimising the impacts of invasive plants and animals.

- (s23) A person who deals with invasive biosecurity matter or a carrier or carries out an activity which is likely to pose a biosecurity risk, if the person knows or reasonably ought to know, has a General Biosecurity Obligation.

  Obligated persons must take all reasonable and practical measures to prevent or minimise that biosecurity risk (entry, establishment, spread) and any adverse effects from dealing with that invasive biosecurity matter. Obligated persons must also minimise the likelihood or limit the consequences of that biosecurity risk from causing a biosecurity event (significant adverse effect), to a biosecurity consideration.
- Matters relating to Prohibited Matter ((s36) reporting and (s37) dealing with) and Restricted Matter obligations (Categories 1-7)
- (s48) Local Government must ensure invasive biosecurity matter is managed within its Local Government Area, in compliance with the Act.
- (s53) Local Government must have a biosecurity plan in place for the management of Invasive Biosecurity Matter within its Local Government Area.

<b>Management Obligation</b>	Reasonable and Practical Actions		
(s23) Prevent or minimise adverse effects (any and significant) to a biosecurity consideration.	Establish "reasonable and practical" best practice control measures to prevent or minimise (any and significant) adverse effects.	<ul> <li>Target Invasive biosecurity matter in accordance with the Restricted Matter categories (1-7) and Prohibited Matter obligations (s36 and s37) as listed the <i>Biosecurity Act 2014</i> (appendix 4).</li> <li>Declare all pests listed within the biosecurity plan (declared and non-declared) under local laws across urban and/or rural districts as defined by the PAG.</li> <li>Support urban district invasive pest plant and animal compliance through Local Laws.</li> <li>Ensure subordinate local laws and biosecurity synergies are implemented across urban and rural districts (i.e. Neem, Calotrope, keeping of dingoes etc) including health safety compliance where necessary (i.e. pigs in urban districts).</li> <li>Target all invasive pests listed within the Biosecurity plan in accordance with catchment based management objectives (Section 4).</li> <li>Target invasive pests listed as "Significant" within McKinlay Shire Biosecurity plan 2019 in accordance with catchment based management objectives (Section 4: Pest Programs).</li> <li>Promote and support the release of State Government biological controls (i.e. Parkinsonia, Rubber vine, Rabbits etc.).</li> <li>Implement catchment management objectives for all invasive pest plants in accordance with legislated requirements and best practice management (registered herbicides, approved methods and applications, timing, cost benefit, etc.).</li> <li>Support implementation of catchment objectives for all invasive pest <u>animals</u> in accordance with pest animal welfare legislation and best practice management (approved methods, registered products and applications, timing, cost benefit, etc.).</li> <li>Support implementation of catchment objectives and (approved and registered) best practice pest plant and animal control measures via incentive programs.</li> <li>Seek out and source external funding opportunities and corporate sponsorship to support catchment groups implementing incentive programs and / or targeting "Significant" pests.</li> <li>Encourage QP&amp;W5 to implement the ince</li></ul>	Stakeholder  MSC / All Stakeholders  MSC  MSC  MSC  MSC / All Stakeholders  MSC / All Stakeholders  MSC / All Stakeholders  MSC / All Landholders  MSC / All Landholders  MSC / All Landholders  MSC / All Landholders  MSC / MSC / NRM  MSC MSC / MSC
(s23) Prevent or minimise adverse effects (any and significant) to a biosecurity consideration.  practical" best practice control measures to prevent or minimise (any and significant) adverse	<ul> <li>incentive programs.</li> <li>Seek out and source external funding opportunities and corporate sponsorship to support catchment groups implementing incentive programs and / or targeting "Significant" pests.</li> <li>Encourage QP&amp;WS to implement the incentive program (good neighbour policy) for the management of dingoes moving outside of the park.</li> </ul>	MSC	
		The Pest Animal incentive program defines key actions (Table 53) and offers incentives to support implementation of best practice control measures and integrated management.  1080 Services:  Available to Shire landholders/landholdings (>5km from townships) as a Local Government incentive. Best practice delivery methodology is identified below to maximise outcomes from incentive investments.  • Feral Pigs – Target protein deficient periods (Sept-Dec). Utilise and contain available proteins such as grains or existing carcasses as permitted under the Act (S46(A)(6)(b)(2)). Conglomerate 500gm meat baits (and or dyed grains) within the contained pre feed area or pig only feeding device to exclude livestock and non-target species from accessing bait material. Target areas with consideration to connectivity (home range during protein deficient periods, distance from waters and ideal habitat) and environmental variables (night-time wind direction).	MSC / All Landholders

	• Wild Dogs – Target optimal periods such as mating (March-May) or pup dispersal (Sept-Dec). Consider connectivity to critical focal points
	(intersections, carcasses, yards, water points etc.) including roads at or adjacent to critical habitats (ridges, creeks, rivers, areas of high
	resources, etc.) with consideration to environmental factors (night-time wind direction, seasonal use of habitats). Use 125gm baits, prepared
	using gloves to minimise scent, place baits (preferably buried, or replicating a cache site) at active focal points. Use of dog urine or curiosity
ı	lures is recommended.

• Feral Cats – Target specific programs require optimum periods for efficiency (seeking of carrion in drought or post fire). Use 125gm baits, placed under bushes or in raised sand/soil filled devices (i.e. buckets or logs etc.) preferably with use of a visual stimulant (i.e. tied feathers).

#### **Best Practice Pest Animal Control Tools:**

#### Aerial 1080 Program:

An aeroplane will be made available to all Shire landholders (participating in the incentive program agreement) for the distribution of 1080 baits to support on ground bait delivery (listed above).

#### **Scalp Bounty Programs:**

• Wild Dogs - Available to all Shire landholders under the incentive program agreement (\$32).

#### Pest Animal Funding Support:

Available to Shire landholders/landholdings or catchment groups participating in incentive programs and targeting pest animals listed as "Significant" within the McKinlay Shire Biosecurity Plan 2019, as external funding opportunities become available to Local Government.

The Pest Plant incentive program defines key actions (Table 52) and offers incentives to support implementation of best practice control measures.

MSC / All Landholders

- Registered herbicides for approved application methods.
- Herbicide applicator to support application of registered herbicides.
- Council issue Invasive Biosecurity Matter Hygiene Declaration.

#### Pest Plant Funding Support:

Available to Shire landholders/landholdings or catchment groups participating in incentive programs and targeting pest plants listed as "Significant" within the McKinlay Shire Biosecurity Plan 2019, as external funding opportunities become available to Local Government.

#### STRATEGIC PROGRAM 4: MONITORING AND ASSESSMENT

#### Table 6: Strategic Program 4: Monitoring and Assessment

#### **Strategic Program 4: Monitoring and Assessment**

Standardise information on invasive plants and animals to form the basis for effective decision-making.

- (s23) A person who deals with invasive biosecurity matter or a carrier or carries out an activity which is likely to pose a biosecurity risk, if the person knows or reasonably ought to know, has a General Biosecurity Obligation.

  Obligated persons must take all reasonable and practical measures to prevent or minimise that biosecurity risk (entry, establishment, spread) and any adverse effects from dealing with that invasive biosecurity matter. Obligated persons must also minimise the likelihood or limit the consequences of that biosecurity risk from causing a biosecurity event (significant adverse effect), to a biosecurity consideration.
- Matters relating to Prohibited Matter ((s36) reporting and (s37) dealing with) and Restricted Matter obligations (Categories 1-7)
- (s48) Local Government must ensure invasive biosecurity matter is managed within its Local Government Area, in compliance with the Act.
- (s53) Local Government must have a biosecurity plan in place for the management of Invasive Biosecurity Matter within its Local Government Area.

Management Obligation		Reasonable and Practical Actions	Stakeholder	
(s23) All persons who deal with Invasive Biosecurity Matter, a carrier or carries out an activity posing a biosecurity risk has a General Biosecurity Obligation and must "reasonably ought to know".	Establish "reasonable and practical" measures to ensure stakeholders are aware of pests, their risks, impacts and General Biosecurity Obligations for management (i.e. monitoring and available services).	<ul> <li>Monitor education and awareness program (including staff training) to ensure consistency with reasonably ought to know obligations (i.e. pest identification and understanding of GBO).</li> <li>Implement pest data capture program to define pest presence and monitor pest distribution and density (i.e. pest mapping).</li> <li>Provide mapping and pest identification support to enhance data capture and monitoring outcomes among stakeholders.</li> <li>Establish data sharing arrangements to collect, collate and share among stakeholders (i.e. NRM and landholders).</li> <li>Support the Biosecurity Queensland Annual Pest Distribution Survey (APDS).</li> </ul>	MSC / All Stakeholders MSC / All Stakeholders MSC / BQ / NRM MSC / NRM MSC / NRM	
(s48) Local Government must ensure IBM is managed within its LGA, in compliance with the Act. (GBO, restricted matter categories and prohibited matter responsibilities).	Establish "reasonable and practical" measures and available services to support compliance with obligations under the Act.	<ul> <li>Collect pest plant and animal control data adequate for asset management review and evaluation.</li> <li>Collect relevant operational prevention, surveillance and reporting data.</li> <li>Conduct passive landholder survey and collate data to support review and/or evaluate LGA pests, programs, outcomes and stakeholder constraints.</li> <li>Collect stakeholder pest presence and distribution data through inspections and on farm biosecurity plan maps via incentive programs.</li> <li>Collect landholder incentive program data, collate and store records to monitor implementation of surveillance, prevention, containment and best practice management programs and outcomes among stakeholders to define compliance with the Act.</li> <li>Monitor data collection and data management systems particularly for control programs, to ensure it is in an adequate format for transparent review and evaluation of programs and asset management outcomes.</li> <li>Implement a surveillance program (under the Biosecurity Act or Local Laws) to support powers of entry and monitor compliance with the Act, confirm presence, absence or extent of invasive biosecurity matter, including monitoring the effects of measures taken in response to a biosecurity risk among stakeholder sectors, particularly those managing "significant" high risk pests, likely carriers, carrying out high risk activities, in contravene of local laws, Restricted Matter categories (1-7) or Prohibited Matter obligations (s36 and s37).</li> <li>Conduct an annual review to monitor and evaluate the effectiveness of Council programs (including incentive programs) and actions to support ongoing improvements and stakeholder compliance under the Act.</li> </ul>	MSC / All Landholders MSC / All Stakeholders MSC MSC MSC MSC / PAG MSC / All Landholders MSC / All Landholders MSC	

#### STRATEGIC PROGRAM 5: COMMITMENT, ROLES AND RESPONSIBILITIES

Table 7: Strategic Program 5: Commitment, Roles and Responsibilities

#### Strategic Program 5: Commitment, Roles and Responsibilities

Gain commitment from all land managers, industries, communities and governments to a coordinated approach to managing invasive plants and animals.

- (s23) A person who deals with invasive biosecurity matter or a carrier or carries out an activity which is likely to pose a biosecurity risk, if the person knows or reasonably ought to know, has a General Biosecurity Obligation.

  Obligated persons must take all reasonable and practical measures to prevent or minimise that biosecurity risk (entry, establishment, spread) and any adverse effects from dealing with that invasive biosecurity matter. Obligated persons must also minimise the likelihood or limit the consequences of that biosecurity risk from causing a biosecurity event (significant adverse effect), to a biosecurity consideration.
- Matters relating to Prohibited Matter ((s36) reporting and (s37) dealing with) and Restricted Matter obligations (Categories 1-7)
- (\$48) Local Government must ensure invasive biosecurity matter is managed within its Local Government Area, in compliance with the Act.
- (s53) Local Government must have a biosecurity plan in place for the management of Invasive Biosecurity Matter within its Local Government Area.

Management Obligation		Reasonable and Practical Actions							
		All obligated stakeholders must implement "reasonable and practical actions" listed within Section 2: Strategic programs and landholder incentive programs appendix 8 (or other agreed actions), to address obligations under the Act.	MSC / All Stakeholders						
		All obligated stakeholders must adopt the biosecurity plans education and awareness program (Strategic program 2: Table 6 or similar) to ensure consistency with reasonably ought to know obligations.	MSC / All Stakeholders						
		All obligated stakeholders must target all invasive pests listed within the Biosecurity plan in accordance with catchment based management objectives (Section 4).	MSC / All Stakeholders						
		• All obligated stakeholders must target invasive pests listed as "Significant" within the McKinlay Shire Biosecurity plan 2019 in accordance with catchment based management objectives (Section 4: Pest Programs).	MSC / All Stakeholders						
		Council to develop and implement a 5 year action plan to facilitate Local Government commitment to pest programs (operational and control programs).	MSC						
		<ul> <li>Council to support stakeholder implementation of "reasonable and practical" actions through landholder incentive programs to facilitate stakeholder compliance across the LGA.</li> </ul>	MSC						
		<ul> <li>All landholders must participate in local incentive programs (or commit to similar actions) and catchment group planning with neighbours to align obligated commitments and attract funding for the catchment area.</li> </ul>	MSC / All Landholders						
(s48) Local Government must	Establish "reasonable and	Seek out and source external funding opportunities and corporate sponsorship for landholder catchment groups who participate in local incentive programs (or commit to similar actions) and catchment group planning with neighbours to align obligated catchment management	MSC / Landholders / NRM						
ensure IBM is managed within its LGA, in compliance with the Act. (GBO, restricted matter	practical" measures and available services to support compliance with	<ul> <li>commitments and / or targeting "significant" pests in the catchment area.</li> <li>Monitor adoption of landholder incentive programs to evaluate compliance across the LGA.</li> <li>Monitor both council and stakeholder data (stakeholder surveys, pest maps, control program data and operational inspection data) to review</li> </ul>	MSC / PAG MSC / PAG						
categories and prohibited matter responsibilities).	obligations under the Act.	<ul> <li>and evaluate commitment to education, surveillance, prevention, containment and best practice in compliance with the Act.</li> <li>Council to authorise a Local Government "Authorised Officer" for the LGA under the <i>Biosecurity Act 2014</i> and/or under Local Laws to facilitate</li> </ul>	MSC						
		<ul> <li>compliance where required.</li> <li>Implement a surveillance program (under the Biosecurity Act or Local Laws) to support powers of entry and monitor compliance among stakeholder sectors where necessary. (i.e. particularly those managing "Significant" high risk pests, likely carriers, carrying out high risk activities, in contravene of local laws, Restricted Matter categories (1-7) or Prohibited Matter obligations (s36 and s37)).</li> <li>o Inspect local nurseries, markets and public gardens for sale of Restricted biosecurity matter.</li> </ul>	MSC						
		<ul> <li>Inspect transport companies and small businesses (stock feed, construction materials, earthworks etc.).</li> <li>Inspect properties without an agreement in place, where pests listed as a "Significant" risk are present (where necessary).</li> </ul>							
		<ul> <li>Inspect residential properties under subordinate local laws and biosecurity synergies for dingoes, feral pigs or significant weeds in urban districts.</li> </ul>							
		<ul> <li>Inspect Council staff and contractors operational activities to monitor adoption of prevention, surveillance, reporting and containment measures within high-risk areas or undertaking high-risk activities (i.e. conduct contractor inspections, clean downs and containment of new incursions at work sites or camps).</li> </ul>							
		<ul> <li>Ensure relevant education and training is available and maintained among staff and stakeholders through regional training programs, forums, workshops and extension field days (pest identification, GBO, herbicides, pesticides, clean down practices etc.).</li> </ul>	MSC / All Stakeholders						
		<ul> <li>Liaise with government and industry representatives to support projects and research, receive pest updates and disseminate local information.</li> </ul>	MSC / NRM						

		<ul> <li>PAG is to conduct an annual review and evaluation of catchment based commitment to roles and responsibilities within incentive agreements.</li> <li>PAG to conduct an annual review to evaluate the effectiveness of Council programs and actions to support ongoing improvements and stakeholder compliance under the Act.</li> </ul>	MSC / PAG MSC / PAG
(s53) A Local Government must have a Biosecurity Plan for IBM in its LGA.	Establish "reasonable and practical" measures to ensure availability of Councils Biosecurity Plan.	<ul> <li>Submit the McKinlay Biosecurity Plan 2019 final draft for review, endorsement and adoption by Council.</li> <li>McKinlay Shire Biosecurity plan will be available for inspection, free of charge to members of the public in electronic (councils website) or written form at council's public office.</li> </ul>	MSC MSC

#### STRATEGIC PROGRAM 6: AWARENESS AND EDUCATION

#### Table 8: Strategic Program 6: Awareness and Education

#### **Strategic Program 6: Awareness and Education**

Increase the number of stakeholders who understand their role in, and best practice of, the management of invasive plants and animals.

- (s23) A person who deals with invasive biosecurity matter or a carrier or carries out an activity which is likely to pose a biosecurity risk, if the person knows or reasonably ought to know, has a General Biosecurity Obligation.

  Obligated persons must take all reasonable and practical measures to prevent or minimise that biosecurity risk (entry, establishment, spread) and any adverse effects from dealing with that invasive biosecurity matter. Obligated persons must also minimise the likelihood or limit the consequences of that biosecurity risk from causing a biosecurity event (significant adverse effect), to a biosecurity consideration.
- Matters relating to Prohibited Matter ((s36) reporting and (s37) dealing with) and Restricted Matter obligations (Categories 1-7)
- (s48) Local Government must ensure invasive biosecurity matter is managed within its Local Government Area, in compliance with the Act.
- (s53) Local Government must have a biosecurity plan in place for the management of Invasive Biosecurity Matter within its Local Government Area.

Establish "reasonable and practical" measures to a ware of pests, their risk, impacts and General Biosecurity Act (GBO) fact sheet.  Bestablish "reasonable and practical" measures as aware of pests, their risk, impacts and General Biosecurity Act (GBO) fact sheet.  Create awareness of "reasonable and practical" measures to minimise the likelihood of spread by carrying out an activity.  Fromote seven as decinors to facilitate compliance with general biosecurity obligations.  Disseminate educations and atterials such as;  Biosecurity Act (GBO) fact sheet.  Restricted and Prothibled matter obligations.  Dest fact sheets, posters, field guides, best practice research, including SOP's and COP's linking to animal welfare legislation and best practice divisive protection and construction and tests, posters, field guides, best practice research, including SOP's and COP's linking to animal welfare legislation and best practice divisive protection and construction of pest and store proteins, surveillance, reporting, monitoring, containment, best practice protocol and practices including available services, incentive programs and best practice delivery methodology.  To promote prevention, surveillance, reporting, monitoring, containment, best practice protocol and practical practice practice protocol and practical practice practice practice protocol and practical practice practice protocol and practical practice practice practice practice protocol and practical practice pra	<b>Management Obligation</b>		Reasonable and Practical Actions	Stakeholder
Stablish "reasonable and practical" measures to ensure stakeholders are aware of pests, their risks, impacts and General Biosecurity (bilgations for management (i.e. defined protocol, practical and protocol, practical and protocol, practical and actions for prevention, surveillance, reporting, monitoring, containment, best practice or management and actions for prevention, surveillance, reporting, monitoring, containment, best practice incentive programs and best practice control measures etc.    Obsseminate educational materials such as;   O est fact sheets, posters, field guides, best practice research, including SOP's and COP's linking to animal welfare legislation and best practice control measures to one actions for prevention, surveillance, reporting, monitoring, containment, best practice management and available services).    Obsseminate educational materials via;   O est fact sheets, posters, field guides, best practice research, including SOP's and COP's linking to animal welfare legislation and best practice control measures to.   O establish practice control measures to.   O insemble delivery methodology.   O insemble and practical practice control measures to.   O insemble and practical practice control measures to.   O insemble and practical prevention measures to research and past practice and maintain a catchment based, pest advisory group for the LGA stakeholders.   O insemble sheep support services.   O insemble sheep support services services.   O insemble sheep support services services.   O insemble sheep support services services.   O insemble sheep support services.   O insemble sheep s				MSC / All Stakeholders
ensure stakeholders are aware of pests, their risks, inpacts and General Biosecurity Obligations for management (le. defined protocol, practices and actions for prevention, surveillance, reporting, monitoring, containment, best practice educational materials via;  (523) All persons who deal with Invasive Biosecurity Matter, a carrier or carries out an activity, on some surveillance, reporting, monitoring, containment, best practice educational materials via;  (523) All persons who deal with Invasive Biosecurity Matter, a carrier or carries out an activity posing a biosecurity risk has a General Biosecurity risk has a General Biosecurity ought to know".  (523) All persons who deal with Invasive Biosecurity of Matter, a carrier or carries out an activity posing a biosecurity risk has a General Biosecurity of the provide of the provided and collection, mapping and monitoring among all stakeholders.  Permonte pest deductation, training, licensing and a carcellitation available through regional training programs, forums, workshops and extension field days (pest identification, GBO, herbicides, pesticides, clean down practices etc.)  Promote exameness of "reasonable and practical" prevention measures to minimise the likelihood of spread by carriers or by carrying out an activity.  Occate and management and available through regional training programs, forums, workshops and extension field days (pest identification, GBO, herbicides, pesticides, clean down practices etc.)  Promote exameness of "reasonable and practical" prevention measures to minimise the likelihood of spread by carriers or by carrying out an activity.  Permote support for local projects and disseminate research and pest updates.  Promote pest identification and mapping support services.  Promote exameness of prevention, surveillance, pertition, surveillance, pertition, surveillance, pertition, surveillance, reporting, monitoring considerations for high risk carriers through education programs (high-risk pathways (i.e. radaides, pest pertition, surveil			<ul> <li>Disseminate educational materials such as;</li> <li>Biosecurity Act (GBO) fact sheet.</li> </ul>	MSC / All Stakeholders
management (i.e. defined protocol, practices and actions for prevention, surveillance, reporting, monitoring, containment, best practice protocol and practices including available services, incentive programs and best practice delivery methodology.  (s23) All persons who deal with Invasive Biosecurity Matter, a carrier or carries out an activity posing a biosecurity risk has a General Biosecurity Obligation and must "reasonably ought to know".  (create awareness of "reasonable and practical" prevention measures to minimise the likelihood of spread by carriers or by carrying out an activity.  (b) Promote with Invasive Biosecurity Matter bygiene Declarations.  (create awareness of "reasonable and practical" prevention measures of operational prevention measures of operational protocol, practices and actions for prevention, surveillance, reporting, monitoring, containment, best practice protocol and practices including available services, incentive programs and best practice dievery methodology.  (b) Disportance properting, monitoring, containment, best practice protocol and practices objects designage, tourism apps, websites, newsletters, toolbox talks, during landholder objects properties and services provided protocol, practices provided protocol, practices property signage, social media platforms or by other means as necessary.  (create awareness of "Promote data collection, mapping and monitoring among all stakeholders.  (create awareness of "Promote televant education, training, licensing and accreditation available through regional training programs, forums, workshops and extension field days (pest identification available through regional training programs, forums, workshops and extension field days (pest identification available through regional training programs, forums, workshops and extension field days (pest identification available through regional training programs, forums, workshops and extension field days (pest identification available through regional training programs, forums, workshops and ext		ensure stakeholders are aware of pests, their risks, impacts and General	<ul> <li>Locally declared invasive biosecurity matter.</li> <li>Catchment based pest list.</li> <li>Pest fact sheets, posters, field guides, best practice research, including SOP's and COP's linking to animal welfare legislation and best</li> </ul>	
surveillance, reporting, monitoring, containment, best practice management and available services).    Simple		management (i.e. defined protocol, practices and	<ul> <li>Promote prevention, surveillance, reporting, monitoring, containment, best practice protocol and practices including available services, incentive programs and best practice delivery methodology.</li> </ul>	MSC / All Stakeholders
risk has a General Biosecurity Obligation and must "reasonably ought to know".  Promote awareness of prevention, surveillance and monitoring considerations for high risk carriers through education programs (high-risk pests or contaminants (i.e. P.acacia, Parthenium, GRT, Gamba, Sickle pod, Prohibited Matter etc.).  High-risk pathways (i.e. state roads, local roads, property access roads). High-risk vectors or carriers (i.e. livestock, fodder, machinery, vehicles, tourists, hunters, or other carriers). High-risk vectors or carriers (i.e. roadsides, rest areas, tourist sites, stock yards, stock routes, stock feeding areas, stock water points, camp reserves etc.). High-risk activities (i.e. roadside slashing, road construction, earth works, tourism, the transport of fodder, cattle or contaminated thing). High-risk periods (i.e. post drought, flood, fire or post high-risk activity).  Promote awareness of prevention, surveillance and monitoring considerations for high risk carriers through education programs (high-risk periods (high-risk pests).  High-risk vectors or carriers (i.e. livestock, fodder, machinery, vehicles, tourists, hunters, or other carriers).  High-risk incursion areas (i.e. roadsides, rest areas, tourist sites, stock yards, stock routes, stock feeding areas, stock water points, camp reserves etc.).  High-risk activities (i.e. roadside slashing, road construction, earth works, tourism, the transport of fodder, cattle or contaminated thing).  High-risk periods (i.e. post drought, flood, fire or post high-risk activity).  Promote awareness of operational prevention measures through education programs to prevent or minimise spread by high-risk carriers and activities.  Invasive Biosecurity Matter Hygiene Declarations.	with Invasive Biosecurity Matter, a carrier or carries out an activity posing a biosecurity	surveillance, reporting, monitoring, containment, best practice management and	<ul> <li>Target library, info centre, public notice boards, roadside signage, tourism apps, websites, newsletters, toolbox talks, during landholder 1080 programs, email lists, offices, rec rooms, property signage, social media platforms or by other means as necessary.</li> <li>Create and maintain a catchment based, pest advisory group for the LGA stakeholders.</li> <li>Promote data collection, mapping and monitoring among all stakeholders.</li> <li>Promote pest identification and mapping support services.</li> <li>Promote support for local projects and disseminate research and pest updates.</li> </ul>	MSC MSC / BQ
a neglicinal and local actin actin actin actin	Obligation and must	"reasonable and practical" prevention measures to minimise the likelihood of spread by carriers or by	<ul> <li>extension field days (pest identification, GBO, herbicides, pesticides, clean down practices etc.).</li> <li>Promote awareness of prevention, surveillance and monitoring considerations for high risk carriers through education programs (high-risk pests, pathways, vectors, incursion areas associated with high-risk activities and likely spread triggers).         <ul> <li>High-risk pests or contaminants (i.e. P.acacia, Parthenium, GRT, Gamba, Sickle pod, Prohibited Matter etc.).</li> <li>High-risk pathways (i.e. state roads, local roads, property access roads).</li> <li>High-risk vectors or carriers (i.e. livestock, fodder, machinery, vehicles, tourists, hunters, or other carriers).</li> <li>High-risk incursion areas (i.e. roadsides, rest areas, tourist sites, stock yards, stock routes, stock feeding areas, stock water points, camp reserves etc.).</li> <li>High-risk activities (i.e. roadside slashing, road construction, earth works, tourism, the transport of fodder, cattle or contaminated thing).</li> <li>High-risk periods (i.e. post drought, flood, fire or post high-risk activity).</li> </ul> </li> <li>Promote awareness of operational prevention measures through education programs to prevent or minimise spread by high-risk carriers and activities.</li> <li>Invasive Biosecurity Matter Hygiene Declarations.</li> <li>Regional and local clean down sites.</li> <li>Implementation of clean down protocol, practices and inspections of high-risk carriers (i.e. Contractors machinery, vehicles, livestock, fodder,</li> </ul>	MSC / All Stakeholders  MSC / All Stakeholders  MSC / All Stakeholders  MSC / All Stakeholders  MSC / All Stakeholders

	<ul> <li>Removal of high-risk pests along high-risk access roads and holding paddocks.</li> <li>Stock holding periods for potentially contaminated stock.</li> <li>Best practice fodder containment (tarps) and feeding (designated area) measures.</li> <li>Restricted and prohibited matter spread prevention and reporting responsibilities.</li> <li>Synergies between local laws, biosecurity obligations and risks (ie pigs in town, keeping of dingoes, responsible cat ownership).</li> </ul>	MSC / All Landholders MSC / All Landholders MSC / All Stakeholders MSC / BQ MSC
Create awareness of "reasonable and practical" prevention, surveillance and reporting measures to minimise the likelihood of spread (entry and establishment) of potentially new or prohibited pests.	<ul> <li>Promote awareness of surveillance and reporting measures through education programs for new or prohibited pests.</li> <li>Promote pest alert list including reporting and containment protocol for potentially new or prohibited pests.</li> <li>Promote Council pest identification and available mapping support services.</li> <li>Promote pest mapping (data collection) and monitoring among all stakeholders including landholders as part of on farm biosecurity plans.</li> <li>Promote regional and local clean down sites for high-risk carriers from high-risk areas.</li> <li>Promote implementation of prevention and surveillance measures such as clean downs and inspections during operational activities (mustering, road maintenance etc.).</li> <li>Promote prevention, surveillance and reporting protocol such as clean downs and inspections within (RMPC, NDRRA etc.) State and local road maintenance activities (NWROC, roadside interpretation etc.).</li> </ul>	MSC / All Stakeholders MSC / All Stakeholders MSC / BQ / NRM MSC MSC / BQ / NRM MSC / All Landholders MSC / DTMR
Create awareness of "reasonable and practical" measures for preventing or minimising natural spread risk.	<ul> <li>Promote awareness of catchment based, site and property containment measures through education programs.</li> <li>Promote property Buffers and catchment management objectives (thresholds) for invasive pest plants.</li> <li>Promote control at critical focal points, critical habitats and along boundaries aligned with catchment management objectives (thresholds) for invasive pest animals.</li> <li>Promote pest plant and animal landholder incentive programs.</li> </ul>	MSC MSC / All Landholders MSC / All Landholders MSC
Create awareness of "reasonable and practical" best practice control measures to prevent or minimise (any and significant) adverse effects.	<ul> <li>Promote awareness of catchment based management objectives and best practice measures through education programs.</li> <li>Promote landholder (pest plant and pest animal) incentive programs and actions.</li> <li>Promote best practice pest plant management information (registered herbicides, approved methods, timing, data capture, cost per ha).</li> <li>Promote best practice Invasive pest animal welfare and human control information such as SOP's and COP's (approved methods, registered products, applications, timing, data capture, cost per animal).</li> <li>Pest list, fact sheets, research, risk assessments and best practice management guides.</li> <li>Promote awareness of available training and licencing through education programs.</li> <li>Workshops, field days, forums which showcase best practice management herbicides and pesticide applications</li> </ul>	MSC / All Stakeholders  MSC / BQ / NRM
Create awareness of "reasonable and practical" measures and available services to support compliance with obligations under the Act.	<ul> <li>Promote awareness of available programs, support services and success through education programs.</li> <li>Promote and maintain the Pest Advisory Group.</li> <li>Promote Councils 5 year Biosecurity (weed and pest animal) programs.</li> <li>Promote access to relevant education material, training, accreditation and licencing among staff and stakeholders available through regional training programs, forums, workshops and extension field days (pest identification, GBO, best practice use of herbicides, pesticides, clean down practices etc.).</li> <li>Promote and support the release of state government biological controls (i.e. Parkinsonia, Rubber vine, Rabbits etc.).</li> <li>Promote pest identification and mapping services to support early detection and monitoring.</li> <li>Promote Invasive Biosecurity Matter Hygiene Declaration.</li> <li>Promote pest alert list for surveillance and reporting.</li> <li>Promote clean down protocol and practices among stakeholders, staff and contractors.</li> <li>Promote catchment management objectives, restricted and prohibited matter obligations.</li> <li>Promote reasonable and practical stakeholder pest programs (Section 2) and landholder incentive programs (weeds and pest animals) to facilitate compliance with the Act. i.e. 1080 programs, scalp bounty, herbicides, applicators, purchase of bulk chemicals etc.</li> <li>Promote funding opportunities for catchment groups implementing incentive programs and / or targeting "significant" pests.</li> <li>Promote weed week similar to 1080 programs.</li> <li>Promote awards system linked to incentive programs for outstanding achievements in the LGA.</li> </ul>	MSC / PAG MSC MSC MSC / BQ / NRM MSC / BQ / NRM MSC MSC / All Stakeholders MSC / PAG MSC / PAG MSC / PAG
Establish "reasonable and practical" measures to ensure availability of Councils Biosecurity Plan	• Promote availability of Councils Biosecurity Plan electronically and in hard copy at Councils public office.	MSC

#### **SECTION 3: PEST ASSESSMENTS**

Under the *Biosecurity Act 2014*, all persons with a General Biosecurity Obligation (GBO) must take all reasonable and practical measures to prevent or minimise the biosecurity risk (entry, establishment, spread and any adverse effects). When dealing with invasive biosecurity matter risk an obligated stakeholder must minimise the likelihood or limit the consequences of that biosecurity risk from causing a biosecurity event (significant adverse effect) to a biosecurity consideration.

This means, all persons must first assess and define the "Biosecurity Risk" of Invasive Biosecurity Matter causing a "Biosecurity Event" to a "Biosecurity Consideration" to determine reasonable and practical (achievable and feasible) levels of management appropriate to the risk (any and significant adverse effect) in compliance with the Act.

A quantitative or tangible definition for "reasonable and practical" or "Significant" has not been provided under the Biosecurity Act 2014. It is therefore up to Local Government to determine the definition of what is "Significant" and what is a "Reasonable and Practical" level of management, for preventing or minimising (any and significant) risk and adverse effects in compliance with the General Biosecurity Obligation.

The McKinlay Shire Biosecurity plan 2019 integrates overarching frameworks to establish systematic definitions (see definitions page 8) and facilitate strategic links with and between "reasonable and practical" (State obligations) and "significant" (Commonwealth priorities) throughout Pest Assessments (Section 3).

Section 3: Pest Assessments sets out a (4) four step catchment based review framework to systematically determine a pests risk of entry, establishment spread and likely or current adverse effects to a biosecurity consideration. The pest assessment also includes "Reasonable and Practical" threshold management objectives for the effective management of invasive biosecurity matter risk and adverse effects across the Local Government Area, in compliance with the Act and linking overarching frameworks.

A guide has been developed to assist with the completion of the four-step process: Appendix 6: A Guide to Section 3: Pest Assessments

Section 3: Pest Assessments creates a four-step process to assist with the completion of catchment based:

- Step 1: Geographical Assessment
- Step 2: Risk Assessment
- Step 3: State and National Significance
- Step 4: Thresholds

### **INVASIVE PEST ANIMALS ASSESSMENT**

Table 9: Invasive Pest Animal Assessment

(See Appendix 6: A Guide to Pest Assessments)

Geographical Assessment						Risk As	sessmen	t		State and	Threshold		
	Catchment			and in	-	ry, establis Biosecurity				Biosecurity			
Invasive Biosecurity Matter		Distribution	Density	Biodiversity & Riparian Habitats	Aquatic Habitats	Agriculture & Industry	Health, Safety, Recreation & Social Amenity	Culture & Heritage	Current Spread and Impacts	Act 2014 and Local law Declaration Status	Restricted Matter Category	National Significance	Management Objective
European fox	Eyre and Diamantina	Localised	Occasional	Significant	Low	High	Medium	High	Low	Restricted	3,4,5,6	Significant	Containment A
(Vulpes vulpes)	All Other Catchments	Not present	Not present	High	Low	High	Low	High	Not present	Restricted	3,4,5,6	Significant	Prevention
	Urban Districts	Localised	Occasional	High	Low	Medium	Low	Low	Low	Restricted	3,4,5,6	High	Containment A
	Flinders and Saxby	Localised	Occasional	High	Low	Medium	Low	Medium	Medium	Restricted	3,4,5,6	High	Containment A
European Rabbit	Lower Cloncurry	Localised	Occasional	High	Low	Medium	Low	Medium	Medium	Restricted	3,4,5,6	High	Containment A
(Oryctolagus cuniculus)	Upper Cloncurry	Localised	Occasional	High	Low	Medium	Low	Medium	Medium	Restricted	3,4,5,6	High	Containment A
	Eyre and Diamantina	Localised	Occasional	High	Low	Medium	Low	Medium	Medium	Restricted	3,4,5,6	High	Containment A
	All Other Catchments	Not present	Not present	High	Low	Medium	Low	Medium	Not present	Restricted	3,4,5,6	High	Prevention
	Urban Districts	Widespread	Occasional	Medium	Low	Low	Low	Low	Low	Restricted	3,4,6	Medium	Containment C
	Norman	Widespread	Occasional	High	Low	Low	Low	Medium	Medium	Restricted	3,4,6	Medium	Containment C
Feral Cat	Flinders and Saxby	Widespread	Occasional	High	Low	Low	Low	Medium	Medium	Restricted	3,4,6	High	Containment C
(Felis catus), other than a domestic cat	Lower Cloncurry	Widespread	Occasional	Significant	Low	Low	Low	Medium	High	Restricted	3,4,6	Significant	Containment C
	Upper Cloncurry	Widespread	Occasional	Significant	Low	Low	Low	Medium	High	Restricted	3,4,6	Significant	Containment C
	Eyre and Diamantina	Widespread	Occasional	Significant	Low	Low	Low	Medium	High	Restricted	3,4,6	Significant	Containment C
Feral Chital Deer (Axis axis)	Norman	Localised	Occasional	High	Low	Medium	Low	Medium	Medium	Restricted	3,4,6	Low	Containment B
	Flinders and Saxby	Localised	Occasional	High	Low	Medium	Low	Medium	Medium	Restricted	3,4,6	Low	Containment B
	All Other Catchments	Not present	Not present	High	Low	Medium	Low	Medium	Not present	Restricted	3,4,6	Low	Prevention

# Table 9: Invasive Pest Animal Assessment continued (See Appendix 6: A Guide to Pest Assessments)

Geographical Assessment						Risk A	ssessment		State and	Threshold			
				an		entry, establi o a Biosecurit				Biosecurity			
Invasive Biosecurity Matter	Catchment	Distribution	Density	Biodiversity & Riparian Habitats	Aquatic Habitats	Agriculture & Industry	Health, Safety, Recreation & Social Amenity	Culture & Heritage	Current Spread and Impacts	Act 2014 and Local law Declaration Status	Restricted Matter Category	National Significance	Management Objective
	Urban Districts	Localised	Occasional	Low	Low	Low	High	Low	Low	Restricted	3,4,6	Medium	Containment A
	Norman	Widespread	Common	High	High	High	Medium	High	High	Restricted	3,4,6	Medium	Containment C
Feral Pig	Flinders and Saxby	Widespread	Common	High	High	High	Medium	High	High	Restricted	3,4,6	Medium	Containment C
(Sus scrofa)	Lower Cloncurry	Widespread	Common	High	High	High	Medium	High	High	Restricted	3,4,6	Medium	Containment C
	Upper Cloncurry	Widespread	Common	High	High	High	Medium	High	High	Restricted	3,4,6	Medium	Containment C
	Eyre and Diamantina	Widespread	Common	High	High	High	Medium	High	High	Restricted	3,4,6	Medium	Containment C
Singapore Ant	Urban Districts	Widespread	Common	High	Low	Low	Significant	Low	Medium	Not Declared	NA	Low	Containment C
(Monomorium destructor)	All Other Catchments	Not present	Not present	High	Low	Low	Significant	Low	Medium	Not Declared	NA	Low	Containment C
	Urban Districts	Localised	Occasional	Low	Low	High	Medium	Low	Low	Restricted	3,4,6	High	Containment A
	Norman	Widespread	Common	Medium	Low	Significant	Medium	High	High	Restricted	3,4,6	Significant	Containment C
Wild Dog (Canis lupus familiaris)	Flinders and Saxby	Widespread	Common	Medium	Low	Significant	Medium	High	High	Restricted	3,4,6	Significant	Containment C
other than a domestic dog	Lower Cloncurry	Widespread	Common	Medium	Low	Significant	Medium	High	High	Restricted	3,4,6	Significant	Containment C
	Upper Cloncurry	Widespread	Common	Medium	Low	Significant	Medium	High	High	Restricted	3,4,6	Significant	Containment C
	Eyre and Diamantina	Widespread	Common	Medium	Low	Significant	Medium	High	High	Restricted	3,4,6	Significant	Containment C
					Invasive P	est Animal Al	ert List						
NA	NA	NA	NA	NA	NA	NA	NA	NA	NA	NA	NA	NA	NA

## **INVASIVE PEST PLANTS ASSESSMENT**

Table 10: Invasive Pest Plant Assessment

(See Appendix 6: A Guide to Pest Assessments)

Geographical Assessment						Risk Ass	essment		State and National Significance			Threshold	
	Catchment			Likely risk of entry, establishment, spread and impact to a Biosecurity Consideration						Biosecurity			
Invasive Biosecurity Matter		Catchment	Distribution	Density	Biodiversity & Riparian Habitats	Aquatic Habitats	Agriculture & Industry	Health, Safety, Recreation & Social Amenity	Culture & Heritage	Current Spread and Impacts	Act 2014 and Local law Declaration Status	Restricted Matter Category	National Significance
Athel pine	Urban Districts	Localised	Occasional	Medium	Medium	Low	Low	Low	Low	Restricted	3	Medium	Containment B
(Tamarix aphylla)	All Other Catchments	Not Present	Not Present	High	High	Low	Low	Low	Low	Restricted	3	High	Prevention
Cacti spp	Eyre and Diamantina	Localised	Occasional	High	Low	High	High	Medium	Low	Restricted	2,3,4,5	Significant	Containment A
(Harrisia, Cylindropuntia Opuntia and all other species)	All Other Catchments	Not Present	Not Present	High	Low	High	Medium	Medium	Not present	Restricted	2,3,4,5	Significant	Prevention
	Urban Districts	Localised	Occasional	Low	Low	Medium	High	Low	Medium	Restricted	3	High	Containment A
	Flinders and Saxby	Localised	Occasional	Medium	Low	High	High	Medium	Medium	Restricted	3	High	Containment A
Mesquite	Lower Cloncurry	Localised	Occasional	Medium	Low	High	High	Medium	Medium	Restricted	3	High	Containment A
(Prosopis pallida & Prosopis spp hybrid)	Upper Cloncurry	Localised	Occasional	Medium	Low	High	High	Medium	Medium	Restricted	3	High	Containment A
,	Eyre and Diamantina	Widespread	Common	Medium	Low	High	High	Medium	High	Restricted	3	High	Containment B
	All Other Catchments	Not Present	Not Present	Medium	Low	High	High	Medium	Not Present	Restricted	3	High	Prevention
	Urban Districts	Localised	Occasional	Low	Low	Medium	Low	Low	Medium	Restricted	3	Medium	Containment A
	Norman	Widespread	Common	High	Medium	Medium	Low	Low	Low	Restricted	3	High	Containment B
Parkinsonia	Flinders and Saxby	Widespread	Common	High	Medium	Medium	Low	Low	Low	Restricted	3	High	Containment B
(Parkinsonia aculeata)	Lower Cloncurry	Widespread	Occasional	High	Medium	Medium	Low	Low	Low	Restricted	3	High	Containment B
	Upper Cloncurry	Widespread	Occasional	High	Medium	Medium	Low	Low	Low	Restricted	3	High	Containment B
	Eyre and Diamantina	Widespread	Occasional	High	Medium	Medium	Low	Low	Low	Restricted	3	High	Containment B
	Upper Cloncurry	Localised	Occasional	High	Medium	Significant	High	Medium	Low	Restricted	3	Significant	Containment A
Parthenium	Eyre and Diamantina	Localised	Occasional	High	Medium	Significant	High	Medium	Low	Restricted	3	Significant	Containment A
(Parthenium hysterophorus)	All Other Catchments	Not Present	Not Present	High	Medium	High	High	Medium	Not Present	Restricted	3	High	Prevention
Prickly acacia	Urban Districts	Widespread	Occasional	Medium	Low	Medium	Medium	Medium	Medium	Restricted	3	High	Containment B
	Norman	Isolated	Occasional	Significant	Low	High	High	Medium	Low	Restricted	3	Significant	Containment B
	Flinders and Saxby	Widespread	Abundant	Significant	Low	High	High	Medium	High	Restricted	3	High	Containment C
(Vachellia nilotica)	Lower Cloncurry	Widespread	Common	Significant	Low	Significant	High	Medium	Significant	Restricted	3	Significant	Containment B
	Upper Cloncurry	Widespread	Common	Significant	Low	Significant	High	Medium	Significant	Restricted	3	Significant	Containment B
	Eyre and Diamantina	Widespread	Common	Significant	Low	Significant	High	Medium	Significant	Restricted	3	Significant	Containment B

# Table 10: Invasive Pest Plant Assessments continued (See Appendix 6: A Guide to Pest Assessments)

Geo	graphical Assessmer	nt				Risk As	sessmen	t		State and	Threshold		
				and ir	-	ry, establis Biosecurity	Considera			Biosecurity			
Invasive Biosecurity Matter	Catchment	Distribution	Density	Biodiversity & Riparian Habitats	Aquatic Habitats	Agriculture & Industry	Health, Safety, Recreation & Social Amenity	Culture & Heritage	Current Spread and Impacts	Act 2014 and Local law Declaration Status	Restricted Matter Category	National Significance	Management Objective
	Norman	Localised	Common	High	Medium	Medium	Low	High	Low	Restricted	3	High	Containment A
Rubber vine (Cryptostegia grandiflora)	Flinders and Saxby	Localised	Common	High	Medium	Medium	Low	High	Low	Restricted	3	High	Containment B
(Cryptostegia grananiora)	Lower Cloncurry	Localised	Common	High	Medium	Medium	Low	High	Low	Restricted	3	Significant	Containment A
	All Other Catchments	Not Present	Not Present	High	Medium	Medium	Low	High	Not Present	Restricted	3	High	Prevention
				Not List	ed under t	he <i>Biosecui</i>	rity Act 201	14					
Calotrope	Flinders and Saxby	Widespread	Common	High	Low	High	Low	Low	Low	Not Declared	NA	Low	Containment B
Calotropis procera &	Lower Cloncurry	Localised	Occasional	High	Low	High	Low	Low	Low	Not Declared	NA	Low	Containment A
C. gigantea)	All Other Catchments	Not Present	Not Present	High	Low	High	Low	Low	Not Present	Not Declared	NA	Low	Prevention
Leucaena	Urban Districts	Localised	Occasional	Low	Low	Low	Medium	Low	Low	Not Declared	NA	Low	Containment A
(Leucaena leucocephala) Includes all other spp & cultivars	All Other Catchments	Not Present	Not Present	High	Low	Low	Medium	Low	Medium	Not Declared	NA	Low	Prevention
	Urban Districts	Localised	Occasional	Medium	Low	Low	Medium	Low	Medium	Not Declared	NA	Low	Containment A
Neem tree (Azadirachta indica)	Upper Cloncurry	Localised	Occasional	High	Low	Low	Medium	Low	High	Not Declared	NA	Low	Containment A
,,	All Other Catchments	Not Present	Not Present	High	Low	Medium	Medium	Low	Not Present	Not Declared	NA	Low	Prevention
				h	nvasive Pes	t Plant Ale	rt List						
Belly-ache bush (Jatropha gossypiifolia)	Not Present	Not Present	Not Present	Significant	High	Significant	High	High	Not Present	Restricted	2,3,4,5	Significant	Prevention
Giant rats tail grass (Sporobolus pyramidalis & S. natalensis)	Not Present	Not Present	Not Present	High	Low	High	Low	Medium	Not Present	Restricted	3	Low	Prevention
Salvinia (Salvinia molesta)	Not Present	Not Present	Not Present	Medium	High	High	Medium	Medium	Not Present	Restricted	3	Significant	Prevention

#### **SECTION 4: PEST PROGRAMS**

Section 4: Pest Programs combines reasonable and practical actions defined in Section 2: Strategic Programs, with catchment based management objectives (thresholds) defined in Section 3: Pest Assessments, to form multi species, catchment based Prevention, Eradication and Containment programs (A, B and C).

Pest Programs aim to clearly define agreed, "reasonable and practical" stakeholder actions to meet catchment based stakeholder obligations under the *Biosecurity Act* 2014. Pest programs also seeks to establish strategic links with all other overarching frameworks in which define pests and actions of Local, State and National "Significance".

Section 4: Pest Programs sets out the platform for all stakeholders to develop invasive biosecurity matter programs (operational and on ground) in compliance with the Act and linking frameworks. Although, Section 4: Pest Programs will specifically support Local Government in the development of simplified, multi species stakeholder incentive programs (Appendix 8) critical for enabling Local Government and landholders the capacity (feasible and achievable) to meet invasive plant and animal obligations in compliance with the Act.

# **INVASIVE PEST ANIMAL PROGRAMS**

#### **PREVENTION PROGRAM**

Table 11: Prevention

# **Management Objective**

**Prevention** - Take all reasonable and practical action to prevent the entry of new Invasive Biosecurity Matter into the Local Government Area or catchment management area.

Management Obligation	Reasonable and Practical Actions	Stakeholder							
	Implement "reasonable and practical" measures to ensure stakeholders are aware of pests, their risks, impacts and General Biosecurity Obligations for management (i.e. defined protocol, practices and actions for prevention, surveillance, reporting, monitoring, containment, best practice management and	All Stakeholders							
(s23) All persons who deal with	available services).	All Stakeholders							
Invasive Biosecurity Matter, a carrier or carries out an activity posing a	• Establish an education and awareness program targeting employees, contractors, visitors etc. to promote pest awareness, including protocol, practices and actions to facilitate compliance with general biosecurity obligations.								
biosecurity risk has a General	(See Strategic Program 6: Awareness and Education, Table 8. Example: disseminate educational materials such as Biosecurity Act (GBO) fact sheet, Restricted and								
Biosecurity Obligation and must	Prohibited Matter obligations, pest alert list, pest fact sheets, posters, SOP's and COP's for animal welfare etc, via websites, during 1080 programs, email, notice boards, social media or by other communication platforms as necessary).								
"reasonably ought to know".	<ul> <li>Implement pest data capture program to define pest presence and monitor pest distribution and density (i.e. pest mapping).</li> </ul>	All Landholders							
		All Stakeholders							
	• Support staff training (i.e. Pest identification, clean down practices etc.).								
	Implement "reasonable and practical" prevention measures to minimise the likelihood of spread by carriers or by carrying out an activity.	All Stakeholders							
	Prevent the deliberate keeping, feeding, sale, dispersal and disposal of restricted and prohibited pests.	All Stakeholders							
	<ul> <li>Implement prevention protocol into operational activities to manage spread risk (entry, establishment, spread and liability) associated with carriers and carrying out high-risk activities.</li> </ul>	All Stakeholders							
(s23) Prevent or minimise the	<ul> <li>○ Use Invasive Biosecurity Matter Hygiene Declarations for carriers entering or exiting the property or shire.</li> <li>○ Promote and utilise local and regional clean down sites.</li> </ul>								
likelihood of spread (entry and	<ul> <li>Conduct inspections of high-risk carriers (i.e. Contractors machinery, vehicles, livestock, fodder, visitors, hunters etc.).</li> </ul>								
establishment) by carriers or carrying	<ul> <li>Implement property and /or site access biosecurity signage.</li> </ul>								
out an activity (biosecurity event).									
	new or prohibited pests.	All Stakeholders							
	• Implement prevention, surveillance and reporting protocol for new, Restricted or Prohibited Matter into general operational activities (mustering, road maintenance	All Stakeholders							
	programs etc).								
	<ul> <li>Report and or contain suspected prohibited matter or potentially new invasive biosecurity matter incursions.</li> </ul>	All Stakeholders							
(s23) Prevent or minimise the	Implement "reasonable and practical" measures for preventing or minimising natural spread risk.	All Landholders							
likelihood of spread (biosecurity risk)	• Implement property and site containment measures for new (Restricted, locally declared and non-declared) invasive pest incursions.	All Landholders							
by natural processes and adverse									
effects (biosecurity event) to a									
biosecurity consideration.									
	Implement "reasonable and practical" best practice control measures to prevent or minimise (any and significant) adverse effects.	All Stakeholders							
(s23) Prevent or minimise adverse	<ul> <li>Target invasive pests in accordance with catchment based management objective (Prevention).</li> </ul>	All Stakeholders							
effects (any and significant) to a	• Target invasive pests listed as "Significant" within the McKinlay Shire Biosecurity plan 2019 in accordance with catchment management objective (Prevention).	All Stakeholders							
biosecurity consideration.	<ul> <li>Implement catchment based management objective (Prevention) for invasive pest <u>animals</u> in accordance with pest animal welfare legislation and best practice management (approved methods, registered products and applications, timing, cost benefit, etc.).</li> </ul>	All Stakeholders							
	Implement "reasonable and practical" measures and available services to support compliance with obligations under the Act.	All Stakeholders							
(s48) Local Government must ensure	• Council to support stakeholder implementation of "reasonable and practical" (Prevention) actions through landholder incentive programs to facilitate stakeholder	MSC							
IBM is managed within its LGA, in	compliance across the LGA.	MSC							
compliance with the Act. (GBO,	• Implement a surveillance program (under the Biosecurity Act or Local Laws) to support powers of entry and monitor compliance among stakeholder sectors (likely	IVISC							
restricted matter categories and prohibited matter responsibilities).	carriers) carrying out high risk activities, where necessary.  Conduct an annual review to monitor and evaluate the effectiveness of Council programs (including incentive programs) and actions to support ongoing	MSC /PAG							

Pest	Catchment	Distribution	Density	Declaration Status	Biosecurity Risk	National Significance	Strategic Actions
	Urban Districts	Not Present	Not Present	Restricted 3,4,5,6	Low	High	National Threat Abatement Program (TAP): Prevent foxes occupying new areas in Australia
	Norman	Not Present	Not Present	Restricted 3,4,5,6	High	High	and eradicate foxes from areas of high conservation value (i.e. Julia Creek dunnart Habitat).  National Recovery Plan for the Julia Creek Dunnart: (Priority Action)
European fox (Vulpes vulpes)	Flinders & Saxby	Not Present	Not Present	Restricted 3,4,5,6	High	High	Implement control programs to reduce spread and impacts on known Julia Creek Dunnart (Sminthopsis douglasi) habitat and key sites across the catchment as defined within the
	Lower Cloncurry	Not Present	Not Present	Restricted 3,4,5,6	Significant	Significant	recovery plan. i.e Lyrian (Lower Cloncurry), Toorak and Proa (Upper Cloncurry)  Local laws: A person must not introduce, propagate, breed or provide harbour to a locally
	Upper Cloncurry	Not Present	Not Present	Restricted 3,4,5,6	Significant	Significant	declared pest.
European Rabbit (Oryctolagus cuniculus)	Norman	Not Present	Not Present	Restricted 3,4,5,6	High	High	National Threat Abatement Program (TAP): Eradicate new incursions outlying the core area of national distribution.  Local Laws: A person must not introduce, propagate, breed or provide harbour to a locally declared pest.
	Lower Cloncurry	Not Present	Not Present	Restricted 3,4,6	High	Low	Queensland Feral Deer Management Strategy 2013-2019: Develop and implement awareness programs to support adoption of best practice management techniques and
Feral Chital Deer (Axis axis)	Upper Cloncurry	Not Present	Not Present	Restricted 3,4,6	High	Low	procedures for prevention of new populations where feral deer are posing significant risk.
	Eyre and Diamantina	Not Present	Not Present	Restricted 3,4,6	High	Low	<b>Local Laws:</b> A person must not introduce, propagate, breed or provide harbour to a locally declared pest.
	Norman	Not Present	Not Present	Not Declared	Significant	Low	
	Flinders & Saxby	Not Present	Not Present	Not Declared	Significant	Low	Biosecurity Act 2014: All persons who deal with and reasonably ought to know, has a General Biosecurity Obligation to take all reasonable and practical measures to prevent or
Singapore Ant (Monomorium destructor)	Lower Cloncurry	Not Present	Not Present	Not Declared	Significant	Low	minimise the biosecurity risk.
	Upper Cloncurry	Not Present	Not Present	Not Declared	Significant	Low	<b>Local Laws:</b> A person must not introduce, propagate, breed or provide harbour to a locally declared pest.
	Eyre and Diamantina	Not Present	Not Present	Not Declared	Significant	Low	
				In	vasive Pest Anim	al Alert List	
NA	NA	NA	NA	NA	NA	NA	NA

# **ERADICATION PROGRAM**

# Table 12: Eradication

### **Management Objective**

**Eradication** - Take all reasonable and practical measures to prevent establishment and return a designated area back to pest free status. Delimit and eliminate of every individual species, including the population's reproductive capacity and reintroduction ability, within a designated area.

Management (	Obligation				Reas	onable and Pr	actical Actions	Stakeholder						
(s23) All persons who de Biosecurity Matter, a car an activity posing a biose General Biosecurity Obli "reasonably ought to know	rier or carries out ecurity risk has a gation and must	management (i.	mplement "reasonable and practical" measures to ensure stakeholders are aware of pests, their risks, impacts and General Biosecurity Obligations for nanagement (i.e. defined protocol, practices and actions for prevention, surveillance, reporting, monitoring, containment, best practice management an IVAIIIIIIIIIIIIIIIIIIIIIIIIIIIIIIIIIII											
Implement "reasonable and practical" prevention measures to minimise the likelihood of spread by carriers or by carrying out an activity.  NA  NA								NA						
spread (entry and establishment) by carriers or carrying out an activity (biosecurity event).  Implement "reasonable and practical" prevention, surveillance and reporting measures to minimise the likelihood of spread (entry and potentially new or prohibited pests.  NA							sures to minimise the likelihood of spread (entry and establishment) of	NA						
(s23) Prevent or minimis of spread (biosecurity ris processes and adverse e event) to a biosecurity or	sk) by natural ffects (biosecurity	Implement "reasonable and practical" measures for preventing or minimising natural spread risk.  NA  NA												
(s23) Prevent or minimis (any and significant) to a consideration.		Implement "rea	sonable and p	ractical" best prac	ctice control mea	sures to prevent o	r minimise (any and significant) adverse effects.	NA						
managed within its LGA, the Act. (GBO, restricted	(s48) Local Government must ensure IBM is managed within its LGA, in compliance with the Act. (GBO, restricted matter categories and prohibited matter responsibilities).  Implement "reasonable and practical" measures and available services to support compliance with obligations under the Act.  NA													
Pest	Catchment	Distribution Density Declaration Status Risk Significance Strategic Actions												

# **CONTAINMENT (A) PROGRAM**

# Table 13: Containment (A)

### **Management Objective**

**Containment (A) Intensive Management** - Take all reasonable and practical measures to contain a localised population within a designated area. Intensively reduce the distribution, density and reproductive ability of the contained, localised population with the aim of progressing to eradication.

	of the contained, localised population with the aim of progressing to eradication.	Challada IV					
Management Obligation	Reasonable and Practical Actions	Stakeholder					
	Implement "reasonable and practical" measures to ensure stakeholders are aware of pests, their risks, impacts and General Biosecurity Obligations for	All Stakeholders					
	management (i.e. defined protocol, practices and actions for prevention, surveillance, reporting, monitoring, containment, best practice management and available services).						
(s23) All persons who deal with Invasive	,	All Stakeholders					
Biosecurity Matter, a carrier or carries	to facilitate compliance with general biosecurity obligations.						
out an activity posing a biosecurity risk	(See Strategic Program 6: Awareness and Education, Table 8. Example: disseminate educational materials such as Biosecurity Act (GBO) fact sheet, Restricted and						
has a General Biosecurity Obligation	Prohibited Matter obligations, pest fact sheets, posters, SOP's and COP's for animal welfare etc. via email, during 1080 programs, notice boards, social media or by						
and must "reasonably ought to know".	other communication platforms as necessary).						
. 0	Map invasive pest animals to define pest presence and monitor pest distribution and density.	All Landholders					
	<ul> <li>Collect invasive plant animal impact and control data adequate for an asset management review and evaluation.</li> </ul>	All Landholders					
	• Support staff training, accreditation and licensing (i.e. Pest identification, pesticides, clean down practices, best practice management etc.).	All Stakeholders					
	Implement "reasonable and practical" prevention measures to minimise the likelihood of spread by carriers or by carrying out an activity.	All Stakeholders					
	<ul> <li>Prevent the deliberate keeping, feeding, sale, dispersal and disposal of restricted and prohibited pests.</li> </ul>	All Stakeholders					
	• Implement prevention protocol into operational activities to manage spread risk (entry, establishment, spread and liability) associated with carriers and carrying out	All Stakeholders					
	high-risk activities.						
(-22) Decreate a mainimina tha	<ul> <li>Use Invasive Biosecurity Matter Hygiene Declarations for carriers entering or exiting the property or shire.</li> </ul>						
(s23) Prevent or minimise the	o Promote and utilise local and regional clean down sites.						
likelihood of spread (entry and	<ul> <li>Conduct inspections of high-risk carriers (i.e. Contractors machinery, vehicles, livestock, fodder, visitors, hunters etc.).</li> </ul>						
establishment) by carriers or carrying	<ul> <li>Implement property and /or site access biosecurity signage.</li> </ul>						
out an activity (biosecurity event).	Implement "reasonable and practical" prevention, surveillance and reporting measures to minimise the likelihood of spread (entry and establishment) of potentially	All Stakeholders					
	new or prohibited pests.						
	• Implement prevention, surveillance and reporting protocol for new, Restricted or Prohibited Matter into general operational activities (mustering, road maintenance						
	programs etc.).						
	<ul> <li>Report and or contain suspected prohibited matter or potentially new invasive biosecurity matter incursions.</li> </ul>	All Stakeholders					
(s23) Prevent or minimise the	Implement "reasonable and practical" measures for preventing or minimising natural spread risk.	All Landholders					
likelihood of spread (biosecurity risk)	• Implement (Containment A) property and site containment measures for new (Restricted, locally declared and non-declared) invasive pest incursions.	All Landholders					
by natural processes and adverse	• Implement pest animal control programs (baiting / trapping / Shooting) targeting critical habitats (wild dogs and feral pigs) and critical focal points (wild dogs) of pest	All Landholders					
effects (biosecurity event) to a	animals with consideration to (home range) property boundaries to minimise connectivity and natural spread outside property boundaries.						
biosecurity consideration.							
	Implement "reasonable and practical" best practice control measures to prevent or minimise (any and significant) adverse effects.	All Stakeholders					
(s23) Prevent or minimise adverse	• Target invasive pests in accordance with catchment based management objective (Containment A - Intensive Management).	All Stakeholders					
effects (any and significant) to a	• Target invasive pests listed as "Significant" within the McKinlay Shire Biosecurity plan 2019 in accordance with catchment management objective (Containment A).	All Stakeholders					
biosecurity consideration.	• Implement catchment based management objective (Containment A - Intensive Management) for invasive pest animals in accordance with pest animal welfare	All Stakeholders					
	legislation and best practice management (approved methods, registered products and applications, timing, cost benefit, etc.).	All Landholders					
	Participate in Local Government incentive programs in collaboration with neighbours to form catchment groups, align commitments and attract funding.						
	Implement "reasonable and practical" measures and available services to support compliance with obligations under the Act.	All Stakeholders					
(s48) Local Government must ensure IBM is managed within its LGA, in	• Council to support stakeholder implementation of "reasonable and practical" (Containment A) actions through landholder incentive programs to facilitate	MSC					
	stakeholder compliance across the LGA.	MSC					
compliance with the Act. (GBO,	• Implement a surveillance program (under the Biosecurity Act or Local Laws) to support powers of entry and monitor compliance with the Act among stakeholder	IVISC					
restricted matter categories and	sectors where necessary (i.e. particularly those managing "significant" high risk pests, likely carriers, carrying out high risk activities, in contravene of local laws,						
prohibited matter responsibilities).	restricted matter categories (1-7) or prohibited matter obligations (s36 and s37)).	MSC / PAG					
	Conduct an annual review to monitor and evaluate the effectiveness of Council programs (including incentive programs) and actions to support ongoing improvements and stakeholder compliance under the Act.	WISC/TAG					
	improvements and stakeholder compliance under the Act.						

Pest	Catchment	Distribution	Density	Declaration Status	Biosecurity Risk	National Significance	Strategic Actions
European fox (Vulpes vulpes)	Eyre and Diamantina	Localised	Occasional	Restricted 3,4,5,6	Significant	Significant	National Threat Abatement Program (TAP): Prevent foxes occupying new areas in Australia and eradicate foxes from areas of high conservation value (i.e. Julia Creek dunnart Habitat).  National Recovery Plan for the Julia Creek Dunnart: (Priority Action) Implement control programs to reduce impacts on known Julia Creek Dunnart (Sminthopsis douglasi) habitat and key sites across the catchment as defined within the recovery plan. i.e Yorkshire Downs.  Local laws: A person must not introduce, propagate, breed or provide harbour to a locally declared pest.
	Urban Districts	Localised	Occasional	Restricted 3,4,5,6	High	High	
	Flinders & Saxby	Localised	Occasional	Restricted 3,4,5,6	High	High	National Threat Abatement Program (TAP): Eradicate new incursions outlying the core area
European Rabbit (Oryctolagus cuniculus)	Lower Cloncurry	Localised	Occasional	Restricted 3,4,5,6	High	High	of national distribution.
, , , , , , , , , , , , , , , , , , , ,	Upper Cloncurry	Localised	Occasional	Restricted 3,4,5,6	High	High	Local Laws: A person must not introduce, propagate, breed or provide harbour to a locally declared pest.
	Eyre and Diamantina	Localised	Occasional	Restricted 3,4,5,6	High	High	
Feral Pig (Sus scrofa)	Urban District	Localised	Occasional	Restricted 3,4,6	High	Medium	National Threat Abatement Program (TAP): Manage feral pigs impacting key assets. Raise awareness of the risk of human and animal diseases and transmission associated with feral pigs.  Qld Feral Pig Strategy: Develop and implement awareness programs to encourage adoption of effective feral pig management. Be aware / report potential disease in feral pigs.  Local Laws: A person must not introduce, propagate, breed or provide harbour to a locally declared pest.
Wild Dog (Canis lupus familiaris) other than a domestic dog	Urban District	Localised	Occasional	Restricted 3,4,6	High	High	National Wild Dog Action Plan: Provide leadership and coordination for the management of wild dogs. Increase awareness, understanding and capacity building with regard to wild dog management. Mitigate the negative impacts caused by wild dogs. Monitor and continuously improve wild dog management.  Queensland Wild Dog Management Strategy 2011-2016: Effective control of wild dog across all tenures. Reduce wild dog impacts to as close to zero as is practicable. Reduce wild dog impacts in peri-urban and rural residential management zones. Develop improved control practices.  Local Laws: A person must not introduce, propagate, breed or provide harbour to a locally declared pest.

# **CONTAINMENT (B) PROGRAM**

### Table 14: Containment (B)

### **Management Objective**

Containment (B) Outlier Management and Progressive Reduction - Take all reasonable and practical measures to remove scattered individuals or isolated outlier communities and contain a widespread population to a core, designated area at a property level. Progressively reduce the core, designated area to minimise spread risk (by carriers and natural processes) from a contained area or the property boundary and reduce impacts to priority assets (biosecurity considerations).

Management Obligation	Reasonable and Practical Actions	Stakeholder							
/ 20\ tll	Implement "reasonable and practical" measures to ensure stakeholders are aware of pests, their risks, impacts and General Biosecurity Obligations for management (i.e. defined protocol, practices and actions for prevention, surveillance, reporting, monitoring, containment, best practice management and available services).	All Stakeholders							
(s23) All persons who deal with Invasive Biosecurity Matter, a carrier or carries out an activity posing a	• Establish an education and awareness program targeting employees, contractors, visitors etc. to promote pest awareness, including protocol, practices and actions to facilitate compliance with general biosecurity obligations.  (See Strategic Program 6: Awareness and Education, Table 8. Example: disseminate educational materials such as Biosecurity Act (GBO) fact sheet, Restricted and Prohibited Matter obligations,								
biosecurity risk has a General Biosecurity Obligation and must	pest fact sheets, posters, SOP's and COP's for animal welfare etc. via email, during 1080 programs, notice boards, social media or by other communication platforms as necessary).								
"reasonably ought to know".	<ul> <li>Map invasive pest animals to define pest presence and monitor pest distribution and density.</li> <li>Collect invasive plant animal impact and control data adequate for an asset management review and evaluation.</li> </ul>	All Landholders All Landholders							
	• Support staff training, accreditation and licensing (i.e. Pest identification, pesticides, clean down practices, best practice management etc.).	All Stakeholders							
	Implement "reasonable and practical" prevention measures to minimise the likelihood of spread by carriers or by carrying out an activity.	All Stakeholders							
	• Prevent the deliberate keeping, feeding, sale, dispersal and disposal of restricted and prohibited pests.	All Stakeholders All Stakeholders							
	<ul> <li>Implement prevention protocol into operational activities to manage spread risk (entry, establishment, spread and liability) associated with carriers and carrying out high-risk activities.</li> </ul>	All Stakeholders							
(s23) Prevent or minimise the	o Use Invasive Biosecurity Matter Hygiene Declarations for carriers entering or exiting the property or shire.								
likelihood of spread (entry and	<ul> <li>Promote and utilise local and regional clean down sites.</li> <li>Conduct inspections of high-risk carriers (i.e. Contractors machinery, vehicles, livestock, fodder, visitors, hunters etc.).</li> </ul>								
establishment) by carriers or carrying	<ul> <li>Implement property and /or site access biosecurity signage.</li> </ul>								
out an activity (biosecurity event).	Implement "reasonable and practical" prevention, surveillance and reporting measures to minimise the likelihood of spread (entry and establishment) of potentially								
	new or prohibited pests.								
	• Implement prevention, surveillance and reporting protocol for new, Restricted or Prohibited Matter into general operational activities (mustering, road maintenance programs etc.).								
	Report and or contain suspected prohibited matter or potentially new invasive biosecurity matter incursions.	All Stakeholders							
(s23) Prevent or minimise the	Implement "reasonable and practical" measures for preventing or minimising natural spread risk.	All Landholders							
likelihood of spread (biosecurity	• Implement pest animal control programs (baiting / trapping / Shooting) targeting critical habitats (wild dogs and feral pigs) and critical focal points (wild dogs) of pest	All Landholders							
risk) by natural processes and adverse effects (biosecurity event)	animals with consideration to (home range) property boundaries to minimise connectivity and natural spread outside property boundaries.								
to a biosecurity consideration.									
	Implement "reasonable and practical" best practice control measures to prevent or minimise (any and significant) adverse effects.	All Stakeholders							
(s23) Prevent or minimise adverse	• Target invasive pests in accordance with catchment based management objective (Containment B - Outlier Management and Progressive Reduction).	All Stakeholders							
effects (any and significant) to a	• Target invasive pests listed as "Significant" within the McKinlay Shire Biosecurity plan 2019 in accordance with catchment management objective (Containment B).	All Stakeholders All Stakeholders							
biosecurity consideration.	• Implement catchment based management objective (Containment B - Outlier Management and Progressive Reduction) for invasive pest animals in accordance with pest animal welfare legislation and best practice management (approved methods, registered products and applications, timing, cost benefit, etc.).	All Stakeholders							
	• Participate in Local Government incentive programs in collaboration with neighbours to form catchment groups, align commitments and attract funding.	All Landholders							
	Implement "reasonable and practical" measures and available services to support compliance with obligations under the Act.	All Stakeholders							
(s48) Local Government must ensure IBM is managed within its LGA, in compliance with the Act. (GBO, restricted matter categories and	• Council to support stakeholder implementation of "reasonable and practical" (Containment B) actions through landholder incentive programs to facilitate stakeholder	MSC							
	compliance across the LGA.  • Implement a surveillance program (under the Biosecurity Act or Local Laws) to support powers of entry and monitor compliance with the Act among stakeholder sectors where necessary (i.e. particularly those managing "significant" high risk pests, likely carriers, carrying out high risk activities, in contravene of local laws, restricted matter categories (1-7) or prohibited matter obligations (s36 and s37)).	MSC							
prohibited matter responsibilities).	<ul> <li>Conduct an annual review to monitor and evaluate the effectiveness of Council programs (including incentive programs) and actions to support ongoing improvements and stakeholder compliance under the Act.</li> </ul>	MSC / PAG							

Pest	Catchment	Distribution	Density	Declaration Status	Biosecurity Risk	National Significance	Strategic Actions
Feral Chital Deer	Norman	Localised	Occasional	Restricted 3,4,6	High	Low	Queensland Feral Deer Management Strategy 2013-2019: Develop and implement awareness programs to support adoption of best practice management techniques and procedures for prevention of new
(Axis axis)	Flinders & Saxby	Localised	Occasional	Restricted 3,4,6	High	Low	populations and control in areas where feral deer are posing significant risk or impact.  Local Laws: A person must not introduce, propagate, breed or provide harbour to a locally declared pest.

# **CONTAINMENT (C) PROGRAM**

# Table 15: Containment (C)

# **Management Objective**

Containment (C) Asset Protection and Impact Reduction - Take all reasonable and practical measures to contain a widespread population and establish pest free areas at a property level.

Mightish spread risk (by carriers and natural processes) from a contained area or the property boundary and protect pest free areas and priority assets (biosecurity considerations)

	s and natural processes) from a contained area or the property boundary and protect pest free areas and priority assets (biosecurity considerations).								
Management Obligation	Reasonable and Practical Actions	Stakeholder							
	Implement "reasonable and practical" measures to ensure stakeholders are aware of pests, their risks, impacts and General Biosecurity Obligations for management (i.e.	All Stakeholders							
	defined protocol, practices and actions for prevention, surveillance, reporting, monitoring, containment, best practice management and available services).	All Stakeholders							
(s23) All persons who deal with									
Invasive Biosecurity Matter, a carrier									
or carries out an activity posing a	(See Strategic Program 6: Awareness and Education, Table 8. Example: disseminate educational materials such as Biosecurity Act (GBO) fact sheet, Restricted and Prohibited								
biosecurity risk has a General	Matter obligations, pest fact sheets, posters, SOP's and COP's for animal welfare etc. via email, during 1080 programs, notice boards, social media or by other communication								
Biosecurity Obligation and must	platforms as necessary).								
"reasonably ought to know".	Map invasive pest animals to define pest presence and monitor pest distribution and density.	All Landholders							
	Collect invasive plant animal impact and control data adequate for an asset management review and evaluation.	All Landholders							
	• Support staff training, accreditation and licensing (i.e. Pest identification, pesticides, clean down practices, best practice management etc.).	All Stakeholders							
	Implement "reasonable and practical" prevention measures to minimise the likelihood of spread by carriers or by carrying out an activity.	All Stakeholders							
	<ul> <li>Prevent the deliberate keeping, feeding, sale, dispersal and disposal of restricted and prohibited pests.</li> </ul>	All Stakeholders							
	• Implement prevention protocol into operational activities to manage spread risk (entry, establishment, spread and liability) associated with carriers and carrying out high-	All Stakeholders							
	risk activities.								
(s23) Prevent or minimise the	<ul> <li>Use Invasive Biosecurity Matter Hygiene Declarations for carriers entering or exiting the property or shire.</li> </ul>								
likelihood of spread (entry and	o Promote and utilise local and regional clean down sites.								
establishment) by carriers or carrying	o Conduct inspections of high-risk carriers (i.e. Contractors machinery, vehicles, livestock, fodder, visitors, hunters etc.).								
out an activity (biosecurity event).	o implement property and for site access biosecurity signage.								
	Implement "reasonable and practical" prevention, surveillance and reporting measures to minimise the likelihood of spread (entry and establishment) of potentially new	All Stakeholders							
	or prohibited pests.								
	• Implement prevention, surveillance and reporting protocol for new, Restricted or Prohibited Matter into general operational activities (mustering, road maintenance	All Stakeholders							
	programs etc.).	AU 6: 1 1 11							
	Report and or contain suspected prohibited matter or potentially new invasive biosecurity matter incursions.	All Stakeholders							
(s23) Prevent or minimise the	Implement "reasonable and practical" measures for preventing or minimising natural spread risk.	All Landholders							
likelihood of spread (biosecurity	• Implement pest animal control programs (baiting / trapping / Shooting) targeting critical habitats (wild dogs and feral pigs) and critical focal points (wild dogs) of pest	All Landholders							
risk) by natural processes and	animals with consideration to (home range) property boundaries to minimise connectivity and natural spread outside property boundaries.								
adverse effects (biosecurity event)									
to a biosecurity consideration.		All Challada Idaa							
	Implement "reasonable and practical" best practice control measures to prevent or minimise (any and significant) adverse effects.	All Stakeholders							
(s23) Prevent or minimise adverse	• Target invasive pests in accordance with catchment based management objective (Containment C – Asset Protection and Impact Reduction).	All Stakeholders							
effects (any and significant) to a	• Target invasive pests listed as "Significant" within the McKinlay Shire Biosecurity plan 2019 in accordance with catchment management objective (Containment C).	All Stakeholders							
biosecurity consideration.	• Implement catchment based management objective (Containment C – Asset Protection and Impact Reduction) for invasive pest animals in accordance with pest animal	All Stakeholders							
	welfare legislation and best practice management (approved methods, registered products and applications, timing, cost benefit, etc.).	All Landholders							
	Participate in Local Government incentive programs in collaboration with neighbours to form catchment groups, align commitments and attract funding.								
	Implement "reasonable and practical" measures and available services to support compliance with obligations under the Act.	All Stakeholders							
(s48) Local Government must ensure	• Council to support stakeholder implementation of "reasonable and practical" (Containment C) actions through landholder incentive programs to facilitate stakeholder	MSC							
IBM is managed within its LGA, in	compliance across the LGA.								
compliance with the Act. (GBO,	• Implement a surveillance program (under the Biosecurity Act or Local Laws) to support powers of entry and monitor compliance with the Act among stakeholder sectors	MSC							
restricted matter categories and	where necessary (i.e. particularly those managing "significant" high risk pests, likely carriers, carrying out high risk activities, in contravene of local laws, restricted matter								
prohibited matter responsibilities).	categories (1-7) or prohibited matter obligations (s36 and s37)).	MCC / DAC							
• •	Conduct an annual review to monitor and evaluate the effectiveness of Council programs (including incentive programs) and actions to support ongoing improvements	MSC / PAG							
	and stakeholder compliance under the Act.								

Pest	Catchment	Distribution	Density	Declaration Status	Biosecurity Risk	National Significance	Strategic Actions			
	Urban Districts	Widespread	Occasional	Restricted 3,4,6	Medium	High	National Threat Abatement Program (TAP): Reduce impacts to critical habitats (under the			
	Norman	Widespread	Occasional	Restricted 3,4,6	High	High	EPBC Act 1999) of Endangered, Vulnerable and Endemic spp by supporting integrated control options. Improve effectiveness of existing control options. Develop or maintain alternative strategies for threatened species recovery. Increase public support for feral cat management			
Feral Cat	Flinders & Saxby	Widespread	Occasional	Restricted 3,4,6	High	High	and promote responsible cat ownership in urban districts.			
(Felis catus), other than a domestic cat	Lower Cloncurry	Widespread	Occasional	Restricted 3,4,6	Significant	Significant	<b>Priority Action:</b> Implement control programs to reduce impacts on ("Endangered") Julia Creek Dunnart (Sminthopsis douglasi) across key sites as defined within the recovery plan. i.e Lyrian (Lower Cloncurry), Toorak, Proa (Upper Cloncurry) and Yorkshire Downs (Eyre & Diamantina)			
	Upper Cloncurry	Widespread	Occasional	Restricted 3,4,6	Significant	Significant	etc.			
	Eyre & Diamantina	Widespread	Occasional	Restricted 3,4,6	Significant	Significant	<b>Local Laws:</b> A person must not introduce, propagate, breed or provide harbour to a locally declared pest.			
	Norman	Widespread	Common	Restricted 3,4,6	High	Medium	National Threat Abatement Program (TAP): Manage feral pigs impacting key assets. Raise			
	Flinders & Saxby	Widespread	Common	Restricted 3,4,6	High	Medium	awareness and motivation to strengthen commitment to act on feral pig problems. Encou the integration of feral pig management into land management activities.			
Feral Pig (Sus scrofa)	Lower Cloncurry	Widespread	Common	Restricted 3,4,6	High	Medium	<b>Qld Feral Pig Strategy:</b> Develop and implement awareness programs to encourage adoption of effective feral pig management. Be aware / report potential disease in feral pigs.			
	Upper Cloncurry	Widespread	Common	Restricted 3,4,6	High	Medium	Local Laws: A person must not introduce, propagate, breed or provide harbour to a locally			
	Eyre & Diamantina	Widespread	Common	Restricted 3,4,6	High	Medium	declared pest.			
	Norman	Widespread	Common	Restricted 3,4,6	Significant	Significant	National Wild Dog Action Plan: Provide leadership and coordination for the management of wild dogs. Increase awareness, understanding and capacity building with regard to wild dog			
Wall 5	Flinders & Saxby	Widespread	Common	Restricted 3,4,6	Significant	Significant	management. Mitigate the negative impacts caused by wild dogs. Monitor and continuously improve wild dog management.			
Wild Dog (Canis lupus familiaris)	Lower Cloncurry	Widespread	Common	Restricted 3,4,6	Significant	Significant	Queensland Wild Dog Management Strategy 2011-2016: Effective control of wild dog across all tenures. Reduce wild dog impacts to as close to zero as is practicable. Reduce wild dog impacts			
other than a domestic dog	Upper Cloncurry	Widespread	Common	Restricted 3,4,6	Significant	Significant	in peri-urban and rural residential management zones. Develop improved control practices.			
	Eyre & Diamantina	Widespread	Common	Restricted 3,4,6	Significant	Significant	<b>Local Laws:</b> A person must not introduce, propagate, breed or provide harbour to a locally declared pest.			
Singapore Ant (Monomorium destructor)	Urban Districts	rban Districts Widespread	lespread Common	Not Declared	Significant	Low	<b>Biosecurity Act 2014:</b> All persons who deal with and reasonably ought to know, has a General Biosecurity Obligation to take all reasonable and practical measures to prevent or minimise the biosecurity risk.			
onomorium destructory							<b>Local Laws:</b> A person must not introduce, propagate, breed or provide harbour to a locally declared pest.			

# **INVASIVE PEST PLANT PROGRAMS**

#### **PREVENTION PROGRAM**

Table 16: Prevention

### **Management Objective**

Prevention - Take all reasonable and practical action to prevent the entry of new Invasive Biosecurity Matter into the Local Government Area or catchment management area.

Management Obligation	Reasonable and Practical Actions	Stakeholder					
	Implement "reasonable and practical" measures to ensure stakeholders are aware of pests, their risks, impacts and General Biosecurity Obligations for management (i.e. defined protocol, practices and actions for prevention, surveillance, reporting, monitoring, containment, best practice management and available services).	All Stakeholders					
	• Establish an education and awareness program targeting employees, contractors, visitors etc. to promote pest awareness, including protocol, practices and actions to facilitate compliance with general biosecurity obligations.						
(s23) All persons who deal with	(See Strategic Program 6: Awareness and Education, Table 8. Example: disseminate educational materials such as Biosecurity Act (GBO) fact sheet, Restricted and Prohibited Matter obligations, pest alert list, pest fact sheets etc, via notice boards, social media or by other communication platforms as necessary).						
Invasive Biosecurity Matter, a carrier or carries out an activity posing a	• Promote awareness of prevention, surveillance and monitoring considerations for high risk carriers through education programs associated with high-risk activities and likely spread triggers.	All Stakeholders					
biosecurity risk has a General Biosecurity Obligation and must	<ul> <li>High-risk pests or contaminants (i.e. P.acacia, Parthenium, GRT, Gamba, Sickle pod, Prohibited Matter etc.).</li> <li>High-risk pathways (i.e. state roads, local roads, property access roads).</li> </ul>						
"reasonably ought to know".	o High-risk vectors or carriers (i.e. livestock, fodder, machinery, vehicles, tourists, hunters, or other carriers).						
, , , , ,	o High-risk incursion areas (i.e. roadsides, rest areas, tourist sites, stock yards, stock routes, stock feeding areas, stock water points, camp reserves etc.).  ○ High-risk activities (i.e. roadside slashing, road construction, earth works, tourism, public gardens, markets, nurseries, the transport of fodder, cattle or contaminated						
	thing).						
	o High-risk periods (i.e. post drought, flood, fire or post high-risk activity).						
	Implement pest data capture program to define pest presence and monitor pest distribution and density (i.e. pest mapping).      Support that fitting (i.e. past identification plans down programs at a).	All Landholders All Stakeholders					
	Support staff training (i.e. Pest identification, clean down practices etc.).  Implement "reasonable and practical" prevention measures to minimise the likelihood of spread by carriers or by carrying out an activity.	All Stakeholders					
	<ul> <li>Prevent the intentional transport, moving, dispersal or disposal of invasive pests and reproductive material.</li> </ul>	All Stakeholders					
	Establish clean down sites and implement clean down protocol and practices for staff, contractors and visitors (high-risk carriers).	All Stakeholders					
	<ul> <li>Implement prevention protocol into operational activities to manage spread risk (entry, establishment, spread and liability) associated with carriers and carrying out high-</li> </ul>	All Stakeholders					
	risk activities.						
	<ul> <li>Use Invasive Biosecurity Matter Hygiene Declarations for carriers entering or exiting the property or shire.</li> </ul>						
	o Promote and utilise local and regional clean down sites.						
(s23) Prevent or minimise the	<ul> <li>Implement property and /or site access biosecurity signage.</li> </ul>						
likelihood of spread (entry and	<ul> <li>Conduct inspections of high-risk carriers (i.e. Contractors machinery, vehicles, livestock, fodder, visitors, hunters etc.).</li> </ul>						
establishment) by carriers or carrying	○ Remove high-risk pests along high-risk roads or areas posing risk by carriers.						
out an activity (biosecurity event).	<ul> <li>Contain fodder risk during transport (tarps) and feeding (designated area).</li> </ul>						
	<ul> <li>Implement stock holding periods for potentially contaminated stock prior to transport and stock route movements.</li> </ul>						
	Implement "reasonable and practical" prevention, surveillance and reporting measures to minimise the likelihood of spread (entry and establishment) of potentially new or prohibited pests.	All Stakeholders					
	• Implement prevention, surveillance and reporting protocol for new, Restricted or Prohibited Matter into general operational activities (mustering, road maintenance	All Stakeholders					
	programs etc.).						
	• Report and or contain suspected Prohibited Matter or potentially new invasive biosecurity matter incursions.	All Stakeholders					
(s23) Prevent or minimise the	Implement "reasonable and practical" measures for preventing or minimising natural spread risk.	All Landholders					
likelihood of spread (biosecurity risk) by natural processes and adverse effects (biosecurity event)	• Implement property and site containment measures for new (Restricted, locally declared and non-declared) invasive pest incursions.	All Landholders					
to a biosecurity consideration.							

	Implement "reasonable and practical" best practice control measures to prevent or minimise (any and significant) adverse effects.	All Stakeholders						
(-22) Decrease and a series and a series	• Target invasive pests in accordance with catchment based management objective (Prevention).							
(s23) Prevent or minimise adverse	• Target invasive pests listed as "Significant" within the McKinlay Shire Biosecurity plan 2019 in accordance with catchment management objective (Prevention).	All Stakeholders						
effects (any and significant) to a biosecurity consideration.	• Implement catchment management objective ( <b>Prevention</b> ) for all invasive pest <u>plants</u> in accordance with legislated requirements and best practice management (registered herbicides, approved methods and applications, timing, cost benefit, etc.).							
	<ul> <li>Participate in Local Government incentive programs in collaboration with neighbours to form catchment groups, align commitments and attract funding.</li> </ul>							
	Implement "reasonable and practical" measures and available services to support compliance with obligations under the Act.	All Stakeholders						
(s48) Local Government must ensure IBM is managed within its LGA, in	<ul> <li>Council to support stakeholder implementation of "reasonable and practical" (Prevention) actions through landholder incentive programs to facilitate stakeholder compliance across the LGA.</li> </ul>	MSC						
compliance with the Act. (GBO, restricted matter categories and	<ul> <li>Implement a surveillance program (under the Biosecurity Act or Local Laws) to support powers of entry and monitor compliance among stakeholder sectors (likely carriers) carrying out high risk activities, where necessary.</li> </ul>	MSC						
prohibited matter responsibilities).	• Conduct an annual review to monitor and evaluate the effectiveness of Council programs (including incentive programs) and actions to support ongoing improvements and stakeholder compliance under the Act.	MSC / PAG						

Pest	Catchment	Distribution	Density	Declaration Status	Biosecurity Risk	National Significance	Strategic Actions	
	Urban Districts	Not Present	Not Present	Restricted 2,3,4,5	High	Significant		
Cacti spp	Norman	Not Present	Not Present	Restricted 2,3,4,5	High	Significant	<b>WoNS:</b> New infestations are prevented from establishing. Priority outlier infestations are	
	Flinders & Saxby	Not Present	Not Present	Restricted 2,3,4,5	High	Significant	contained or eradicated.  Local Laws: A person must not introduce, propagate, breed or provide harbour to a locally	
and all other species)	Lower Cloncurry	Not Present	Not Present	Restricted 2,3,4,5	High	Significant	declared pest.	
	Upper Cloncurry	Not Present	Not Present	Restricted 2,3,4,5	High	Significant		
	Norman	Not Present	Not Present	Restricted 3	High	High		
	Flinders & Saxby	Not Present	Not Present	Restricted 3	High	Significant	<b>WoNS:</b> Protect clean areas and prevent spread into nearby waterways.	
	Lower Cloncurry	Not Present	Not Present	Restricted 3	High	High	Local Laws: A person must not introduce, propagate, breed or provide harbour to a locally	
	Upper Cloncurry	Not Present	Not Present	Restricted 3	High High  Local Laws: A person must not introduce, propagate, breed or provide har declared pest.	declared pest.		
	Eyre & Diamantina	Not Present	Not Present	Restricted 3	High	High		
(Prosopis pallida &	Norman	Not Present	Not Present	Restricted 3	High	High	<b>WoNS:</b> Protect clean areas, promote early detection of new infestations, minimise spread and eradicate outlier infestations. <b>Local Laws:</b> A person must not introduce, propagate, breed or provide harbour to a locally declared pest.	
	Urban Districts	Not Present	Not Present	Restricted 3	High	Significant		
Parthenium	Norman	Not Present	Not Present	Restricted 3	High	Significant	<b>WoNS:</b> Establish procedures for early detection, prevent spread by high risk vectors and prevent new infestations from establishing.	
(Parthenium hysterophorus)	Flinders & Saxby	Not Present	Not Present	Restricted 3	High	Significant	Local Laws:  A person must not introduce, propagate, breed or provide harbour to a locally declared pest.	
	Lower Cloncurry	Not Present	Not Present	Restricted 3	High	Significant		

	Urban Districts	Not Present	Not Present	Restricted 3	Medium	High	<b>WoNS:</b> Confine Rubber vine to, and within, the containment line. Target areas at risk of with
Rubber vine (Cryptostegia grandiflora)	Upper Cloncurry	Not Present	Not Present	Restricted 3	High	Significant	awareness and early detection measures.  Local Laws: A person must not introduce, propagate, breed or provide harbour to a locally
,,,,,,,,,,,,,,,,,,,,,,,,,,,,,,,,,,,,,,,	Eyre & Diamantina	Not Present	Not Present	Restricted 3	High	Significant	declared pest.
Calotrope	Norman	Not Present	Not Present	Not Declared	High	Low	Biosecurity Act 2014: All persons who deal with and reasonably ought to know, has a General Biosecurity Obligation to take all reasonable and practical measures to prevent or minimise the
(Calotropis procera &	Upper Cloncurry	Not Present	Not Present	Not Declared	High	Low	biosecurity risk.
C. gigantea)	Eyre & Diamantina	Not Present	Not Present	Not Declared	High	Low	Local Laws: A person must not introduce, propagate, breed or provide harbour to a locally declared pest.
	Norman	Not Present	Not Present	Not Declared	High	Low	Biosecurity Act 2014: All persons who deal with and reasonably ought to know, has a General Biosecurity Obligation to take all reasonable and practical measures to prevent or minimise the
Leucaena	Flinders & Saxby	Not Present	Not Present	Not Declared	High	Low	biosecurity risk.
(Leucaena leucocephala) Includes all other spp &	Lower Cloncurry	Not Present	Not Present	Not Declared	High	Low	Industry Code of Practice: Avoid planting Leucaena near potential weed risk zones, minimise seed set in grazed stands, diminish the risk of live seed dispersal and control escaped plants
cultivars	Upper Cloncurry	Not Present	Not Present	Not Declared	High	Low	from grazed stands.
	Eyre & Diamantina	Not Present	Not Present	Not Declared	High	Low	Local Laws: A person must not introduce, propagate, breed or provide harbour to a locally declared pest.
	Norman	Not Present	Not Present	Not Declared	High	Low	
	Flinders & Saxby	Not Present	Not Present	Not Declared	High	Low	<b>Biosecurity Act 2014:</b> All persons who deal with and reasonably ought to know, has a General Biosecurity Obligation to take all reasonable and practical measures to prevent or minimise the
Neem tree (Azadirachta indica)	Lower Cloncurry	Not Present	Not Present	Not Declared	High	Low	biosecurity risk.
,	Upper Cloncurry	Not Present	Not Present	Not Declared	High	Low	Local Laws: A person must not introduce, propagate, breed or provide harbour to a locally declared pest.
	Eyre & Diamantina	Not Present	Not Present	Not Declared	High	Low	
					Invasive Pest P	lant Alert List	
Belly-ache bush (Jatropha gossypiifolia)	Not Present	Not Present	Not Present	Restricted 3	Significant	Significant	WoNS: New infestations are prevented from establishing. Develop and maintain early detection measures to protect clean areas. Implement eradication (or containment) programs when new infestations are discovered.  Local Laws: A person must not introduce, propagate, breed or provide harbour to a locally
							declared pest.
Giant rats tail grass (Sporobolus pyramidalis & S. natalensis)	Not Present	Not Present	Not Present	Restricted 3	High	Low	<b>Local Laws:</b> A person must not introduce, propagate, breed or provide harbour to a locally declared pest.
Salvinia	Not Present	Not Present	Not Present	Restricted 3	High	Significant	<b>WoNS:</b> Monitor waterways and promote invasion pathways (fishponds, dams, boats) to enable early detection of new infestations. Prevent new infestations from establishing.
(Salvinia molesta)				3			Local Laws: A person must not introduce, propagate, breed or provide harbour to a locally declared pest.

### **ERADICATION PROGRAM**

#### Table 17: Eradication

### **Management Objective**

Eradication - Take all reasonable and practical measures to prevent establishment and return a designated area back to pest free status. Delimit and eliminate of every individual species, including the population's reproductive capacity and reintroduction ability, within a designated area.

Managemen	t Obligation					F	Reasonable and	l Practical Actions	Stakeholder			
(s23) All persons who dea Biosecurity Matter, a car activity posing a biosecur Biosecurity Obligation an ought to know".	rier or carries out a rity risk has a Gene	ral	Implement "reasonable and practical" measures to ensure stakeholders are aware of pests, their risks, impacts and General Biosecurity Obligations for management (i.e. defined protocol, practices and actions for prevention, surveillance, reporting, monitoring, containment, best practice management and available services).  NA									
			Implemer NA	nt "reasonable a	nd practical" pr	evention measur	es to minimise the	likelihood of spread by carriers or by carrying out an activity.	NA			
(s23) Prevent or minimise (entry and establishment out an activity (biosecuri	•		nt "reasonable a ly new or prohib		evention, surveil	lance and reportin	g measures to minimise the likelihood of spread (entry and establishment) of	NA				
(s23) Prevent or minimise (biosecurity risk) by natu effects (biosecurity event consideration.	ral processes and a		NA	nt "reasonable a	nd practical" me	easures for preve	enting or minimisi	ng natural spread risk.	NA			
(s23) Prevent or minimise significant) to a biosecuri	•	any and		nt "reasonable a	nd practical" be	st practice contr	ol measures to pre	vent or minimise (any and significant) adverse effects.	NA			
(s48) Local Government i managed within its LGA, Act. (GBO, restricted mat prohibited matter respor	in compliance with ter categories and	the	Implemer NA	nt "reasonable a	nd practical" me	easures and avail	lable services to su	pport compliance with obligations under the Act.	NA			
Pest	Catchment	Dist	ibution Density Declaration Status Risk Significance Strategic Actions									

# **CONTAINMENT (A) PROGRAM**

Table 18: Containment (A)

### **Management Objective**

Containment (A) Intensive Management - Take all reasonable and practical measures to contain a localised population within a designated area. Intensively reduce the distribution, density and reproductive ability of the contained, localised population with the aim of progressing to eradication.

<b>Management Obligation</b>	Reasonable and Practical Actions	Stakeholder					
	Implement "reasonable and practical" measures to ensure stakeholders are aware of pests, their risks, impacts and General Biosecurity Obligations for	All Stakeholders					
	management (i.e. defined protocol, practices and actions for prevention, surveillance, reporting, monitoring, containment, best practice management and						
(s23) All persons who deal with Invasive	available services).						
Biosecurity Matter, a carrier or carries	• Establish an education and awareness program targeting employees, contractors, visitors etc. to promote pest awareness, including protocol, practices and actions	All Stakeholders					
out an activity posing a biosecurity risk	to facilitate compliance with general biosecurity obligations.						
has a General Biosecurity Obligation and	(See Strategic Program 6: Awareness and Education, Table 8. Example: disseminate educational materials such as Biosecurity Act (GBO) fact sheet, Restricted and						
must "reasonably ought to know".	Prohibited Matter obligations, pest alert list, pest fact sheets etc, via notice boards, social media or by other communication platforms as necessary).						
	<ul> <li>Map invasive pest plants to define pest presence and monitor pest distribution and density.</li> </ul>	All Landholders					
	<ul> <li>Support staff training, accreditation and licensing (i.e. Pest identification, herbicides, clean down practices, best practice management etc.).</li> </ul>	All Stakeholders					
	Implement "reasonable and practical" prevention measures to minimise the likelihood of spread by carriers or by carrying out an activity.	All Stakeholders					
	<ul> <li>Prevent the intentional transport, moving, dispersal or disposal of invasive pests and reproductive material.</li> </ul>	All Stakeholders					
	<ul> <li>Establish clean down sites and implement clean down protocol and practices for staff, contractors and visitors (high-risk carriers).</li> </ul>	All Stakeholders					
	<ul> <li>Consider prevention, surveillance and monitoring for high risk carriers associated with high-risk activities and likely spread triggers.</li> </ul>	All Stakeholders					
	o High-risk pests or contaminants (i.e. P.acacia, Parthenium, GRT, Gamba, Sickle pod, Prohibited Matter etc.).						
	<ul><li>High-risk pathways (i.e. state roads, local roads, property access roads).</li></ul>						
	<ul><li>High-risk vectors or carriers (i.e. livestock, fodder, machinery, vehicles, tourists, hunters, or other carriers).</li></ul>						
	o High-risk incursion areas (i.e. roadsides, rest areas, tourist sites, stock yards, stock routes, stock feeding areas, stock water points, camp reserves etc.).						
	o High-risk activities (i.e. roadside slashing, road construction, earth works, tourism, public gardens, markets, nurseries, the transport of fodder, cattle or						
	contaminated thing).						
s23) Prevent or minimise the likelihood	<ul> <li>High-risk periods (i.e. post drought, flood, fire or post high-risk activity).</li> </ul>						
of spread (entry and establishment) by	• Implement prevention protocol into operational activities to manage spread risk (entry, establishment, spread and liability) associated with carriers and carrying out						
carriers or carrying out an activity	high-risk activities.						
(biosecurity event).	<ul> <li>Use Invasive Biosecurity Matter Hygiene Declarations for carriers entering or exiting the property or shire.</li> </ul>						
,, , , , , , , , , , , , , , , , , , , ,	o Promote and utilise local and regional clean down sites.						
	o Implement property and /or site access biosecurity signage.						
	o Conduct inspections of high-risk carriers (i.e. Contractors machinery, vehicles, livestock, fodder, visitors, hunters etc.).						
	Remove high-risk pests along high-risk roads or areas posing risk by carriers.						
	Contain fodder risk during transport (tarps) and feeding (designated area).						
	o Implement stock holding periods for potentially contaminated stock.						
	Implement "reasonable and practical" prevention, surveillance and reporting measures to minimise the likelihood of spread (entry and establishment) of potentially	All Stakeholders					
	new or prohibited pests.	All Challahaldan					
	• Implement prevention, surveillance and reporting protocol for new, Restricted or Prohibited Matter into general operational activities (mustering, road maintenance	All Stakeholders					
	programs etc.).	All Chalcala alalana					
	Report and or contain suspected Prohibited Matter or potentially new invasive biosecurity matter incursions.	All Stakeholders					
(s23) Prevent or minimise the likelihood	Implement "reasonable and practical" measures for preventing or minimising natural spread risk.	All Landholders					
of spread (biosecurity risk) by natural	• Implement (Containment A) property and site containment measures for new (Restricted, locally declared and non-declared) invasive pest incursions.	All Landholders					
processes and adverse effects	• Implement a weed free, property boundary buffer zone to contain and minimise natural spread (of all invasive pest plants listed within the McKinlay Shire Biosecurity	All Landholders					
(biosecurity event) to a biosecurity	plan 2019) from outside of the property boundary: minimum of 40m from all boundaries, including minimum 10m either side of the bed and banks of a watercourse,						
consideration.	250m upstream from a property boundary.						

	Implement "reasonable and practical" best practice control measures to prevent or minimise (any and significant) adverse effects.	All Stakeholders					
(s23) Prevent or minimise adverse effects	Target invasive pests in accordance with catchment based management objective (Containment A - Intensive Management).						
(any and significant) to a biosecurity	• Target invasive pests listed as "Significant" within the McKinlay Shire Biosecurity plan 2019 in accordance with catchment management objective (Containment A).	All Stakeholders					
consideration.	• Implement catchment management objective (Containment A - Intensive Management) for all invasive pest plants in accordance with legislated requirements and	All Stakeholders					
consideration.	best practice management (registered herbicides, approved methods and applications, timing, cost benefit, etc.).						
	• Participate in Local Government incentive programs in collaboration with neighbours to form catchment groups, align commitments and attract funding.	All Landholders					
	Implement "reasonable and practical" measures and available services to support compliance with obligations under the Act.	All Stakeholders					
(s48) Local Government must ensure IBM	• Council to support stakeholder implementation of "reasonable and practical" (Containment A) actions through landholder incentive programs to facilitate	MSC					
is managed within its LGA, in compliance	stakeholder compliance across the LGA.						
with the Act. (GBO, restricted matter	• Implement a surveillance program (under the Biosecurity Act or Local Laws) to support powers of entry and monitor compliance among stakeholder sectors (likely	MSC					
categories and prohibited matter	carriers) carrying out high risk activities, where necessary.						
responsibilities).	Conduct an annual review to monitor and evaluate the effectiveness of Council programs (including incentive programs) and actions to support ongoing	MSC / PAG					
	improvements and stakeholder compliance under the Act.						

Pest	Catchment	Distribution	Density	Declaration Status	Biosecurity Risk	National Significance	Strategic Actions
Cacti spp (Harrisia, Cylindropuntia Opuntia and all other species)	Eyre & Diamantina	Localised	Occasional	Restricted 2,3,4,5	High	Significant	WoNS: New infestations are prevented from establishing. Priority outlier infestations are contained or eradicated.  Local Laws: A person must not introduce, propagate, breed or provide harbour to a locally declared pest.
	Urban Districts	Localised	Occasional	Restricted 3	Medium	High	<b>WoNS:</b> Protect clean areas, promote early detection of new infestations, minimise
Mesquite	Flinders & Saxby	Localised	Occasional	Restricted 3	High	High	spread and eradicate outlier infestations. Facilitate mesquite containment of core infestations and promote the adoption of best practice management.
(Prosopis pallida & Prosopis spp hybrid)	Lower Cloncurry	Localised	Occasional	Restricted 3	High	High	Local Laws: A person must not introduce, propagate, breed or provide harbour to a
	Upper Cloncurry	Localised	Occasional	Restricted 3	High	High	locally declared pest.
Parkinsonia (Parkinsonia aculeata)	Urban Districts	Localised	Occasional	Restricted 3	Medium	High	WoNS: Protect clean areas, promote early detection of new infestations and eradicate isolated and scattered infestations. Introduce biological control agents.  Local Laws: A person must not introduce, propagate, breed or provide harbour to a locally declared pest.
Parthenium	Upper Cloncurry	Localised	Occasional	Restricted 3	Significant	Significant	WoNS: Protect clean areas and establish procedures for early detection, prevent spread by high risk vectors and prevent new infestations from establishing.  Priority actions: All new outbreaks in the Southern Gulf Region are considered outliers and targeted for control, with the view of eradication. Support rapid response
(Parthenium hysterophorus)	Eyre & Diamantina	Localised	Occasional	Restricted 3	Significant	Significant	approach. Support containment of and prevention of spread to clean areas. Early detection, reporting, id and hygiene awareness and surveillance and mapping of new incursions are priority activities.  Local Laws: A person must not introduce, propagate, breed or provide harbour to a locally declared pest.

Rubber vine	Norman	Localised	Common	Restricted 3	High	High	<b>WoNS:</b> Confine Rubber vine to, and within, the containment line. Target areas at risk of spread with awareness and early detection measures. Implement active eradication programs of populations outside the containment line (i.e. Lower Cloncurry Catchment).
(Cryptostegia grandiflora)	Lower Cloncurry	Localised	Common	Restricted 3	High	Significant	Local Laws: A person must not introduce, propagate, breed or provide harbour to a locally declared pest.
Calotrope (Calotropis procera & C.gigantea)	Lower Cloncurry	Localised	Occasional	Not Declared	High	Low	Biosecurity Act 2014: All persons who deal with and reasonably ought to know, has a General Biosecurity Obligation to take all reasonable and practical measures to prevent or minimise the biosecurity risk.  Local Laws: A person must not introduce, propagate, breed or provide harbour to a locally declared pest.
Leucaena (Leucaena leucocephala) Includes all other spp & cultivars	Urban Districts	Localised	Occasional	Not Declared	Medium	Low	Biosecurity Act 2014: All persons who deal with and reasonably ought to know, has a General Biosecurity Obligation to take all reasonable and practical measures to prevent or minimise the biosecurity risk.  Industry Code of Practice: Avoid planting Leucaena near potential weed risk zones, minimise seed set in grazed stands, diminish the risk of live seed dispersal and control escaped plants from grazed stands.  Local Laws: A person must not introduce, propagate, breed or provide harbour to a locally declared pest.
Neem tree	Urban Districts	Localised	Occasional	Not Declared	Medium	Low	Biosecurity Act 2014: All persons who deal with and reasonably ought to know, has a General Biosecurity Obligation to take all reasonable and practical measures to prevent or minimise the biosecurity risk.
(Azadirachta indica)	Upper Cloncurry	Localised	Occasional	Not Declared	High	Low	Local Laws: A person must not introduce, propagate, breed or provide harbour to a locally declared pest.

# **CONTAINMENT (B) PROGRAM**

Table 19: Containment (B)

#### **Management Objective**

Containment (B) Outlier Management and Progressive Reduction - Take all reasonable and practical measures to remove scattered individuals or isolated outlier communities and contain a widespread population to a core, designated area at a property level. Progressively reduce the core, designated area to minimise spread risk (by carriers and natural processes) from a contained area or the property boundary and reduce impacts to priority assets (biosecurity considerations).

Management Obligation	Reasonable and Practical Actions	Stakeholder
	Implement "reasonable and practical" measures to ensure stakeholders are aware of pests, their risks, impacts and General Biosecurity Obligations for	All Stakeholders
	management (i.e. defined protocol, practices and actions for prevention, surveillance, reporting, monitoring, containment, best practice management and available	
s23) All persons who deal with Invasive	services).	
Biosecurity Matter, a carrier or carries	• Establish an education and awareness program targeting employees, contractors, visitors etc. to promote pest awareness, including protocol, practices and actions to	All Stakeholders
out an activity posing a biosecurity risk	facilitate compliance with general biosecurity obligations.	
has a General Biosecurity Obligation and	(See Strategic Program 6: Awareness and Education, Table 8. Example: disseminate educational materials such as Biosecurity Act (GBO) fact sheet, Restricted and	
must "reasonably ought to know".	Prohibited Matter obligations, pest alert list, pest fact sheets etc, via notice boards, social media or by other communication platforms as necessary).	
	Map invasive pest plants to define pest presence and monitor pest distribution and density.	All Landholders
	Support staff training, accreditation and licensing (i.e. Pest identification, herbicides, clean down practices, best practice management etc.).	All Stakeholders
	Implement "reasonable and practical" prevention measures to minimise the likelihood of spread by carriers or by carrying out an activity.	All Stakeholders
	Prevent the intentional transport, moving, dispersal or disposal of invasive pests and reproductive material.	All Stakeholders
	Establish clean down sites and implement clean down protocol and practices for staff, contractors and visitors (high-risk carriers).	All Stakeholders
	Consider prevention, surveillance and monitoring for high risk carriers associated with high-risk activities and likely spread triggers.	All Stakeholders
	○ High-risk pests or contaminants (i.e. P.acacia, Parthenium, GRT, Gamba, Sickle pod, Prohibited Matter etc.).	
	○ High-risk pathways (i.e. state roads, local roads, property access roads).	
	○ High-risk vectors or carriers (i.e. livestock, fodder, machinery, vehicles, tourists, hunters, or other carriers).	
	o High-risk incursion areas (i.e. roadsides, rest areas, tourist sites, stock yards, stock routes, stock feeding areas, stock water points, camp reserves etc.).	
	o High-risk activities (i.e. roadside slashing, road construction, earth works, tourism, the transport of fodder, cattle or contaminated thing).	
	o High-risk periods (i.e. post drought, flood, fire or post high-risk activity).	
(s23) Prevent or minimise the likelihood	• Implement prevention protocol into operational activities to manage spread risk (entry, establishment, spread and liability) associated with carriers and carrying out	All Stakeholders
of spread (entry and establishment) by	high-risk activities.	
carriers or carrying out an activity	<ul> <li>Use Invasive Biosecurity Matter Hygiene Declarations for carriers entering or exiting the property or shire.</li> </ul>	
(biosecurity event).	o Promote and utilise local and regional clean down sites.	
	<ul> <li>Implement property and /or site access biosecurity signage.</li> </ul>	
	<ul> <li>Conduct inspections of high-risk carriers (i.e. Contractors machinery, vehicles, livestock, fodder, visitors, hunters etc.).</li> </ul>	
	o Remove high-risk pests along high-risk roads or areas posing risk by carriers.	
	<ul> <li>Contain fodder risk during transport (tarps) and feeding (designated area).</li> </ul>	
	<ul> <li>Implement stock holding periods for potentially contaminated stock.</li> </ul>	
	Implement "reasonable and practical" prevention, surveillance and reporting measures to minimise the likelihood of spread (entry and establishment) of potentially	All Stakeholders
	new or prohibited pests.	
	• Implement prevention, surveillance and reporting protocol for new, Restricted or Prohibited Matter into general operational activities (mustering, road maintenance	All Stakeholders
	programs etc.).	
	Report and or contain suspected Prohibited Matter or potentially new invasive biosecurity matter incursions.	All Stakeholders
(s23) Prevent or minimise the likelihood	Implement "reasonable and practical" measures for preventing or minimising natural spread risk.	All Landholders
of spread (biosecurity risk) by natural	• Implement a weed free, property boundary buffer zone to contain and minimise natural spread (of all invasive pest plants listed within the McKinlay Shire Biosecurity	All Landholders
processes and adverse effects	plan 2019) from outside of the property boundary: minimum of 40m from all boundaries, including minimum 10m either side of the bed and banks of a watercourse,	
(biosecurity event) to a biosecurity	250m upstream from a property boundary.	
consideration.		

(s23) Prevent or minimise adverse effects (any and significant) to a biosecurity	Implement "reasonable and practical" best practice control measures to prevent or minimise (any and significant) adverse effects.  • Target invasive pests in accordance with catchment based management objective (Containment B - Outlier Management and Progressive Reduction).  • Target invasive pests listed as "Significant" within the McKinlay Shire Biosecurity plan 2019 in accordance with catchment management objective (Containment B).	All Stakeholders All Stakeholders All Stakeholders
consideration.	<ul> <li>Implement catchment management objective (Containment B - Outlier Management and Progressive Reduction) for all invasive pest plants in accordance with legislated requirements and best practice management (registered herbicides, approved methods and applications, timing, cost benefit, etc.).</li> </ul>	All Stakeholders
	• Participate in Local Government incentive programs in collaboration with neighbours to form catchment groups, align commitments and attract funding.	All Landholders
	Implement "reasonable and practical" measures and available services to support compliance with obligations under the Act.	All Stakeholders
(s48) Local Government must ensure IBM is managed within its LGA, in compliance	• Council to support stakeholder implementation of "reasonable and practical" (Containment B) actions through landholder incentive programs to facilitate stakeholder compliance across the LGA.	MSC
with the Act. (GBO, restricted matter categories and prohibited matter	• Implement a surveillance program (under the Biosecurity Act or Local Laws) to support powers of entry and monitor compliance among stakeholder sectors (likely carriers) carrying out high risk activities, where necessary.	MSC
responsibilities).	<ul> <li>Conduct an annual review to monitor and evaluate the effectiveness of Council programs (including incentive programs) and actions to support ongoing improvements and stakeholder compliance under the Act.</li> </ul>	MSC / PAG

Pest	Catchment	Distribution	Density	Declaration Status		National Significance	Strategic Actions
Athel pine	Urban Districts	Localised	Occasional	Restricted	Low	Medium	WoNS: Protect clean areas and prevent spread into nearby waterways.
(Tamarix aphylla)	Gradin Districts	Localisea	Cecasional	3	2011	Wicaiaiii	<b>Local Laws:</b> A person must not introduce, propagate, breed or provide harbour to a locally declared pest.
Mesquite (Prosopis pallida & Prosopis spp hybrid)	Eyre & Diamantina	Widespread	Common	Restricted 3	High	High	<b>WoNs:</b> Protect clean areas, minimise spread and eradicate outlier infestations. Facilitate mesquite containment of core infestations and promote the adoption of best practice management. <b>Local Laws:</b> A person must not introduce, propagate, breed or provide harbour to a locally declared pest.
	Norman	Widespread	Common	Restricted 3	High	High	
	Flinders & Saxby	Widespread	Common	Restricted 3	High	High	<b>WoNS:</b> Protect clean areas, eradicate isolated and scattered outlier infestations. Introduce biological
Parkinsonia (Parkinsonia aculeata)	Lower Cloncurry	Widespread	Occasional	Restricted 3	High	High	control agents.
	Upper Cloncurry	Widespread	Occasional	Restricted 3	High	High	<b>Local Laws:</b> A person must not introduce, propagate, breed or provide harbour to a locally declared pest.
	Eyre & Diamantina	Widespread	Occasional	Restricted 3	High	High	
	Urban Districts	Widespread	Occasional	Restricted 3	High	Medium	<b>WoNS:</b> Protect clean areas, minimise spread and eradicate isolated and scattered outlier infestations.
	Norman	Localised	Occasional	Restricted 3	Significant	Significant	Adopt best practice, integrated management and increase awareness of the high risk seed threat (water sources) and minimise short and long distance travel of seed stock (cattle).
Prickly acacia (Vachellia nilotica)	Lower Cloncurry	Widespread	Common	Restricted 3	Significant	Significant	National Recovery Plan for the Julia Creek Dunnart: Identifies P.acacia as a significant threat to critical habitats and significant impact to habitat suitability affecting population recovery of the Julia Creek Dunnart (Sminthopsis douglasi). Key action: Implement P.acacia control across critical habitats defined in
	Upper Cloncurry	Widespread	Common	Restricted 3	Significant	Significant	the recovery plan including Lyrian (Lower Cloncurry), Toorak, Proa (Upper Cloncurry) and Yorkshire Downs within Eyre & Diamantina catchment management area to reduce impacts and promote recovery of the Julia Creek Dunnart.
	Eyre & Diamantina	Widespread	Common	Restricted 3	Significant	Significant	Local Laws: A person must not introduce, propagate, breed or provide harbour to a locally declared pest.

Rubber vine (Cryptostegia grandiflora)	Flinders & Saxby	Localised	Common	Restricted 3	High	High	WoNS: Confine Rubber vine to, and within, the containment line. Implement active eradication and containment programs for populations outside the containment line.  Local Laws: A person must not introduce, propagate, breed or provide harbour to a locally declared pest.
Calotrope (Calotropis procera & C.gigantea)	Flinders & Saxby	Widespread	Common	Not Declared	High	Low	Biosecurity Act 2014: All persons who deal with and reasonably ought to know, has a General Biosecurity Obligation to take all reasonable and practical measures to prevent or minimise the biosecurity risk.  Local Laws:  A person must not introduce, propagate, breed or provide harbour to a locally declared pest.

# **CONTAINMENT (C) PROGRAM**

Table 20: Containment (C)

### **Management Objective**

Containment (C) Asset Protection and Impact Reduction - Take all reasonable and practical measures to contain a widespread population and establish pest free areas at a property level. Minimise spread risk (by carriers and natural processes) from a contained area or the property boundary and protect pest free areas and priority assets (biosecurity considerations).

<b>Management Obligation</b>	Reasonable and Practical Actions	Stakeholder
	Implement "reasonable and practical" measures to ensure stakeholders are aware of pests, their risks, impacts and General Biosecurity Obligations for management (i.e. defined protocol, practices and actions for prevention, surveillance, reporting, monitoring, containment, best practice management and	All Stakeholders
(s23) All persons who deal with Invasive Biosecurity Matter, a carrier or carries out an activity posing a biosecurity risk	<ul> <li>available services).</li> <li>Establish an education and awareness program targeting employees, contractors, visitors etc. to promote pest awareness, including protocol, practices and actions to facilitate compliance with general biosecurity obligations.</li> </ul>	All Stakeholders
nas a General Biosecurity Obligation and must "reasonably ought to know".	(See Strategic Program 6: Awareness and Education, Table 8. Example: disseminate educational materials such as Biosecurity Act (GBO) fact sheet, Restricted and Prohibited Matter obligations, pest alert list, pest fact sheets etc, via notice boards, social media or by other communication platforms as necessary).	
	Map invasive pest plants to define pest presence and monitor pest distribution and density.	All Landholders
	Support staff training, accreditation and licensing (i.e. Pest identification, herbicides, clean down practices, best practice management etc.).	All Stakeholders
	Implement "reasonable and practical" prevention measures to minimise the likelihood of spread by carriers or by carrying out an activity.	All Stakeholders
	Prevent the intentional transport, moving, dispersal or disposal of invasive pests and reproductive material.	All Stakeholders
	Establish clean down sites and implement clean down protocol and practices for staff, contractors and visitors (high-risk carriers).	All Stakeholders
	Consider prevention, surveillance and monitoring for high risk carriers associated with high-risk activities and likely spread triggers.	All Stakeholders
	o High-risk pests or contaminants (i.e. P.acacia, Parthenium, GRT, Gamba, Sickle pod, Prohibited Matter etc.).	
	⊙ High-risk pathways (i.e. state roads, local roads, property access roads).	
	○ High-risk vectors or carriers (i.e. livestock, fodder, machinery, vehicles, tourists, hunters, or other carriers).	
	○ High-risk incursion areas (i.e. roadsides, rest areas, tourist sites, stock yards, stock routes, stock feeding areas, stock water points, camp reserves etc.).	
	<ul> <li>High-risk activities (i.e. roadside slashing, road construction, earth works, tourism, the transport of fodder, cattle or contaminated thing).</li> </ul>	
	o High-risk periods (i.e. post drought, flood, fire or post high-risk activity).	
s23) Prevent or minimise the likelihood of spread (entry and establishment) by	Implement prevention protocol into operational activities to manage spread risk (entry, establishment, spread and liability) associated with carriers and carrying out high-risk activities.	All Stakeholders
carriers or carrying out an activity	<ul> <li>Use Invasive Biosecurity Matter Hygiene Declarations for carriers entering or exiting the property or shire.</li> </ul>	
biosecurity event).	o Promote and utilise local and regional clean down sites.	
biosecurity event).	<ul> <li>Implement property and /or site access biosecurity signage.</li> </ul>	
	<ul> <li>Conduct inspections of high-risk carriers (i.e. Contractors machinery, vehicles, livestock, fodder, visitors, hunters etc.).</li> </ul>	
	Remove high-risk pests along high-risk roads or areas posing risk by carriers.	
	<ul> <li>Contain fodder risk during transport (tarps) and feeding (designated area).</li> </ul>	
	o Implement stock holding periods for potentially contaminated stock.	
	Implement "reasonable and practical" prevention, surveillance and reporting measures to minimise the likelihood of spread (entry and establishment) of potentially new or prohibited pests.	All Stakeholders
	• Implement prevention, surveillance and reporting protocol for new, Restricted or Prohibited Matter into general operational activities (mustering, road maintenance programs etc.).	All Stakeholders
	Report and or contain suspected Prohibited Matter or potentially new invasive biosecurity matter incursions.	All Stakeholders
(s23) Prevent or minimise the likelihood	Implement "reasonable and practical" measures for preventing or minimising natural spread risk.	All Landholders
of spread (biosecurity risk) by natural processes and adverse effects (biosecurity event) to a biosecurity consideration.	• Implement a weed free, property boundary buffer zone to contain and minimise natural spread (of all invasive pest plants listed within the McKinlay Shire Biosecurity plan 2019) from outside of the property boundary: minimum of 40m from all boundaries, including minimum 10m either side of the bed and banks of a watercourse, 250m upstream from a property boundary.	All Landholders

(s23) Prevent or minimis (any and significant) to a consideration.	e adverse effects	Implement "reasonable and practical" best practice control measures to prevent or minimise (any and significant) adverse effects.  • Target invasive pests in accordance with catchment based management objective (Containment C – Asset Protection and Impact Reduction).  • Target invasive pests listed as "Significant" within the McKinlay Shire Biosecurity plan 2019 in accordance with catchment management objective (Containment C).  • Implement catchment management objective (Containment C – Asset Protection and Impact Reduction) for all invasive pest plants in accordance with legislated requirements and best practice management (registered herbicides, approved methods and applications, timing, cost benefit, etc.).  • Participate in Local Government incentive programs in collaboration with neighbours to form catchment groups, align commitments and attract funding.						
(s48) Local Government is managed within its LG. with the Act. (GBO, restr categories and prohibite responsibilities).	must ensure IBM A, in compliance icted matter d matter	onable and praction ort stakeholder in poliance across to the contraction of the contract	ical" measures a mplementation the LGA. am (under the Bi ctivities, where r pnitor and evalu-	and available server of "reasonable ar osecurity Act or L necessary. ate the effectiven	vices to support of and practical" (Con Local Laws) to sup	compliance with obligations under the Act. cainment C) actions through landholder incentive programs to facilitate cort powers of entry and monitor compliance among stakeholder sectors (likely grams (including incentive programs) and actions to support ongoing	All Stakeholders MSC MSC MSC / PAG	
Pest	Catchment	Distribution	Density	Declaration Status	Biosecurity Risk	National Significance	Strategic Actions	
							<b>WoNs:</b> Protect clean areas, minimise spread and eradicate isolated and scattered best practice, integrated management and increase awareness of the high risk se sources) and minimise short and long distance travel of seed stock (cattle).	

#### **SECTION 5: IMPLEMENTATION**

The McKinlay Shire Council acknowledge key roles and responsibilities (functions, tools and powers) listed under the *Biosecurity Act 2014* and have sought to establish the McKinlay Shire Biosecurity Plan 2019 for the effective management of Invasive Biosecurity Matter within in its Local Government Area, in compliance with the Act.

The McKinlay Shire Biosecurity Plan 2019 has been developed with the cooperative support and input from the McKinlay Shire Pest Advisory Group (PAG) and guided by the plan's integrated communication and planning framework.

The integrated communication and planning framework has facilitated stakeholders through the planning process to establish roles and responsibilities among stakeholder sectors (Section 2) and catchment based management objectives (Section 3) for the development of agreed reasonable and practical multi species pest programs and actions (Section 4).

Commitment to the management of invasive biosecurity matter among all stakeholders across the Local Government Area is a key function of McKinlay Shire Council under the Act (s48). All stakeholders (including Local Government) across the Local Government Area will be required to consider and adopt reasonable and practical stakeholder planning outcomes (actions) listed in Section 2: Strategic Programs. Stakeholders must also commit to the plan's agreed reasonable and practical programs and actions listed in Section 4: Pest Programs (or similar actions) to manage obligations effectively, in compliance with the Act.

Section 5: Implementation completes the critical link within the plans integrated planning framework and aims to facilitate adoption and commitment (implementation) to planning outcomes (Sections 2 and 4) among all obligated stakeholders across the Local government Area by means of the McKinlay Shire Council Biosecurity Action Plan (Appendix 7).

The McKinlay Shire Council Biosecurity Action Plan will spread biosecurity investment and investment risk across a Five Year Invasive Pest Plant and Animal Program and is inclusive of operational programs, on ground control programs and landholder incentive programs as illustrated below in Figure 4 McKinlay Shire Council Invasive Pest Plant and Animal Programs.

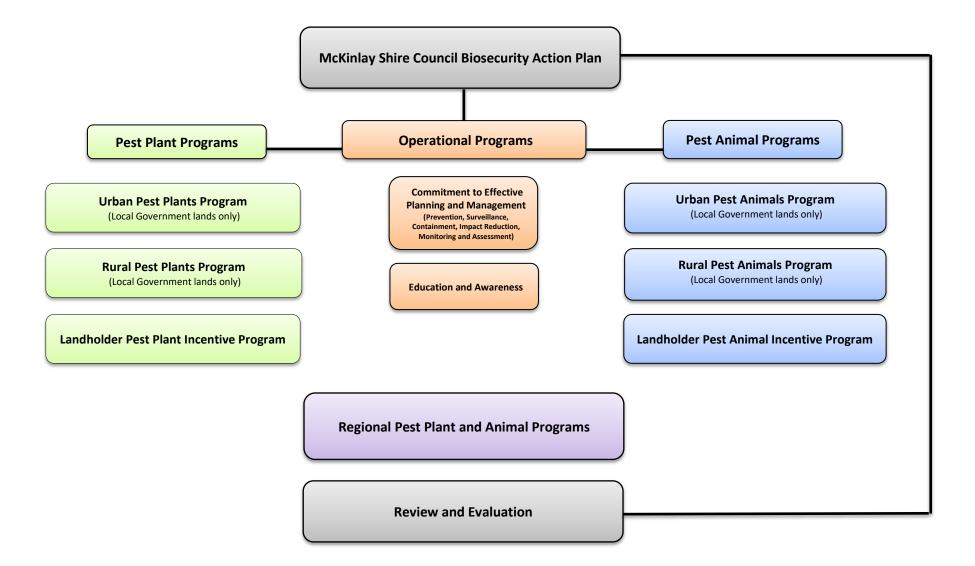
The McKinlay Shire Councils Biosecurity Action Plan - Five Year Invasive Plant and Animal Program will provide Council with the ideal framework for reviewing and directing biosecurity investments for the effective management of invasive biosecurity matter obligations listed under the *Biosecurity Act 2014* and linking overarching frameworks.

Implementation of reasonable and practical planning outcomes will be facilitated by:

- The McKinlay Shire Council Biosecurity Action Plan (Appendix 7)
- The McKinlay Shire Landholder Incentive Programs (Appendix 8)

The McKinlay Shire Council acknowledge key roles and responsibilities (functions, tools and powers) listed under the *Biosecurity Act 2014* and have sought to establish the McKinlay Shire Biosecurity Plan 2019 for the effective management of Invasive Biosecurity Matter within in its Local Government Area, in compliance with the Act.

Figure 4: McKinlay Shire Council Invasive Pest Plant and Animal Programs



### **SECTION 6: REVIEW AND EVALUATION**

The McKinlay Shire Biosecurity Plan 2019 will be in effect for a period of five years and is to be reviewed annually prior to the end of each financial year.

Implementation (Section 5) of the McKinlay Shire Biosecurity Plan, its programs and actions will be delivered through the McKinlay Shire Council Action Plan - Five Year Invasive Plant and Animal Programs (Appendix 7) which is inclusive of Landholder Invective Programs (Appendix 8).

The Five Year Programs will provide Council with the ideal framework for reviewing and directing biosecurity investments for the effective management of Local Government responsibilities under the *Biosecurity Act 2014*.

Section 6: Review and Evaluation aims to refine programs and actions identified within the action plan (where necessary) to ensure finite resources are directed at those actions which meet obligations (under the Act and linking frameworks) in a manner which achieves the greatest outcome from biosecurity investments.

The annual review and evaluation is to be complete by the McKinlay Shire Pest Advisory Group. It will aim to review the level of adoption and commitment to the action plans programs and evaluate the effectiveness of its actions.

Review and evaluate the McKinlay Shire Council Biosecurity Action Plan – Five Year Invasive Plant and Animal Programs (Appendix 7):

- Operational Programs
- Invasive Pest Plant Control Programs
- Invasive Pest Animal Control Programs
- Landholder Pest Plants Incentive Program
- Landholder Pest Animals Incentive Program

# **OPERATIONAL PROGRAMS**

Table 21: Review and Evaluation – Operational Programs

		Re			
Operational Programs	No. of Actions Incomplete	No. of Actions Partially Complete	No. of Actions Complete	No. of Performance Indicators Complete	Evaluation
Commitment to Effective Planning and Management					What actions were effective?
(Prevention, Surveillance, Containment, Impact Reduction,					What actions were not effective?
Monitoring and Assessment - Item 1)					What changes can be made?
					What actions were effective?
Education and Awareness					What actions were not effective?
(Item 2)					What changes can be made?

# **INVASIVE PEST PLANTS - CONTROL PROGRAMS**

Table 22: Review and Evaluation – Invasive Pest Plants - Control Programs

Invasive Pest Plants Control Programs	Area treated (ha)	Cost (per ha)	Remaining area to be treated (ha)	No. of Performance Indicators Complete	Evaluation
					What actions were effective?
Invasive Pest Plants Program: Urban Districts (Local Government Lands and Trustee Reserves) - (Item 3)					What actions were not effective?
(1000 0 100 0					What changes can be made?
Januarius Book Blouts Buonness Burst Dietricks					What actions were effective?
Invasive Pest Plants Program: Rural Districts (Local Government Lands and Trustee Reserves) - (Item 4)					What actions were not effective?
					What changes can be made?
					What actions were effective?
Invasive Pest Plants Program: Rural Districts – Stock Routes (All Stock Routes in the Local Government Area) - (Item 5)					What actions were not effective?
(**************************************					What changes can be made?
					What actions were effective?
Invasive Pest Plants Program: Rural Districts – Rural Roads (Local Government Road Reserves) - (Item 6)					What actions were not effective?
,, , , , , , , , , , , , , , , ,					What changes can be made?

#### **INVASIVE PEST ANIMALS - CONTROL PROGRAMS**

Table 23: Review and Evaluation – Invasive Pest Animals - Control Programs

Invasive Pest Animals Control Programs	No. of Residential Pest Incursions Reported for compliance	No. of Council Residential Pest Incursions Reported for control	No. of Residence or Pest Animal incursions Controlled	No. of Performance Indicators Complete	Number of treatments on Council residence or parks	Evaluation
Invasive Pest Animals Program: Urban Districts						What actions were effective?
(Local Government Lands, Trustee Reserves and Residential Local Law						What actions were not effective?
Compliance) - (Items 7 & 8)						What changes can be made?

### LANDHOLDER PEST PLANTS INCENTIVE PROGRAM

Table 24: Review and Evaluation – Landholder Pest Plants Incentive Program

Control Programs	No. of Urban Incentives adopted	No. of Urban incentives partially or fully Implemented	No. of Rural Agreements Signed	No. of Rural incentive programs partially or fully Implemented	Total LGA under agreement (ha & %)	Incentive Provided	Evaluation
							What actions were effective?
Landholder Invasive Pest Plants Incentive Program (Item 10)							What actions were not effective?
							What changes can be made?

#### LANDHOLDER PEST ANIMALS INCENTIVE PROGRAM

Table 25: Review and Evaluation – Landholder Pest Animals Incentive Programs

	Review (per catchment area)							
Control Programs	No. of Landholders participating and No. not participating in 1080 programs		Bait used (Pig and Dog) (kg)		% area of the Shire treated		Evaluation	
	1 <sup>st</sup>	2 <sup>nd</sup>	1 <sup>st</sup>	2 <sup>nd</sup>	1 <sup>st</sup>	2 <sup>nd</sup>		
	Round	Round	Round	Round	Round	Round		
							What actions were effective?	
					What actions were not effective?			
							What changes can be made?	
Landholder Invasive Pest Animals Incentive Program (Item 11)	Pest		No. of Scalps (or tails) Collected		No. of Scalps from non- baiters		Evaluation	
							What actions were effective?	
							What actions were not effective?	
							What changes can be made?	

# **PART C: APPENDICES**

#### APPENDIX 1: KEY FUNCTIONS, TOOLS AND POWERS UNDER THE BIOSECURITY ACT 2014

#### **KEY FUNCTIONS UNDER THE BIOSECURITY ACT 2014**

The *Biosecurity Act 2014* sets out a legal framework for the management of invasive plants and animals across the state of Queensland.

At the heart of the Biosecurity Act 2014 are the Foundational Principles:

- Shared responsibility
- Risk based decision making
- The precautionary principle

The *Biosecurity Act 2014* facilitates the adoption of foundational principles among stakeholders through a comprehensive range of functions, compliance tools and designated powers as described below.

#### The General Biosecurity Obligation (GBO)

The General Biosecurity Obligation (s23) is an overarching obligation which requires all persons who deals with biosecurity matter or a carrier, or carries out an activity that poses or likely to pose a biosecurity risk to a Biosecurity Consideration, to take all reasonable and practical measures to prevent or minimise the risk and adverse impacts to that Biosecurity Consideration.

#### **Invasive Biosecurity Matter**

Invasive plants and animals are now described as Invasive Biosecurity Matter as listed in *Schedule 1 Prohibited Matter (parts 3 and 4)* and *Schedule 2 Restricted Matter (part 2)*.

#### **Prohibited Matter**

Under the General Biosecurity Obligation, it is the responsibility of all Queenslanders, as well as interstate and overseas visitors who deal with Prohibited Matter, to be aware of and take steps to prevent all Prohibited Matter from entering the state.

The Obligations Relating to Prohibited Matter (Chapter 2, Division 2) states it must not be dealt with (s37), risks are not to be exacerbated and if found must be reported to an inspector (s36) as soon as practically possible (within 24 hrs).

The State Government is responsible for the management of Prohibited Biosecurity Matter across the state of Queensland. Local Government is only responsible for ensuring Prohibited Matter is managed in compliance with the Prohibited Matter requirements in its Local Government Area (report and manage potential risk).

#### **Restricted Matter**

All stakeholders across Queensland who deal with Restricted Invasive Biosecurity Matter listed under *Schedule 2* (part 2) of the Act, have a General Biosecurity Obligation to prevent or minimise its spread and impact. All stakeholders must take "reasonable and practical" measures appropriate to the level of risk and impact posed by Restricted Invasive Biosecurity Matter to a Biosecurity Consideration.

Restricted Matter listed under *Schedule 2 (part 2) of the Act,* is assigned one or more category numbers from 1-7, which directs management, based on its characteristics and the level of risk it poses. Unless Restricted Matter is held under permit, it must be dealt with according to the category numbers it has been assigned.

Category 1: must be reported to an inspector

Category 2: must be reported to an authorised officer

Category 3: not to be distributed or disposed

Category 4: not to be moved

Category 5: not to be kept

Category 6: not to be fed

Category 7: must be killed

Both Local Government and State Government are obligated to manage Restricted Biosecurity Matter in accordance with their General Biosecurity Obligation and assigned category number, although State Government cannot be prosecuted for noncompliance under the *Biosecurity Act 2014*.

#### **KEY FUNCTIONS OF LOCAL GOVERNMENT**

The Biosecurity Act 2014 (s48) mandates that:

(s48), Local Governments are responsible for ensuring invasive biosecurity matter is managed within its Local Government Area, in compliance with the Act (GBO).

- Invasive Biosecurity Matter includes those listed in *Schedule 1 Prohibited Matter (parts 3 and 4)* and *Schedule 2 Restricted Matter (part 2), categories 1-7.*
- Local governments are <u>not</u> responsible for the management of other *Prohibited Matter* or *Restricted Matter* listed in *Schedule 1 and Schedule 2 (Aquatic diseases, parasites and viruses), (Animal diseases, parasites and viruses), (Marine animals and plants), (Noxious fish) or (Prohibited matter affecting plants)*
- The *Biosecurity Act 2014* does not include native species, domestic animals, nuisance house pests (e.g. mice, cockroaches and mosquitos), marine pests, crop and lawn weeds or pathogens to humans, livestock and plants.

Local Government have key tools and powers under the Act for ensuring compliance with General Biosecurity Obligations, specifically relating to compliance responsibilities for Restricted Biosecurity Matter across its Local Government Area.

Local Government will have the flexibility in how the GBO will be applied to manage Invasive Biosecurity Matter, appropriate to the level of risk and impacts, under the local circumstances, within its Local Government Area.

This will be developed through Local Government biosecurity plan which should include reasonable and practical programs and actions to meet the various stakeholder obligations including operational programs (education, awareness, prevention etc.) and on ground control programs aimed at minimising risk and impact (prevention, Eradication, Containment etc.).

This can be achieved through Local Government programs and the use of incentive agreements or by making use of the various Local Government powers (Biosecurity Instruments and general powers or Local Laws) to ensure risks and impacts are managed in compliance with the Act. (See Local Government Compliance Tools and Powers below).

# (s53) Local Government must have a biosecurity plan in place for the management of Invasive Biosecurity Matter within its Local Government Area.

Biosecurity Plans provide Local Government with a mandated platform to facilitate a shared, risk-based approach (foundational principles under the Act) among all obligated stakeholders within the Local Government Area.

Biosecurity plans assist Local Governments to establish obligated roles and responsibilities including reasonable and practical actions for preventing or minimising the level of risk (entry, establishment, spread and adverse effects) posed by Invasive Biosecurity Matter among all obligated stakeholders across the Local Government Area, in compliance with the Act.

Biosecurity planning is also guided by overarching legislative frameworks to ensure a systematic approach to establishing a legally binding reference document, in accordance with mandated roles and responsibilities under the Act.

Strategic links to other overarching National, State and Local pest planning frameworks also aims to provide council (and all stakeholders) with strategic direction for allocating resources to achieve responsibilities in a manner which provides the greatest return from biosecurity investments.

KEY FUNCTIONS OF LOCAL GOVERNMENT continued.....

# (s54), A written or electronic copy of the local government biosecurity plan must be made available for inspection, free of charge, for members of the public, at the local government's public office.

To enforce General Biosecurity Obligations, stakeholders must first "reasonably ought to know" about the pest, their obligations and measures for its management. It is also important to ensure that stakeholders provide this information to their supervisors, colleagues or employees.

Local Government are required to ensure all stakeholders have access to this information and are aware of their obligations under the Act.

The McKinlay Shire Biosecurity plan will be made available to the public, free of charge either via electronically on Councils website or hard copy at Councils front office located at 29 Burke Street, Julia Creek.

Although, the McKinlay Shire Council does not rely on the availability of the plan alone to extinguish Local Government responsibilities for ensuring "reasonably ought to know". Instead the biosecurity plan includes operational education and awareness programs and actions to promote the plan, pests and responsibilities among key stakeholder groups throughout the Local Government Area to address "reasonably ought to know" obligations.

#### **Local Government Responsibilities**

Table 26: Local Government Responsibilities

#### **Local Government Responsibilities**

Create awareness, educate, advise, guide, encourage and assist regional NRM groups, industry groups, community groups, land holders and land managers in understanding their GBO, risks and best practice weed and pest animal management ("reasonably ought to know" and "reasonable and practical measures")

Inspect private property to determine the presence of invasive biosecurity matter

Develop a biosecurity plan for the effective management of invasive biosecurity matter in the Local Government Area

Make a written or electronic copy of the biosecurity plan available for inspection, free of charge, for members of the public, at the local government's public office

Ensure invasive biosecurity matter in the Local Government Area is managed in compliance with the Act, through use of incentives, agreements or biosecurity instruments

Coordinate community weed and pest animal management programs within the Local Government Area (Section 2)

Manage weeds and pest animals on lands controlled by Local Government in accordance with the act and agreed local/regional priorities as defined in Local Government Area Biosecurity Plans (Section 3 and 4)

Adopt and implement local laws for emerging pests and pests which pose a risk to the health and safety of the community

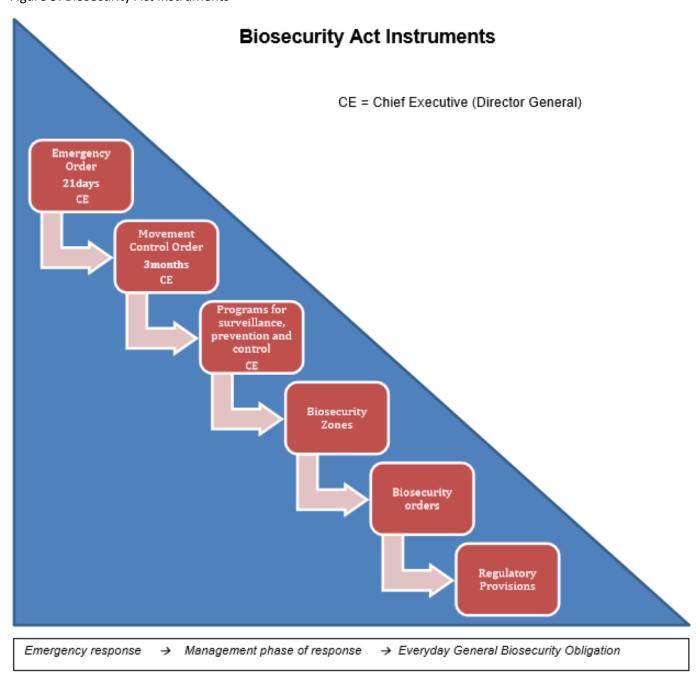
Report suspected Prohibited Matter

#### LOCAL GOVERNMENT COMPLIANCE TOOLS AND POWERS

The *Biosecurity Act 2014* provides State and Local Governments with a flexible range of Biosecurity Instruments and associated powers to support a reasonable or practical response to a biosecurity event, based on the level of risk posed by the biosecurity risk.

As the level of risk decreases, so do the relevant powers including expected investment and responsibility of state Government Figure 5.

Figure 5: Biosecurity Act Instruments



#### **Authorised Officer (General Powers)**

Under the *Biosecurity Act 2014* (s246) a Chief Executive Officer (CEO) of a Local Government may appoint an *Authorised Officer* to exercise general powers listed under Chapter 10, providing legal protocol for achieving compliance with invasive biosecurity matter programs and instruments for its Local Government Area.

An authorised officer has the capacity under their general powers to seize, dispose, recover costs, issue fines and commence prosecutions and injunctions.

#### **Biosecurity Instruments**

Under the *Biosecurity Act 2014* (s235), a Chief Executive Officer (CEO) of a Local Government may authorise a biosecurity instrument to support a reasonable or practical response to invasive biosecurity matter programs, based on the level of risk posed to a biosecurity consideration.

Biosecurity instruments available to Local Governments include:

- Surveillance Programs are directed at monitoring compliance with the Act or for confirming the presence, absence or extent of invasive biosecurity matter, including to monitor the effects of measures taken in response to a biosecurity risk.
- **Prevention and Control Programs** are directed at preventing the entry, establishment or spread of biosecurity matter in an area that poses a significant biosecurity risk. They are also for managing, reducing or eradicating any biosecurity matter in an area that could pose a significant biosecurity risk.
- Biosecurity Orders are the major compliance tool available to authorised officers, but may only be
  approved by a CEO and issued where an authorised officer reasonably believes that a person has failed, or
  may fail to fulfil their GBO to take 'all reasonable and practical measures' to mitigate a significant
  biosecurity risk, at a place. A biosecurity order can direct a person to manage biosecurity matter or a carrier
  in a particular way relevant to the circumstances of the biosecurity risk. Failure to follow the requirements
  in a Biosecurity Order without a reasonable excuse is an offence under the Act.

## **Local Government Subordinate Local Laws**

Under the *Queensland Local Government Act 2009*, a Local Government may by resolution agree to adopt a subordinate local law for the declaration of a locally emerging invasive pest either within a defined area or across its entire Local Government Area.

Under s48(3) of the *Biosecurity Act 2014*, Local Government may also pass subordinate local laws for the management of Prohibited or Restricted Matter, providing regulation does not contradict State legislation.

Enforcement of local declarations is administered under McKinlay Shire Council local laws and not through biosecurity instruments or general powers under the Act. Therefore, where pests are declared under both local and state declarations either the GBO or local laws can be applied by the Local Government, although local laws provide greater capacity for enforcement and infringements.

Under subordinate Local Law No. 3 (Community and Environment Management), a person must not introduce, propagate, breed or provide harbour to a locally declared pest.

Subordinate local law (Animal Management) also provides provisions to deal with health and safety risks posed by invasive animals within the Local Government Area. i.e. feral pigs and keeping of Dingoes in a urban district.

The plan segments urban district areas to support the specific management of urban district biosecurity risks and adverse effects to social biosecurity considerations, under local declaration and local laws.

The McKinlay Shire Biosecurity Plan 2019 includes Prohibited and Restricted Invasive Biosecurity Matter listed under the *Biosecurity Act 2014*. It also includes pests declared locally under subordinate local laws, *Queensland Local Government Act 2009* and also includes locally emerging invasive pests which are present and pose a Biosecurity Risk, although are not yet listed under the *Biosecurity Act 2014* or declared locally.

Locally emerging pests have been identified within the plan for future consideration and local declaration under the *Local Government Act 2009*.

# APPENDIX 2: NATIONAL, STATE, REGIONAL AND LOCAL PEST PLANNING FRAMEWORKS

## **Commonwealth Government Frameworks**

Table 27: Commonwealth Government frameworks

Pest Frameworks		Responsibilities	
Legislation	Environment Protection and Biodiversity Conservation Act 1999  (Department of Sustainability, Environment, Water, Population and Communities)	The EPBC Act 1999 provides a legal framework to protect and manage nationally and internationally important flora, fauna, ecological communities and heritage places—defined in the EPBC Act 1999 as matters of national environmental significance such as; world heritage, national heritage, wetlands of international importance (international treaty 'Ramsar' wetlands), nationally threatened species and ecological communities, migratory species etc.  The EPBC Act 1999 also identifies key threatening processes (pest impacts) to native species and ecological community matters of national environmental significance. These threats to nationally significant communities or areas are high priorities for all stakeholders where they exist.  The Environment Minister may decide whether to establish a threat abatement plan for a threatening process. See threat abatement plans.	
	The Biosecurity Act 2015 (replaced the Quarantine Act 1908)  (Department of Agriculture and Water Resources)	The Biosecurity Act provides a legal framework for management of the risk of pests and serious communicable diseases entering Australia, or emerging, establishing or spreading in Australia.  The Intergovernmental Agreement on Biosecurity (IGAB) is a partnership between governments to improve the national biosecurity system and minimise the impact of pests and disease on Australia's economy, environment and the community. The IGAB supports the National Environmental Biosecurity Response Agreement (NEBRA). The NEBRA sets out emergency response arrangements, including cost-sharing arrangements, for responding to biosecurity incidents that primarily impact the environment and/or social amenity and where the response is for the public good.	
	Agricultural and Veterinary Chemicals Code Act 1994  (Australian Pesticides and Medicine Authority, APVMA)	The AVCC Act 1994 makes provision for the evaluation, registration and control of agricultural and veterinary chemical products, and for related matters, for the purposes of the Agricultural and Veterinary Chemicals including herbicides and vertebrate pesticides such as 1080 and strychnine.  It aims to protect the health and safety of human beings, animals and the environment, for the well-being of society through regulating agricultural and veterinary chemical products.	
	Biological Control Act 1984	The BC Act 1984 makes provision for the biological control of pests in Queensland, and for related purposes. It is generally acknowledged that in the interests of the Australian economy and for the general protection of the Australian environment, it is necessary to implement a scheme for biological control of pests in uniform legislation throughout Australia.	

Table 27: Commonwealth Government frameworks continued

Pest Frameworks		Responsibilities	
	Australian Biodiversity and Conservation Strategy 2010-2030	The AB&CS recognises invasive species as a key threat to biodiversity and identifies priorities for management. This Strategy functions as a policy 'umbrella' over other more specific national frameworks, such as the Australian Weeds Strategy and Australian Pest Animal Strategy.	
	The Australian Weeds Strategy 2017 – 2027	The AWS provides a framework to establish consistent guidance for all parties, and identifies priorities for weed management across the nation with the aim of minimising the impact of weeds on Australia's environmental, economic and social assets. It is guided by the <i>EPBC Act 1999</i> , IGAB and AB&CS.	
		It sets the direction for national weed management, including principles that can be applied by everyone, and provide guidance for individual organisations and property owners, and encourage them to work together to improve the way weeds are managed.	
Strategies	Weeds Of National Significance Strategies	Thirty two Weeds of National Significance (WoNS) have been agreed by Australian governments based on an assessment process that prioritised these weeds based on their invasiveness, potential for spread and environmental, social and economic impacts. These strategies are often used to direct funding as they define priority areas and management objectives to establish consistent direction and provide guidance for organisations and property owners.	
St	Australian Pest Animal Strategy 2017-2027	The APAS provides a framework to establish consistent guidance to national pest animal management with the aim of preventing establishment and minimising risks and impacts on Australia's environmental, economic and social assets. It is guided by the <i>EPBC Act 1999</i> , IGAB and AB&CS.	
	National Threat Abatement Plans	Threat abatement plans establish a national framework to guide and coordinate Australia's response to key threatening processes registered under the <i>Environment Protection and Biodiversity Conservation Act 1999</i> (EPBC Act).	
		The plans are often used to direct funding as they identify research, management and other actions needed to ensure the long-term survival of native species and ecological communities affected by key threatening processes.	
	Northern Australia Quarantine Strategy (NAQS) (Department of Agriculture and Water Resources, Biosecurity)	The Northern Australia Quarantine Strategy (NAQS) supports the Commonwealth <i>Biosecurity Act 2014</i> and IGAB responsibilities and to provide an early warning system for exotic pests, weed and disease detections across northern Australia and to help address unique biosecurity risks facing the region.	
Guidelines	National Codes of Practice and Standard Operating Procedures	Codes of Practice (COP) and Standard Operating Procedures (SOPs) define approved, uniform techniques intended for anyone engaged in pest management, from land managers through to pest control officers and researchers. They have been produced through extensive consultation with stakeholders throughout Australia including government and non-government organisations, animal welfare groups and technical specialists to address community expectations and regulatory requirements.  Pests grown or bred under permit often have a code of practice for its management.	
		All pest animals have SOPs for humane and best practice control.	

# **Queensland Government Frameworks**

Table 28: Queensland Government frameworks

Pest Frameworks		Responsibilities	
	Biosecurity Act 2014	The <i>Biosecurity Act 2014</i> establishes a legislative framework for the management of weeds, pest animals throughout Queensland. The act trusts councils with responsibility for the development of a biosecurity plan for their local government area, to bring together all sectors of the community and provide for the integrated management of pest plants and animals.	
	Environmental Protection Act 1994	The <i>EP Act 1994</i> protects our environment with a focus on ecologically sustainable development. It creates a general duty for all people, companies and government bodies to take all reasonable and practicable steps to avoid harm to the environment.  Under the <i>EP Act 1994</i> , it is an offence to cause harm to the environment. It is also an offence to not notify authorities if you're doing an activity and become aware that it is causing environmental harm. The release of contaminants should be in accordance with the label when undertaking pest activities.	
	Nature Conservation Act 1992	The NC Act 1992 is consistent with commonwealth legislation (i.e. EP Act 1994) and provides for the legislative protection of Queensland's threatened biota. It provides for biota to be declared presumed extinct, endangered, vulnerable, rare or common.  Under the Nature Conservation Act 2014, the dingo is defined as both 'wildlife' and 'native wildlife' and is a natural resource within certain protected areas (e.g. national parks).	
Legislation	Health Act 1937 and Health (Drugs and Poisons) Regulation 1996	The Health Act 1937 provides guiding legislation and protocols. The Health (Drugs and Poisons) Regulation 1996 provides legislative standards and controls in order to minimise the risks associated with scheduled medicines and scheduled poisons in Queensland such as strychnine and 1080. Qld health issue authority for safe use of 1080 and strychnine to approved persons under this regulation.	
Leg	Agricultural Chemicals Distribution and Control Act 1966 and Agricultural Chemicals Distribution Control Regulation 1998	The ACD&C Act and Regulation 1998 regulates the distribution (spraying, spreading and dispersing) of agricultural chemicals from aircraft and from ground equipment, and for other purposes. The Act and Regulation ensures licensed operators use pesticides and to keep records.	
	Animal Care and Protection Act 2001	The AC&PC Act 2001 promotes the responsible care and use of animals. It places a legal duty of care on people in charge of animals to meet those animals' needs in an appropriate way. It ensures seized or trapped pest animals are not subject to unnecessary stress and where possibly practical, have appropriate food, shelter and water. The Act sets out a general offence of cruelty, it also sets out a range of other offences, including duty of care breaches, use of baits or harmful substances and noncompliance with compulsory codes.	
	Vegetation Management Act 1999	The VM Act 1999 regulates the clearing and management of native vegetation for the control of weeds. Impacts on vegetation for weed control measures or applications may require a permit.	
	Forestry Act 1959	The Forestry Act 1959 establishes a state controlled reserve network and requires presence and spread of invasive biosecurity matter within state reserves to be managed in accordance with agreed, local priorities during management.	
		Although under the <i>Forestry Act 1959</i> , the dingo is protected as a 'forest product' within State forests.	

Table 28: Queensland Government frameworks continued

Pest Frameworks		Responsibilities
Legislation	Water Act 2000	The Water Act 2000 deals with the allocation and use of water as a 'resource' in Queensland. The quality of water (e.g. pollution) is dealt with under the Environmental Protection Act 1994 (Qld).  The Water Act 2000 declares the land comprising the bed and banks of a non-tidal boundary watercourse or lake to be the property of the State.  This Act specifically provides protection against impacts of management activities in watercourses including disturbances that may adversally effect the stability of had and
	Transport Infrastructure Act 1994	watercourses including disturbances that may adversely affect the stability of bed and banks of streams and lakes, for example, the clearing of native vegetation, excavation, and placement of fill.  The <i>Transport Infrastructure Act 1994</i> establishes a state controlled road reserve network and requires presence and spread of invasive biosecurity matter along state road reserves to be managed in accordance with agreed, local priorities.
	Land Title Act 1994 (QId)	The Land Title Act 1994 defines land use titles and ensures sustainable use and development of State owned land, appropriate land evaluation and protection of environmental and cultural features. It is important to understand regulations over land titles with regarding to clearing weeds / vegetation or altering land.
	The Queensland Biosecurity Strategy 2017- 2022	The Queensland Biosecurity Strategy 2017-2022 sets the vision for the management of biosecurity across Queensland and is consistent with the Intergovernmental Agreement on Biosecurity (IGAB).  It establishes cooperative goals, principles and strategic themes for preventing entry and managing exotic pests and diseases contributing to the reputation of safe and high quality trade which protects Queensland's ecosystems and our way of life.
Strategies	Queensland Invasive Plants and Animals Strategy 2019–2024	The purpose of this strategy is to establish a statewide strategic planning framework that will address the impacts of invasive plants and animals currently within Queensland and to reduce the incidence of new exotic species entering Queensland.
	Pest Specific Strategies	Pest specific strategies provide a guiding management framework for the effective management of risks and adverse effects i.e. Queensland Wild Dog Strategy 2011-2016, Feral Deer Management Strategy 2013-18
	Biosecurity Programs	State Government are responsible for the management of Prohibited Matter. There are various, current State Government biosecurity programs which target Prohibited Matter pests and diseases such as tropical weeds and tramp ants.
Plans, Policy and Guidelines	State Agency Pest Plans and Policy	These are plans that assist in the management of invasive biosecurity matter on state-controlled land (Road reserves, National Parks, crown land etc). These plans are consistent with agreed priorities within Local Government Biosecurity Plans and provide the basis for the development of locally or regionally relevant state agency implementation plans.
	Pest Fact Sheets, Risk Assessments and Best Practice Manuals	Pest Fact Sheets, Risk Assessments and Management Guides have been established by the state in collaboration with industry and tertiary organisations to provide advice on pest biology and distribution and also define registered and best practice control methods aligned with relevant industry research and regulations such as the Agricultural Chemicals Distribution Control Regulation 1998, Health (Drugs and Poisons) Regulation 1996 and the Animal Care and Protection Act 2001 among others.

## **Local Government Frameworks**

Table 29: Local Government frameworks

Pest Frameworks		Responsibilities	
Plans, Policy and Guidelines	Corporate plans	These plans are required under the <i>Local Government Act 2009</i> . These plans state the local government's vision for the community, objectives, means to achieve these objectives, and how council evaluates success.	
	Planning Scheme	Planning schemes are prepared and implemented under the <i>Sustainable Planning Act 2009</i> . Planning schemes outline development and environmental outcomes, allocate land for different uses including geographical areas of responsibility among local laws and authorised officers under the <i>Biosecurity Act 2014</i> .	
	Biosecurity Plans	Local government are required to develop biosecurity plans under the <i>Biosecurity Act 2014</i> for the effective and efficient management of the risks and impacts (to biosecurity considerations), posed by invasive biosecurity matter within the McKinlay Shire Local Government Area.	
Pla	Local Laws	A local law is made by Council in accordance with the Local Government Act 2009.  Council can make local laws in response to particular issues in its Local Government Area, and to ensure the good rule and government of its area.  Subordinate Local Law No. 3 (Community and Environment Management) provides for the management of invasive plants and animals in its local government area, whether or not they are a prohibited or restricted matter. Under Local Law 3, a person must not introduce, propagate or breed or harbour to a locally declared local pest.	

## **NRM Frameworks**

Table 30: NRM frameworks

	Pest Frameworks	Responsibilities	
Management (NRM) Plans cat		These plans integrate and plan for management of all aspects of NRM within a catchment, including pest management issues.	
Plans, Policy and	Regional Pest Management Plans	These are non-statutory plans prepared by NRM groups to provide a communication forum, standardise activities and enable the sharing of resources. They target agreed biosecurity priorities within Local Government biosecurity plans, particularly those which pose a significant threat to biodiversity priorities set out in commonwealth and state frameworks.	

# **Land Management Frameworks**

Table 31: Land Management Frameworks

Pest Frameworks		Responsibilities
Policy and delines	On Farm Biosecurity Plans	On Farm Biosecurity Plans are now a prerequisite to access interstate and overseas markets. These plans require focus on actions to manage risk and adverse impacts posed by invasive biosecurity matter consistent with the <i>Biosecurity Act 2014</i> .
Plans, Gui	Property Pest Management Plans	These plans provide a tool for planning, management and monitoring risk and impacts posed by invasive pests.

# **APPENDIX 3: STAKEHOLDERS AND RESPONSIBILITIES**

Table 32: Stakeholders and Responsibilities

Stakeholder Sector	Stakeholders	Pest Management Responsibilities
Australian	Department of Agriculture and Water Resources; Biosecurity	Provides the overarching framework for weed and pest animal management in Australia to prevent, respond to and recover from exotic pests and diseases that threaten the economy and environment.
Government	Department of Sustainability, Environment, Water,	Coordinates, facilitates and promotes national weed and pest animal management policies and programs.
	Population and Communities	Provides leadership and coordination for emergency responses to exotic weeds and pest animals of national significance.
	Department of Assistations	Develop and implement weed and pest animal management policy through legislation, research and extension programs.
Queensland Government	Department of Agriculture and Fisheries; Biosecurity Queensland	Coordinate state responses for prohibited biosecurity matter.
	·	Guide, encourage and assist local governments, regional NRM groups, landholders and land managers in weed and pest animal management.
Other Queensland	Department of Transport and Main Roads, Queensland Rail, Department of Natural Resources and Mines Queensland Parks and Wildlife Service Ergon Energy	Manage weeds and pest animals on state-managed land and waterways in accordance with agreed local/regional priorities as defined in the Local Government Biosecurity Plan (Sections 2 to 4) and departmental policy.
Government Agencies		Participate in Local Government Area pest management programs in conjunction with neighbours and local governments.
		Report suspected Prohibited Matter.

Table 32: Stakeholders and Responsibilities continued

Stakeholder Sector	Stakeholders	Responsibilities In Pest Management
Local Government	McKinlay Shire Council	Create awareness, educate, advise, guide, encourage and assist regional NRM groups, industry groups, community groups, landholders and land managers in understanding their GBO, risks and best practice weed and pest animal management ("reasonably ought to know" and "reasonable and practical measures" for level of risk and impact).  Inspect private property to determine the presence of invasive biosecurity matter.  Develop a biosecurity plan for the effective management of invasive biosecurity matter in the Local Government Area.  Make a written or electronic copy of the biosecurity plan available for inspection, free of charge, for members of the public, at the local government's public office.  Ensure invasive biosecurity matter in the LGA is managed in compliance with the Act, through use of incentives, agreements or biosecurity instruments.  Coordinate community weed and pest animal management programs within the Local Government Area.  Manage weeds and pest animals on land controlled by local government in accordance with the Act and agreed local/regional priorities as defined in Local Government Biosecurity Plans (Sections 3 and 4).  Adopt and implement local laws for emerging pests and pests which pose a risk to the health and safety of the community.  Report suspected Prohibited Matter.
Land Managers	All public and private landholders	Manage restricted invasive biosecurity matter on land under their responsibility, in compliance with the act and the Local Government Biosecurity Plan (Sections 2 to 4).  Use best practice management applications in line with the Local Government Biosecurity Plan, relevant legislation, policy, guidelines and codes of practice.  Development and use of property pest plans or On Farm Biosecurity Plans.  Report suspected Prohibited Matter.

Table 32: Stakeholders and Responsibilities continued

Stakeholder Sector	Stakeholders	Responsibilities In Pest Management
Community Groups	Rodeo, pony club, fishing club, indigenous corporations, bird watchers,	Promote awareness of weed and pest animal issues within the wider community.
	fossickers etc.	Report suspected Prohibited Matter.
Industry Groups	Mining industry Agricultural industry Transport industry	Promote and facilitate weed and pest animal management on agreed local/regional priorities.
Organisations	i.e. Gulf Cattleman's, Agforce, MLA, Mining etc.	Identify and fund research priorities to enable continued improvement in the management of weeds and pest animals.
Small Business	Tourism, Construction, pest contractors	Follow best practice for weed and pest animal management on lands, with carriers or when carrying out an activity, in line with restricted matter General Biosecurity Obligations, the Local Government Biosecurity Plan, policy, guidelines and codes of practice.
		Report suspected Prohibited Matter.
	Desert Channels Queensland Southern Gulf NRM	Develop and implement regional and catchment-based NRM pest management plans.
		Work with landholders and government to promote and facilitate effective, regional weed and pest animal management programs for agreed local/regional priorities.
NRM Groups		Identify and fund research priorities to enable continued improvement in the management of weeds and pest animals.
		Assist with data collection and information exchange.
		Report suspected Prohibited Matter.
Tertiary and	Queensland Herbarium Invasive Animals CRC Biosecurity research centres	Undertake research on weeds and pest animals.
Other Education Research Facilities		Train and educate people in best practice in the identification and management of weeds and pest animals.
MSC Pest Advisory Group	Stakeholder Sector Representatives	The McKinlay Shire pest advisory group will assist with development, promote adoption and monitor the implementation of this plan.
		Inform McKinlay Shire Council on pest related matters.

# APPENDIX 4: INVASIVE PLANTS AND ANIMALS LISTED UNDER THE *BIOSECURITY ACT*2014

## **PROHIBITED INVASIVE BIOSECURITY MATTER - INVASIVE ANIMALS**

Table 33: Prohibited Invasive Biosecurity Matter – Invasive Animals (Schedule 1, Part 4)

Prohibited Invasive Animals
(All amphibians, mammals & reptiles <u>other than</u> the following, amphibians, mammals & reptiles that are restricted matter)
Amphibians, mammals & reptiles indigenous to Australia, incl marine mammals of the orders Cetacea, Pinnipedia &
Sirenia
Alpaca (Lama pacos)
Asian house gecko (Hemidactylus frenatus)
Axolotl (Ambystoma mexicanum)
Bison or American buffalo (Bison bison)
Black rat (Rattus rattus)
Camel (Camelus dromedarius)
Cane toad (Rhinella marina syn. Bufo marinus)
Cat (Felis catus and Prionailurus bengalensis x Felis catus)
Cattle (Bos spp.)
Chital deer (Axis axis)
Dog (Canis lupus familiaris)
Donkey (Equus asinus)
European hare (Lepus europaeus)
Fallow deer (Dama dama)
Goat (Capra hircus)
Guanicoe (Lama guanicoe)
Guinea pig (Cavia porcellus)
Horse (Equus caballus)
House mouse (Mus musculus)
Llama (Lama glama)
Mule (Equus caballus x Equus asinus)
Pig (Sus scrofa)
Red deer (Cervus elaphus)
Rusa deer (Rusa timorensis syn. Cervus timorensis)
Sewer rat (Rattus norvegicus)
Sheep (Ovis aries)
Water buffalo (Bubalus bubalis)

## **RESTRICTED INVASIVE BIOSECURITY MATTER – INVASIVE ANIMALS**

Table 34: Restricted Invasive Biosecurity Matter – Invasive Animals (Schedule 2, Part 2)

Restricted Invasive Animals	Category
Barbary sheep (Ammotragus Iervia)	2,3,4,5,6
Blackbuck antelope (Antilope cervicapra)	2,3,4,5,6
Cat (Felis catus and Prionailurus bengalensis x Felis catus), other than a domestic cat	3,4,6
Dingo (Canis lupus dingo)	3,4,5,6
Dog (Canis lupus familiaris), other than a domestic dog	3,4,6
European fox (Vulpes vulpes)	3,4,5,6
European rabbit (Oryctolagus cuniculus)	3,4,5,6
Feral chital (axis) deer (Axis axis)	3,4,6
Feral fallow deer ( <i>Dama dama</i> )	3,4,6
Feral goat (Capra hircus)	3,4,6
Feral pig (Sus scrofa)	3,4,6
Feral red deer (Cervus elaphus)	3,4,6
Hog deer (Axis porcinus)	2,3,4,5,6
Red-eared slider turtle ( <i>Trachemys scripta elegans</i> )	2,3,4,5,6
Feral rusa deer (Rusa timorensis, syn. Cervus timorensis)	3,4,6
Sambar deer (Rusa unicolor, syn. Cervus unicolor)	2,3,4,5,6
Tramp ants Yellow crazy ant (Anoplolepis gracilipes)	3

#### PROHIBITED INVASIVE BIOSECURITY MATTER - INVASIVE PLANTS

Table 35: Prohibited Invasive Biosecurity Matter - Invasive Plants (Schedule 1, Part 3)

#### **Prohibited Invasive Plants**

Acacias non-indigenous to Australia (*Acaciella* spp., *Mariosousa* spp., *Senegalia* spp. and *Vachellia* spp. other than *Vachellia nilotica*, *Vachellia farnesiana*)

Anchored water hyacinth (Eichhornia azurea)

Annual thunbergia (Thunbergia annua)

Bitterweed (Helenium amarum)

Candleberry myrtle (Morella faya)

Cholla cactus (*Cylindropuntia* spp. and hybrids other than *C. Fulgida*, *C. imbricata*, *C. prolifera*, *C. rosea*, *C. spinosior* and *C. tunicata*)

Christ's thorn (Ziziphus spina-christi)

Eurasian water milfoil (Myriophyllum spicatum)

Fanworts (Cabomba spp. other than C. caroliniana)

Floating water chestnuts (*Trapa* spp.)

Harrisia cactus Harrisia spp. syn. Eriocereus spp. other than

(H. martinii, H. tortuosa and H. pomanensis syn. Cereus pomanensis)

Honey locust (Gleditsia spp. other than G. triacanthos)

Horsetails (Equisetum spp.)

Kochia (Bassia scoparia syn. Kochia scoparia)

Lagarosiphon (Lagarosiphon major)

Mesquites all Prosopis spp. and hybrids other than (P. glandulosa, P. pallida and P. velutina)

Mexican bean tree all Cecropia spp. other than (C. pachystachya, C. palmata and C. peltata)

Miconia spp. other than (M. calvescens, M. cionotricha, M. nervosa and M. racemosa)

Mikania (Mikania spp. other than M. micrantha)

Peruvian primrose bush (Ludwigia peruviana)

Prickly pear Opuntia spp. other than

O. aurantiaca, O. elata, O. ficus-indica, O. microdasys, O. monacantha, O. stricta, O. streptacantha & O. tomentosa)

Red sesbania (Sesbania punicea)

Salvinias (Salvinia spp. other than S. molesta)

Serrated tussock (Nassella trichotoma)

Siam weed (Chromolaena spp. other than C. odorata and C. squalida)

Spiked pepper (Piper aduncum)

Tropical soda apple (Solanum viarum)

Water soldiers (Stratiotes aloides)

Witch weeds (Striga spp. other than native species)

# **RESTRICTED INVASIVE BIOSECURITY MATTER – INVASIVE PLANTS**

Table 36: Restricted Invasive Biosecurity Matter – Invasive Plants (Schedule 2, Part 2)

Restricted Invasive Plants	Category
African boxthorn (Lycium ferocissimum)	3
African fountain grass (Cenchrus setaceum)	3
African tulip tree (Spathodea campanulata)	3
Alligator weed (Alternanthera philoxeroides)	3
Annual ragweed (Ambrosia artemisiifolia)	3
Asparagus fern (Asparagus aethiopicus, A. africanus, A. plumosus and A.scandens)	3
Athel pine (Tamarix aphylla)	3
Badhara bush ( <i>Gmelina elliptica</i> )	3
Balloon vine (Cardiospermum grandiflorum)	3
Belly-ache bush (Jatropha gossypiifolia and hybrids)	3
Bitou bush (Chrysanthemoides monilifera ssp. rotundifolia)	2,3,4,5
Blackberry (Rubus anglocandicans, Rubus fruticosus aggregate)	3
Boneseed (Chrysanthemoides monilifera ssp. monilifera)	2,3,4,5
Bridal creeper (Asparagus asparagoides)	2,3,4,5
Bridal veil (Asparagus declinatus)	3
Broad-leaved pepper tree (Schinus terebinthifolius)	3
Cabomba (Cabomba caroliniana)	3
Camphor laurel (Cinnamomum camphora)	3
Candyleaf (Stevia ovata)	3
Cane cactus (Austrocylindropuntia cylindrica)	3
Cat's claw creeper (Dolichandra unguis-cati)	3
Chilean needle grass (Nassella neesiana)	3
Chinee apple (Ziziphus mauritiana)	3
Chinese celtis (Celtis sinensis)	3
Cholla cacti with the following names—	
Coral cactus (Cylindropuntia fulgida)	3
• Devil's rope pear (C. imbricata)	3
Hudson pear (Cylindropuntia rosea and C. tunicata)	2,3,4,5
Jumping cholla (C. prolifera)	2,3,4,5
• Snake cactus (C. spinosior)	3
Dutchman's pipe (Aristolochia spp. other than native species)	3
Elephant ear vine (Argyreia nervosa)	3
Eve's pin cactus (Austrocylindropuntia subulata)	3
Fireweed (Senecio madagascariensis)	3
Flax-leaf broom ( <i>Genista linifolia</i> )	3
Gamba grass (Andropogon gayanus)	3
Giant sensitive plant (Mimosa diplotricha var. diplotricha)	3
Gorse (Ulex europaeus)	3
Groundsel bush (Baccharis halimifolia)	3

Table 36: Restricted Invasive Biosecurity Matter – Invasive Plants (Schedule 2, Part 2) continued

Restricted Invasive Plants	Category
Harrisia cactus (Harrisia martinii, H. tortuosa and H. pomanensis syn. Cereus pomanensis)	3
Harungana (Harungana madagascariensis)	3
Honey locust (Gleditsia triacanthos including cultivars and varieties)	3
Hygrophila (Hygrophila costata)	3
Hymenachne or olive hymenachne (Hymenachne amplexicaulis and hybrids)	3
Koster's curse (Clidemia hirta)	2,3,4,5
Kudzu ( <i>Pueraria montana</i> var. <i>lobata</i> syn. <i>P. lobata</i> , <i>P. triloba</i> other than in the Torres Strait islands)	3
Lantanas—	
Creeping lantana (Lantana montevidensis)	3
• Lantana, common lantana ( <i>Lantana camara</i> )	3
Limnocharis, yellow burrhead ( <i>Limnocharis flava</i> )	2,3,4,5
Madeira vine (Anredera cordifolia)	3
Madras thorn (Pithecellobium dulce)	2,3,4,5
Mesquites—	
Honey mesquite ( <i>Prosopis glandulosa</i> )	3
Mesquite or algarroba ( <i>Prosopis pallida</i> )	3
Quilpie mesquite ( <i>Prosopis velutina</i> )	3
Mexican bean tree (Cecropia pachystachya, C. palmata and C. peltata)	2,3,4,5
Mexican feather grass (Nassella tenuissima)	2,3,4,5
Miconia with the following names—	
Miconia calvescens	2,3,4,5
• M. cionotricha	2,3,4,5
• M. nervosa	2,3,4,5
• M. racemosa	2,3,4,5
Mikania vine ( <i>Mikania micrantha</i> )	2,3,4,5
Mimosa pigra (Mimosa pigra)	2,3,4,5
Montpellier broom (Genista monspessulana)	3
Mother of millions (Bryophyllum delagoense syn. B. tubiflorum, Kalanchoe delagoensis)	3
Mother of millions hybrid ( <i>Bryophyllum</i> x <i>houghtonii</i> )	3
Ornamental gingers—	
Kahili ginger ( <i>Hedychium gardnerianum</i> )	3
White ginger (H. coronarium)	3
• Yellow ginger ( <i>H. flavescens</i> )	3
Parkinsonia ( <i>Parkinsonia aculeata</i> )	3
Parthenium (Parthenium hysterophorus)	3
Pond apple (Annona glabra)	3
Prickly acacia (Vachellia nilotica)	3
Prickly pears—	
Bunny ears ( <i>Opuntia microdasys</i> )	2,3,4,5
• Common pest pear, spiny pest pear (O. stricta syn. O. inermis)	3
• Drooping tree pear (O. monacantha syn. O. vulgaris)	3
• Prickly pear (O. elata)	2,3,4,5
• Tiger pear (O. aurantiaca)	3
Velvety tree pear (O. tomentosa)	3
Westwood pear (O. streptacantha)	3

Table 36: Restricted Invasive Biosecurity Matter – Invasive Plants (Schedule 2, Part 2) continued

Restricted Invasive Plants	Category
Privets—	
Broad-leaf privet, tree privet (Ligustrum lucidum)	3
Small-leaf privet, Chinese privet (L. sinense)	3
Rat's tail grasses—	
American rat's tail grass (Sporobolus jacquemontii)	3
Giant parramatta grass (S. fertilis)	3
Giant rat's tail grass (S. pyramidalis and S. natalensis)	3
Rubber vines—	
Ornamental rubber vine (Cryptostegia madagascariensis)	3
• Rubber vine ( <i>C. grandiflora</i> )	3
Sagittaria (Sagittaria platyphylla)	3
Salvinia (Salvinia molesta)	3
Scotch broom (Cytisus scoparius)	3
Senegal tea (Gymnocoronis spilanthoides)	3
Siam weed with the following names—	
Chromolaena odorata	3
• C. squalida	3
Sicklepods—	
• Foetid cassia (Senna tora)	3
• Hairy cassia (S. hirsuta)	3
• Sicklepod (S. obtusifolia)	3
Silver-leaf nightshade (Solanum elaeagnifolium)	3
Singapore daisy (Sphagneticola trilobata syn. Wedelia trilobata)	3
Telegraph weed (Heterotheca grandiflora)	3
Thunbergia (Thunbergia grandiflora syn. T. laurifolia)	3
Tobacco weed (Elephantopus mollis)	3
Water hyacinth (Eichhornia crassipes)	3
Water lettuce (Pistia stratiotes)	3
Water mimosa (Neptunia oleracea and N. Plena)	2,3,4,5
Willows (all Salix spp. other than S. babylonica, S. x calodendron and S. x reichardtii)	3
Yellow bells (Tecoma stans)	3
Yellow oleander, Captain Cook tree (Cascabela thevetia syn. Thevetia peruviana)	3

## APPENDIX 5: CATCHMENT BASED INVASIVE PLANTS AND ANIMALS OF THE MCKINLAY SHIRE LOCAL GOVERNMENT AREA

Table 37: Invasive Pest Animals of the McKinlay Shire Local Government Area

Invasive Biosecurity Matter	Distribution	Density	Biosecurity Risk	Biosecurity Act 2014 and Local law Declaration Status	Restricted Matter Category	National Significance	Management Objective
Urban Districts							
European Rabbit (Oryctolagus cuniculus)	Localised	Occasional	High	Restricted	3,4,5,6	High	Containment A
Feral Cat (Felis catus), other than a domestic cat	Widespread	Occasional	Medium	Restricted	3,4,6	Medium	Containment C
Feral Pig (Sus scrofa)	Localised	Occasional	High	Restricted	3,4,6	Medium	Containment A
Singapore Ant (Monomorium destructor)	Widespread	Common	Significant	Not Declared	NA	Low	Containment C
Wild Dog (Canis lupus familiaris) other than a domestic dog	Localised	Occasional	High	Restricted	3,4,6	High	Containment A
Norman							
Feral Cat (Felis catus), other than a domestic cat	Widespread	Occasional	High	Restricted	3,4,6	Medium	Containment C
Feral Chital Deer (Axis axis)	Localised	Occasional	High	Restricted	3,4,6	Low	Containment B
Feral Pig (Sus scrofa)	Widespread	Common	High	Restricted	3,4,6	Medium	Containment C
Wild Dog (Canis lupus familiaris) other than a domestic dog	Widespread	Common	Significant	Restricted	3,4,6	Significant	Containment C
Flinders and Saxby							
European Rabbit (Oryctolagus cuniculus)	Localised	Occasional	High	Restricted	3,4,5,6	High	Containment A
Feral Cat (Felis catus), other than a domestic cat	Widespread	Occasional	High	Restricted	3,4,6	High	Containment C
Feral Chital Deer (Axis axis)	Localised	Occasional	High	Restricted	3,4,6	Low	Containment B
Feral Pig (Sus scrofa)	Widespread	Common	High	Restricted	3,4,6	Medium	Containment C
Wild Dog (Canis lupus familiaris) other than a domestic dog	Widespread	Common	Significant	Restricted	3,4,6	Significant	Containment C

Table 37: Invasive Pest Animals of the McKinlay Shire Local Government Area continued

Invasive Biosecurity Matter	Distribution	Density	Biosecurity Risk	Biosecurity Act 2014 and Local law Declaration Status	Restricted Matter Category	National Significance	Management Objective
Lower Cloncurry							
European Rabbit (Oryctolagus cuniculus)	Localised	Occasional	High	Restricted	3,4,5,6	High	Containment A
Feral Cat (Felis catus), other than a domestic cat	Widespread	Occasional	Significant	Restricted	3,4,6	Significant	Containment C
Feral Pig (Sus scrofa)	Widespread	Common	High	Restricted	3,4,6	Medium	Containment C
Wild Dog (Canis lupus familiaris) other than a domestic dog	Widespread	Common	Significant	Restricted	3,4,6	Significant	Containment C
Upper Cloncurry							
European Rabbit (Oryctolagus cuniculus)	Localised	Occasional	High	Restricted	3,4,5,6	High	Containment A
Feral Cat (Felis catus), other than a domestic cat	Widespread	Occasional	Significant	Restricted	3,4,6	Significant	Containment C
Feral Pig (Sus scrofa)	Widespread	Common	High	Restricted	3,4,6	Medium	Containment C
Wild Dog (Canis lupus familiaris) other than a domestic dog	Widespread	Common	Significant	Restricted	3,4,6	Significant	Containment C
Eyre and Diamantina							
European fox (Vulpes vulpes)	Localised	Occasional	Significant	Restricted	3,4,5,6	Significant	Containment A
European Rabbit ( <i>Oryctolagus cuniculus</i> )	Localised	Occasional	High	Restricted	3,4,5,6	High	Containment A
Feral Cat (Felis catus), other than a domestic cat	Widespread	Occasional	Significant	Restricted	3,4,6	Significant	Containment C
Feral Pig (Sus scrofa)	Widespread	Common	High	Restricted	3,4,6	Medium	Containment C
Wild Dog (Canis lupus familiaris) other than a domestic dog	Widespread	Common	Significant	Restricted	3,4,6	Significant	Containment C

Table 38: Invasive Pest Plants of the McKinlay Shire Local Government Area

Invasive Biosecurity Matter	Distribution	Density	Biosecurity Risk	Biosecurity Act 2014 and Local law Declaration Status	Restricted Matter Category	National Significance	Management Objective
Urban Districts							
Athel pine (Tamarix aphylla)	Localised	Occasional	Medium	Restricted	3	Medium	Containment B
Mesquite (Prosopis pallida & Prosopis spp hybrid)	Localised	Occasional	High	Restricted	3	High	Containment A
Parkinsonia (Parkinsonia aculeata)	Localised	Occasional	Medium	Restricted	3	Medium	Containment A
Prickly acacia (Vachellia nilotica)	Widespread	Occasional	Medium	Restricted	3	High	Containment B
Leucaena (Leucaena leucocephala) Includes all other spp & cultivars	Localised	Occasional	Medium	Not Declared	NA	Low	Containment A
Neem tree (Azadirachta indica)	Localised	Occasional	Medium	Not Declared	NA	Low	Containment A
Norman							
Parkinsonia (Parkinsonia aculeata)	Widespread	Common	High	Restricted	3	High	Containment B
Prickly acacia (Vachellia nilotica)	Isolated	Occasional	Significant	Restricted	3	Significant	Containment B
Rubber vine (Cryptostegia grandiflora)	Localised	Common	High	Restricted	3	High	Containment A
Flinders and Saxby							
Mesquite (Prosopis pallida & Prosopis spp hybrid)	Localised	Occasional	High	Restricted	3	High	Containment A
Parkinsonia (Parkinsonia aculeata)	Widespread	Common	High	Restricted	3	High	Containment B
Prickly acacia (Vachellia nilotica)	Widespread	Abundant	Significant	Restricted	3	High	Containment C
Rubber vine (Cryptostegia grandiflora)	Localised	Common	High	Restricted	3	High	Containment B
Calotrope (Calotropis procera & C. gigantea)	Widespread	Common	High	Not Declared	NA	Low	Containment B

Table 38: Invasive Pest Plants of the McKinlay Shire Local Government Area continued

Invasive Biosecurity Matter	Distribution	Density	Biosecurity Risk	Biosecurity Act 2014 and Local law Declaration Status	Restricted Matter Category	National Significance	Management Objective
Lower Cloncurry							
Mesquite (Prosopis pallida & Prosopis spp hybrid)	Localised	Occasional	High	Restricted	3	High	Containment A
Parkinsonia (Parkinsonia aculeata)	Widespread	Occasional	High	Restricted	3	High	Containment B
Prickly acacia (Vachellia nilotica)	Widespread	Common	Significant	Restricted	3	Significant	Containment B
Rubber vine (Cryptostegia grandiflora)	Localised	Common	High	Restricted	3	Significant	Containment A
Calotrope (Calotropis procera & C. gigantea)	Localised	Occasional	High	Not Declared	NA	Low	Containment A
Upper Cloncurry							
Mesquite (Prosopis pallida & Prosopis spp hybrid)	Localised	Occasional	High	Restricted	3	High	Containment A
Parkinsonia (Parkinsonia aculeata)	Widespread	Occasional	High	Restricted	3	High	Containment B
Parthenium (Parthenium hysterophorus)	Localised	Occasional	Significant	Restricted	3	Significant	Containment A
Prickly acacia (Vachellia nilotica)	Widespread	Common	Significant	Restricted	3	Significant	Containment B
Neem tree (Azadirachta indica)	Localised	Occasional	High	Not Declared	NA	Low	Containment A
Eyre and Diamantina							
Cacti spp (Harrisia, Cylindropuntia Opuntia and all other spp	Localised	Occasional	High	Restricted	2,3,4,5	Significant	Containment A
Mesquite (Prosopis pallida & Prosopis spp hybrid)	Widespread	Common	High	Restricted	3	High	Containment B
Parkinsonia (Parkinsonia aculeata)	Widespread	Occasional	High	Restricted	3	High	Containment B
Parthenium (Parthenium hysterophorus)	Localised	Occasional	Significant	Restricted	3	Significant	Containment A
Prickly acacia (Vachellia nilotica)	Widespread	Common	Significant	Restricted	3	Significant	Containment B
Not Present – Pest Alert List							
Belly-ache bush (Jatropha gossypiifolia)	Not Present	Not Present	Significant	Restricted	2,3,4,5	Significant	Prevention
Giant rats tail grass (Sporobolus pyramidalis & S. natalensis)	Not Present	Not Present	High	Restricted	3	Low	Prevention
Salvinia (Salvinia molesta)	Not Present	Not Present	High	Restricted	3	Significant	Prevention

## **APPENDIX 6: A GUIDE TO SECTION 3: PEST ASSESSMENTS**

## A Guide to Section 3: Pest Assessments

A four (4) step process has been established to facilitate a systematic approach to Section 3: Pest Assessments. Complete the four step process described below.

- Step 1: Geographical Assessment
- Step 2: Risk Assessment
- Step 3: State and National Significance
- Step 4: Thresholds

## **STEP 1: GEOGRAPHICAL ASSESSMENT**

The first step to pest management is to define the pest's extent as to enable the assessment of risk and impact within a designated area.

Step 1: Geographical Assessment seeks to support a catchment-based review to define:

- Invasive Biosecurity Matter
- Catchment presence
- Distribution
- Density

## **Invasive Biosecurity Matter**

Include pests listed under the Act (appendix 4), including locally declared pests, non-declared locally emerging pests and pests not yet present although pose a risk of entry to the LGA.

Common Name and Scientific Name

#### **Catchments**

McKinlay Shire Local Government Area has been segmented into six catchment management areas to enhance communication, planning and management.

Norman

Flinders and Saxby

Lower Cloncurry

**Upper Cloncurry** 

Eyre and Diamantina

Urban Districts (Julia Creek, McKinlay, Kynuna and Nelia)

Distribution Each pests distribution is recorded within each catchment	Density The density of the pests population is recorded within each catchment
Localised Isolated populations, localised to only a few small areas, on only a few individual properties within the catchment management area	Occasional Common Abundant
Widespread One or more communities spanning across large areas and or multiple properties within the catchment area	

## **STEP 2: RISK ASSESSMENT**

Under the Biosecurity Act 2014, all persons with a General Biosecurity Obligation (GBO) must take all reasonable and practical measures to prevent or minimise risk and adverse effects to a biosecurity consideration. This means, all persons must first assess and define the "Biosecurity Risk" of Invasive Biosecurity Matter causing a "Biosecurity Event" to a "Biosecurity Consideration".

Step 2: Risk Assessment supports a systematic, catchment based review of all invasive biosecurity matter to define:

- Likely risk of entry, establishment, spread and impact to a Biosecurity Consideration
- Current level of spread and impact to a Biosecurity Consideration

For the benefit of pest risk assessments, Biosecurity Considerations (environment, economy, social amenity and human health) have been segmented to best reflect the areas of risk and impact, as listed below.

Biosecurity Consideration	Biosecurity Consideration Values
Biodiversity and Riparian Habitats	Flora and fauna communities and habitats.
Aquatic Habitats	Ephemeral and permanent aquatic areas including creeks and rivers.
Agriculture and Industry	All aspects of agriculture and industry production lines where dealing with invasive biosecurity matter poses a risk or adverse effect. Examples: Production losses (loss of, or impacts to livestock, crops, water quality, asset value etc.), maintenance costs (irrigation, water points, troughs, fences, machinery damage, clean downs, pest controls etc.) and management constraints (carrier obligations and implications for development, transportation, earthworks and other operational spread vectors etc.).
Health, Safety, Recreation and Social Amenity	Human health, safety, recreation, social amenity or ongoing control and maintenance costs.
Culture and Heritage	Places, sites, structures or features of Culture significance or European heritage.

## Risk of Entry, Establishment, Spread and Impact to a Biosecurity Consideration

Complete the risk assessment process described below to determine a pests potential to enter, establish, spread and cause adverse effects to a catchment based biosecurity consideration; *Biodiversity and Riparian Habitats, Aquatic Habitats, Agriculture* and *industry, Health, Safety, Recreation and Social Amenity and Culture and Heritage.* 

- See Step 1: Review Geographical Assessment, to define the pests current distribution.
- See Step 2: Review Current Spread and Impacts, to define the likelihood of spread and impacts across similar land types and catchment areas within the Local Government Area.
- See Step 3: Review State and National Significance to define linking National and State pest frameworks (WoNS, TAPs and risk assessments) to determine the significance and likelihood of spread and impacts specific to catchment based biosecurity considerations across the Local Government Area.

## "Significant" (refers to both risk and adverse effect)

"Significant" risk;

- Pests listed as Prohibited Matter.
- An invasive pest listed as a significant threatening process and/or a priority for management across a designated area, within one or more State or National Frameworks.
- An <u>isolated or localised</u> (declared or non-declared) emerging pest which is currently demonstrating extensive establishment, spread and likely adverse effect (biosecurity event), and the risk or cause of adverse effects can be quantified and validated as "Significant" to a biosecurity consideration across a catchment area, Local Government Area or the region.

## "Significant" adverse effect;

• An invasive pest (declared or non-declared) which is currently demonstrating extensive establishment, spread and likely adverse effect (biosecurity event) and the cause of adverse effects can be quantified and validated as "Significant" to a biosecurity consideration across a catchment area, Local Government Area or the region.

<sup>\*</sup>For the purpose of the risk assessment (risk of entry, establishment, spread and likely impacts) "Significant" refers to:

		Risk of Entry, Establishment, Sprea		1	Likely Risk of Entry, Establishment and Spread					
	Review the Likely risk of entry, establishment, spread and likely adverse impacts to a Biosecurity Consideration (Biosecurity Risk, of a Biosecurity Event, to a Biosecurity Consideration)			Negligible risk of entry, establishment and spread in the catchment	Moderate risk of entry, establishment and spread in the catchment	High risk of entry, establishment and spread in the catchment	Significant risk of entry, establishment and spread in the catchment			
				Low	Medium	High	Significant			
	Biodiversity and Riparian Habitats	Likely to cause a significant impact to native plants and animals, communities or critical habitats								
	Aquatic Habitats	Likely to cause a significant impact to native plants and animals, communities or critical habitats	벌							
	Agriculture and Industry	Likely to cause a significant impact to production and asset value	Significant	Medium	High	High	Significant			
	Health, Safety, Recreation and Social Amenity	Likely to cause a significant impact to human health, safety, recreational activities or social amenity and community assets	Sig							
ead	Culture and Heritage	Likely to cause a significant impact to sites or areas of cultural significance or european heritage					I			
d spread	Biodiversity and Riparian Habitats	Likely to cause a high level of impact to native plants and animals, communities or critical habitats			High	High	High			
ıt an	Aquatic Habitats	Likely to cause a high level of impact to native plants and animals, communities or critical habitats	High	Medium						
establishment and	Agriculture and Industry	Likely to cause a high level of impact to production and asset value								
ablis	Health, Safety, Recreation and Social Amenity	Likely to cause a high level of impact to human health, safety, recreational activities or social amenity and community assets								
y, est	Culture and Heritage	Likely to cause a high level of impact to sites or areas of cultural significance or european heritage								
entry,	Biodiversity and Riparian Habitats	Likely to cause a moderate level of impact to native plants and animals, communities or critical habitats			Medium	High	High			
cts of	Aquatic Habitats	Likely to cause a moderate level of impact to native plants and animals, communities or critical habitats	<b>1</b>							
impacts of	Agriculture and Industry	Likely to cause a moderate level of impact to production and asset value	Medium	Low						
Likely adverse	Health, Safety, Recreation and Social Amenity	Likely to cause a moderate level of impact on human health, safety, recreational activities or social amenity and community assets	Σ							
y adv	Culture and Heritage	Likely to cause a moderate level of impact to sites or areas of cultural significance or european heritage								
Like	Biodiversity and Riparian Habitats	Likely to cause a low level of impact to native plants and animals, communities or critical habitats								
	Aquatic Habitats	Likely to cause a low level of impact to native plants and animals, communities or critical habitats								
	Agriculture and Industry	Likely to cause a low level of impact to production and asset value	Low	Low	Low	Medium	High			
	Health, Safety, Recreation and Social Amenity	Likely to cause a low level of impact on human health, safety, recreational activities or social amenity and community assets								
	Culture and Heritage	Likely to cause a low level of impact to sites or areas of cultural significance or european heritage								

## **Current Spread and Impacts**

Complete the review and risk assessment process (described below) to define a pests current level of spread and impact to a catchment based biosecurity consideration; Biodiversity and Riparian Habitats, Aquatic Habitats, Agriculture and industry, Health, Safety, Recreation and Social Amenity and Culture and Heritage.

- See Step 1: Review Geographical Assessment, to define the pests current distribution.
- Review all available, locally relevant data (maps, photos, costs, etc.) to determine the rate of spread and level of impact across catchment areas within the Local Government Area.

\*For the purpose of the risk assessment (current spread and impacts) "Significant" refers to:

• An invasive pest (declared or non-declared) which is currently demonstrating extensive establishment, spread and likely adverse effect (biosecurity event) and the cause of adverse effects can be quantified and validated as "Significant" to a biosecurity consideration across a catchment area, Local Government Area or the region.

	Current Spread and Impacts							
					Current level of Estab	lishment and Spread		
		e <u>current</u> level of establishment, spread npact to a Biosecurity Consideration.		Negligible level of increase in establishment and spread in the catchment	Moderate level of increase in establishment and spread in the catchment	High level of increase in establishment and spread in the catchment	Significant level of increase in establishment and spread in the catchment	
				Low	Medium	High	Significant	
	Biodiversity and Riparian Habitats	Significant impact to native plants and animals, communities or critical habitats						
	Aquatic Habitats	Significant impact to native plants and animals, communities or critical habitats	ant					
	Agriculture and Industry	Significant impact to production and asset value	Significant	Medium	High	High	Significant	
	Health, Safety, Recreation and Social Amenity	Significant impact to human health, safety, recreational activities or social amenity and community assets	Sig					
드	Culture and Heritage	Significant impact to sites or areas of cultural significance or european heritage						
eratio	Biodiversity and Riparian Habitats	High level of impact to native plants and animals, communities or critical habitats				High		
nside	Aquatic Habitats	High level of impact to native plants and animals, communities or critical habitats						
ty Co	Agriculture and Industry	High level of impact to production and asset value	High	Medium	High		High	
ecuri	Health, Safety, Recreation and Social Amenity	High level of impact to human health, safety, recreational activities or social amenity and community assets						
Bios	Culture and Heritage	High level of impact to sites or areas of cultural significance or european heritage						
t to a	Biodiversity and Riparian Habitats	Moderate level of impact to native plants and animals, communities or critical habitats			Medium	High		
mpac	Aquatic Habitats	Moderate level of impact to native plants and animals, communities or critical habitats	ε					
l of I	Agriculture and Industry	Moderate level of impact to production and asset value	Medium	Low			High	
t leve	Health, Safety, Recreation and Social Amenity	Moderate level of impact on human health, safety, recreational activities or social amenity and community assets	2					
Current level of Impact to a Biosecurity Consideration	Culture and Heritage	Moderate level of impact to sites or areas of cultural significance or european heritage						
ō	Biodiversity and Riparian Habitats	Low level of impact to native plants and animals, communities or critical habitats						
	Aquatic Habitats	Low level of impact to native plants and animals, communities or critical habitats						
	Agriculture and Industry	Low level of impact to production and asset value	Low	Low	Low	Medium	High	
	Health, Safety, Recreation and Social Amenity	Low level of impact on human health, safety, recreational activities or social amenity and community assets						
	Culture and Heritage	Low level of impact to sites or areas of cultural significance or european heritage						

## STEP 3: STATE AND NATIONAL SIGNIFICANCE

State and National frameworks guide best practice planning and management of threatening processes (risk and impacts) to the environment, economy and community. These overarching frameworks provide a systematic approach to the catchment based review of a pests State and National significance.

Alignment with State frameworks will increase potential to meet obligations under the Act (prevent or minimise risk and adverse effects), whilst alignment with Commonwealth frameworks (pests identified as "Significant" within Step 3, National Significance), will increase potential to secure State or Commonwealth funding across a designated area.

Step 3: State and National Significance supports a systematic review to define strategic catchment based links with (State and Commonwealth frameworks):

- Declaration status (Biosecurity Act 2014 and Local Laws)
- Restricted Matter Category
- National Significance

## **Biosecurity Act 2014 and Local Law Declaration Status**

Complete the review process (described below) to define a pests declaration status at a catchment level.

- Review Invasive Biosecurity Matter listed within Schedule 1 Prohibited Matter (parts 3 & 4) & Schedule 2 Restricted Matter (part 2) under the Biosecurity Act 2014.
- Review councils subordinate local laws (Queensland Local Government Act 2009, subordinate local laws No 3 Community and Environment Management).
- Define pests which are present in the Local Government Area, yet not declared under legislative frameworks listed above.

Biosecurity Act 2014	Biosecurity Act 2014 and Local Law Declaration Status							
Prohibited Matter	Must be reported to an inspector							
Restricted Matter	Restricted Matter is listed in accordance with the assigned category 1-7 as listed under the Biosecurity Act 2014							
Locally Declared 1	Declared within the McKinlay Shire Local Government Area Must not introduce, propagate, breed or harbour as listed under McKinlay Shire Council subordinate local laws No 3 (Community and Environment Management)							
Locally Declared 2	Declared within the urban district area Must not introduce, propagate, breed or harbour as listed under McKinlay Shire Council subordinate local laws No 3 (Community and Environment Management)							
Not Declared	Not declared under the <i>Biosecurity Act 2014</i> or under McKinlay Shire Council local laws Must consider Biosecurity Risk of a Biosecurity Event impacts to a Biosecurity Consideration							
(DA)	Designated animal; Not declared under the Act, yet it is listed as a "designated animal" under s134 and has GBO requirements under s137 "threshold numbers"							

# **Restricted Matter Category**

Category numbers are assigned with specific management responsibilities for Restricted Invasive Biosecurity Matter.

Complete the review process (described below) to define a pests Restricted Biosecurity Matter category.

• Review Schedule 2 Restricted Matter (part 2) under the Biosecurity Act 2014

Restricted Matter Category			
Category 1	must be reported to an inspector		
Category 2	must be reported to an authorised officer		
Category 3	not to be distributed or disposed		
Category 4	not to be moved		
Category 5	not to be kept		
Category 6	not to be fed		
Category 7	must be killed		

## **National Significance**

National legislative frameworks developed by the Commonwealth Government guide best practice planning and management of significant threatening processes (risk and impact) to the Nation's environment and economy (See Appendix 2: National, State, Regional And Local Pest Planning Frameworks).

As such, National strategies have been developed for thirty two (32) Weeds of National Significance (WoNS) and various Threat Abatement Plans (TAP) for pest animals to support commonwealth legislative frameworks and the uniform management of key threatening processes (risk and impact) across the nation.

These frameworks are critical for directing Commonwealth and State funding towards identified risks and impacts of National significance. Therefore, pests identified for management in the Local Government Area under these National frameworks are of priority for management and as such, by aligning with these frameworks it will significantly increase the potential to attract funding to the Local Government Area.

Complete the review and assessment process (described below) to define Nationally significant pests, threatening processes and management priorities (Significant, High, Medium or Low) within the Local Government Area, at a Catchment level.

- Environment Protection and Biodiversity Conservation Act 1999
- Nature Conservation Act 1992
- Weeds of National Significance strategies (WoNS)
- Threat Abatement Plans (TAP)
- Biosecurity Act 2014 Prohibited Matter
- State pest specific strategy
- Other linking State or National frameworks (Wild Rivers, Fish habitat protection areas, Cultural or European areas of significance etc)

National Significance		
Significant	A Pest listed as Prohibited Matter.  OR  An invasive pest listed as a significant threatening process and/or a priority for management across a designated area, within one or more National Frameworks.	
High	The Local Government Area or Catchment area is specifically identified as containing a threatening process for active management.	
Medium	The Local Government Area or Catchment area is listed under a National framework for general management.	
Low	Not listed under a National framework.	

#### **STEP 4: Threshold**

Under the *Biosecurity Act 2014*, all persons with a General Biosecurity Obligation (GBO) must take all reasonable and practical measures to prevent or minimise the biosecurity risk (entry, establishment, spread and any adverse effects) from dealing with invasive biosecurity matter. Obligated stakeholders must also minimise the likelihood or limit the consequences of that biosecurity risk from causing a biosecurity event (significant adverse effect), to a biosecurity consideration.

This means, all persons must first assess and define the "Biosecurity Risk" of Invasive Biosecurity Matter causing a "Biosecurity Event" to a "Biosecurity Consideration" to determine reasonable and practical (achievable and feasible) levels of management appropriate to the risk (any and significant) in compliance with the Act.

As all Invasive Biosecurity Matter is likely to pose a varied level of risk and impact to one or more biosecurity consideration, they will all require a "Reasonable and Practical" level of management to prevent or minimise (entry, establishment, spread and any adverse impact) that biosecurity risk, in compliance with the Act. Although, as a quantitative or tangible definition for "reasonable and practical" has not been provided under the Biosecurity Act 2014, it is therefore up to Local Government to determine the definition of what is a "Reasonable and Practical" level of management, for preventing or minimising risk and adverse impact (any and significant) in accordance with the General Biosecurity Obligation.

Step 4:Thresholds recognise preventing entry of new species to the Local Government Area is the most cost effective phase of management. The cost of preventing invasive plants and animals entering is far less than removing them once they have entered or established. Once eradication becomes no longer feasible, management should then aim to contain the spread of established pest populations and reduce the impacts on assets. The management of invasive plants and animals needs to be considered in the context of the full spectrum or continuum of activity for the effective management of biosecurity matter. The continuum is illustrated in the generalised invasion curve Figure 6.

The McKinlay Shire Biosecurity Plan integrates overarching frameworks to facilitate the systematic establishment of definitions under the General Biosecurity Obligation. As such, "Reasonable and Practical" refers to the generalised pest invasion curve of best practice management (feasibility and achievability) under the full spectrum or on ground continuum of activity (Figure 6) which applies to all pests generally, regardless of significance. (Step 4: Thresholds).

As the continuum of activity reflects reasonable and practical levels of management, any variation to (Thresholds) Management Objectives outside of the (reasonable and practical) continuum of activity, at a catchment level, should be limited to reflect (reasonable and practical) feasibility and achievability to contain the risk and impact of a population, with the aim of progressing through the spectrum or continuum of activity and maintaining correlation with obligations under the Act and linking frameworks (i.e. local laws, State and National strategies and risk assessments.)

Examples of variation to a management objective may reflect likely risk of a population to spread i.e. some pest animals or airborne seed spread.

Step 4 supports the establishment of "reasonable and practical" threshold management objectives to facilitate development of Section 4: Pest Programs (multi species programs) consistent with the pest continuum of activity and catchment based obligations under the Act.

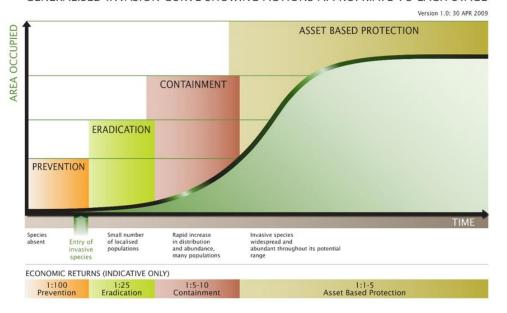
Step 4: Thresholds (Management Objectives), will require the review of:

Step 1: Geographical Assessment

Step 2: Risk Assessments

Figure 6: Pest Continuum of Activity and Correlation to Threshold Management Objective Variations

## GENERALISED INVASION CURVE SHOWING ACTIONS APPROPRIATE TO EACH STAGE



Threshold Management Objectives					
Current Extent	Prevention	Eradication	Containment		t
(Catchment)	Frevention	Liaulcation	Α	В	С
Not Present	High	NA	NA	NA	NA
Localised - Occasional	NA	High	High	High	High
Localised - Common	NA	Medium	High	High	High
Localised - Abundant	NA	Low	Medium	High	High
Widespread - Occasional	NA	Low	Medium	High	High
Widespread - Common	NA	Low	Low	High	High
Widespread - Abundant	NA	Low	Low	Medium	High

# **Threshold Management Objective Definitions**

Management Objectives have been classified to best reflect the reasonable and practical on ground delivery of the pest invasion continuum illustrated in Figure 6.

Threshold Management Objectives		
Prevention	Take all reasonable and practical measures to prevent the entry of new Invasive Biosecurity Matter into the Local Government Area or catchment management area.	
Eradication	Take all reasonable and practical measures to prevent establishment and return a designated area back to pest free status. Delimit and eliminate of every individual species, including the population's reproductive capacity and reintroduction ability, within a designated area.	
Containment (A) Intensive Management	Take all reasonable and practical measures to contain a localised population within a designated area. Intensively reduce the distribution, density and reproductive ability of the contained, localised population with the aim of progressing to eradication.	
Containment (B) Outlier Management and Progressive Reduction	Take all reasonable and practical measures to remove scattered individuals or isolated outlier communities and contain a widespread population to a core, designated area at a property level. Progressively reduce the core, designated area to minimise spread risk (by carriers and natural processes) from a contained area or the property boundary and reduce impacts to priority assets (biosecurity considerations).	
Containment (C) Asset Protection and Impact Reduction	Take all reasonable and practical measures to contain a widespread population and establish pest free areas at a property level. Minimise spread risk (by carriers and natural processes) from a contained area or the property boundary and protect pest free areas and priority assets (biosecurity considerations).	

## **Threshold Management Objectives**

Complete the review and assessment process (described below) to determine "reasonable and practical" catchment based management thresholds consistent with the pest continuum of activity and in compliance with General Biosecurity Obligations (prevent or minimise entry, establishment, spread and significant or any adverse effects to a biosecurity consideration).

- (Step 1) Geographical Assessment
- Note: **High** represents "Reasonable and Practical" thresholds for management (feasible & achievable) appropriate to the level of risk (entry, establishment, spread) and adverse effects. Variation should only be permissible where it reflects (reasonable and practical) feasibility and achievability to contain the risk and impact i.e consider pest animals, airborne seed spread etc.

	Threshold Management Objectives					
Distribution and Density	Prevention	Eradication	Containment			
			Α	В	С	
Not Present	High	NA	NA	NA	NA	
Localised - Occasional	NA	High	High	High	High	
Localised - Common	NA	Medium	High	High	High	
Localised - Abundant	NA	Low	Medium	High	High	
Widespread – Occasional	NA	Low	Medium	High	High	
Widespread - Common	NA	Low	Low	High	High	
Widespread - Abundant	NA	Low	Low	Medium	High	

## APPENDIX 7: MCKINLAY SHIRE COUNCIL BIOSECURITY ACTION PLAN

#### MCKINLAY SHIRE COUNCIL BIOSECURITY ACTION PLAN

## **Five Year Invasive Plants and Animals Program**

The McKinlay Shire Council Biosecurity Action Plan creates the final link within the plans integrated planning framework. The action plan aims to facilitate the implementation of planning outcomes specific to Local Government responsibilities as identified within Section 2 and Section 4 of the McKinlay Shire Biosecurity Plan.

The McKinlay Shire Council Biosecurity Action Plan will spread biosecurity investment and investment risk across a Five Year Invasive Pest Plant and Animal Program and is inclusive of both operational and on ground control programs (actions identified within sections 2 and 4).

The Five Year Program will also include Landholder Incentive Programs and linking agreements (Appendix 7) to establish a reasonable and practical level of commitment, for the effective management of invasive biosecurity matter among all landholders across the Local Government Area, in compliance with obligations listed under the Act.

The McKinlay Shire Councils Biosecurity Action Plan - Five Year Invasive Plant and Animal Program will provide Council with the ideal framework for reviewing and directing biosecurity investments for the effective management of (Local Government) invasive biosecurity matter obligations listed under the *Biosecurity Act 2014*.

Table 39: McKinlay Shire Council Invasive Plant and Animal Programs and Budget 2019 / 2020  $\,$ 

Program	Item no.	2019 / 2020 Budget
Operational Programs		
Operational Program - Commitment to Effective Planning and Management (Prevention, Surveillance, Containment, Impact Reduction, Monitoring and Assessment)	1	Operational
Operational Program - Education and Awareness	2	Operational
Invasive Pest Plant and Animal Control Programs		
Invasive Pest Plants Program: Urban Districts (Local Government Lands and Trustee Reserves)	3	
Invasive Pest Plants Program: Rural Districts (Local Government Lands and Trustee Reserves)	4	
Invasive Pest Plants Program: Rural Districts - Stock Routes (All Stock Routes in the Local Government Area)	5	
Invasive Pest Plants Program: Rural Districts - Rural Roads (Local Government Road Reserves)	6	
Invasive Pest Animals Program: Urban Districts (Local Government Lands, Trustee Reserves and Residential Local Law Compliance)		Operational
		Operational
Invasive Pest Plant and Animal Incentive Programs		
Landholder Invasive Pest Plant Incentive Program (Rural Districts Only)	9	\$0.00
Landholder Invasive Pest Animal Incentive Program	10	
(Rural Districts Only)		
	Sub Total	
	GST	
	Total	

Table 40: McKinlay Shire Council Five Year Invasive Plant and Animal Programs and Budget 2019 / 2024

Program	Item no.	2019 / 2020 Budget	2020 / 2021 Budget	2021 / 2022 Budget	2022 / 2023 Budget	2023 / 2024 Budget
Operational Programs						
Operational Program - Commitment to Effective Planning and Management (Prevention, Surveillance, Containment, Impact Reduction, Monitoring and Assessment)	1	Operational	Operational	Operational	Operational	Operational
Operational Program - Education and Awareness	2	Operational	Operational	Operational	Operational	Operational
Invasive Pest Plant and Animal Control Programs						
Invasive Pest Plants Program: Urban Districts (Local Government Lands and Trustee Reserves)	3					
Invasive Pest Plants Program: Rural Districts (Local Government Lands and Trustee Reserves)	4					
Invasive Pest Plants Program: Rural Districts - Stock Routes (All Stock Routes in the Local Government Area)	5					
Invasive Pest Plants Program: Rural Districts - Rural Roads (Local Government Road Reserves)	6					
Invasive Pest Animals Program: Urban Districts	7	Operational	Operational	Operational	Operational	Operational
(Local Government Lands, Trustee Reserves and Residential Local Law Compliance)	8	Operational	Operational	Operational	Operational	Operational
Invasive Pest Plant and Animal Incentive Programs						
Landholder Invasive Pest Plant Incentive Program (Rural Districts Only)	9					
Landholder Invasive Pest Animal Incentive Program	10					
(Rural Districts Only)						
	Sub Total					
	GST					
	Total					

# **McKinlay Shire - Operational Programs**

Operational programs have been established from reasonable and practical actions defined in Section 2: Strategic Programs to meet Local Government obligations, in compliance with the Act and linking frameworks.

# Operational Program - Commitment to Effective Planning and Management (Prevention, Surveillance, Containment, Impact Reduction, Monitoring and Assessment)

Table 41: Commitment to Effective Planning and Management

# **Operational Program - Commitment to Effective Planning and Management**

Includes operational planning and management actions defined within Section 2: Strategic Programs. Actions consider Council's approval process to support adoption and commitment to best practice measures for compliance with the various Local Government responsibilities under the Act.

Item No.	Management Obligation		Reasonable and Practical Action	Timing	Performance Indicator
	(s23) All persons who deal with Invasive Biosecurity Matter, a carrier or carries out an activity posing a biosecurity risk has a General Biosecurity Obligation and must "reasonably ought to know".	Implement "reasonable and practical" measures to ensure stakeholders are aware of pests, their risks, impacts and General Biosecurity Obligations for management.	<ul> <li>Council is to review, adopt and implement education and awareness actions as listed within:</li> <li>Operational Program - Education and Awareness (Item 2) to ensure consistency with "reasonably ought to know" obligations among Council employees, contractors and LGA stakeholders dealing with invasive biosecurity matter.</li> <li>Ensure relevant education and training is available and maintained among relevant Council staff, supervisors and contractors through regional training programs, forums, workshops and extension field days (pest identification, GBO, herbicides, pesticides, clean down practices etc.).</li> </ul>	Jan- March (Annually)	Information has been disseminated to supervisors, key staff, contractors and stakeholders using communication platforms appropriate to the target audience.  Relevant training and licensing requirements are made available and maintained to date.
1	(s23) Prevent or minimise the likelihood of spread (entry and establishment) by carriers or carrying out an activity (biosecurity event).	Implement "reasonable and practical" prevention measures to minimise the likelihood of spread by carriers or by carrying out an activity.	<ul> <li>Council is to review, adopt and implement prevention protocol into operational activities.</li> <li>Consider high-risk pests, pathways, vectors, incursion areas associated with high-risk activities and likely spread triggers during Council Operations and Biosecurity Programs.         <ul> <li>High-risk pests or contaminants (i.e. P.acacia, Parthenium, GRT, Gamba, Sickle pod, Prohibited Matter etc.).</li> <li>High-risk pests or contaminants (i.e. p.acacia, Parthenium, GRT, Gamba, Sickle pod, Prohibited Matter etc.).</li> <li>High-risk pathways (i.e. state roads, local roads, property access roads).</li> <li>High-risk vectors or carriers (i.e. machinery, vehicles, or other carriers).</li> <li>High-risk incursion areas (i.e. roadsides, rest areas, tourist sites, camp reserves etc.).</li> <li>High-risk activities (i.e. roadside slashing, road construction, earth works or transport of a contaminated thing).</li> <li>High-risk periods (i.e. post drought, flood, fire or post high-risk activity).</li> </ul> </li> <li>Implement prevention protocol into operational activities to manage spread risk (entry, establishment, spread and liability) associated with carriers and carrying out high-risk activities.         <ul> <li>Use Invasive Biosecurity Matter Hygiene Declarations for carriers entering or exiting the property or shire.</li> <li>Promote and utilise local and regional clean down sites.</li> <li>Implement property and /or site access biosecurity signage.</li> <li>Conduct inspections of high-risk carriers (i.e. machinery, vehicles, pest contractors etc.).</li> <li>Remove high-risk pests along high-risk roads or areas posing risk by carriers.</li> </ul> </li> <li>Establish clean down sites and implement clean down protocol and practices for staff, contractors etc. (high-risk carriers).</li> <li>Prevent the intentional trans</li></ul>	Annually (Ongoing)	Prevention measures for carriers and high risk activities have been considered and adopted by Council and implemented into Council operations.

	Implement "reasonable and practical" prevention, surveillance and reporting measures to minimise the likelihood of spread (entry and establishment) of potentially new or prohibited pests.	Council is to review, adopt and implement prevention, surveillance and reporting protocol for New invasive pests into operational activities.  • Promote and Implement prevention, surveillance and reporting protocol into State and local road maintenance activities to manage risk (entry, establishment, spread and liability) from new, Restricted or Prohibited Matter.  • RMPC - Implement surveillance and reporting measures during rest area servicing and other roadside works.  • RMPC - Implement interpretation and reporting protocol at rest areas (include registered existing unregistered).  • RMPC - Implement pre slasher treatments into roadside herbicide spraying tenders or contracts to support surveillance of high-risk pathways and containment of new isolated incursions.  • NDRRA - Implement prevention protocol for contractors including use of IBMD's, funding for rock pad clean down sites and clean down protocol.  • Local Roads - Implement surveillance and reporting during maintenance works.  • Ensure Contractors, supervisors and key staff commit to clean downs and inspections of "carriers" prior to entering the shire, property or before shifting camps (from high risk areas) to new areas.  • Report and or contain suspected Prohibited Matter or potentially new invasive biosecurity matter incursions.  • Provide pest identification support (i.e. field guides) and training to enhance the reliability and early detection of invasive biosecurity matter.	Annually (Ongoing)	Prevention, surveillance and reporting measures have been considered and adopted by Council and implemented into Council operations.
(s23) Prevent or minimise the likelihood of spread (biosecurity risk) by natural processes and adverse effects (biosecurity event) to a biosecurity consideration.	Implement "reasonable and practical" measures for preventing or minimising natural spread risk.	Council is to review, adopt and implement actions (to minimise natural spread of invasive pests from Council lands) as listed within;  • McKinlay Shire Control Programs (Appendix 7 - Budget Items: 3-8)  • McKinlay Shire Pest Incentive Programs (Appendix 8).	Annually	Weed and pest animal budgets, programs and actions identified within the council pest programs have been adopted and implemented.  Prevention measures for minimising natural spread have been incorporated into Councils weed and pest animal programs on Council lands and trustee reserves.
(s23) Prevent or minimise adverse effects (any and significant) to a biosecurity consideration.	Implement "reasonable and practical" best practice control measures to prevent or minimise (any and significant) adverse effects.	Council is to review, adopt and implement actions (to adverse effects of invasive pests on Council lands) as listed within;  McKinlay Shire Control Programs (Appendix 7 - Budget Items: 3-8)  McKinlay Shire Pest Incentive Programs (Appendix 8).	Annually	Weed and pest animal budgets, programs and actions identified within the council pest programs have been adopted and implemented.  Weed and pest animal programs are adopting and implementing best practice to target significant pests and catchment objectives.

		<ul> <li>Collect data to define and monitor pests on Council lands, monitor pest control costs on council lands, monitor Councils operational prevention and surveillance measures and monitor stakeholder compliance (under the Act) across the Local Government Area.</li> <li>Implement pest data capture program to define pest presence and monitor pest distribution and density (i.e. pest mapping) on Council lands.</li> <li>Collect pest plant and animal control data adequate for asset management review and evaluation.</li> <li>Collect relevant operational prevention, surveillance and reporting data.</li> <li>Collect stakeholder pest presence and distribution data through inspections and on farm biosecurity plan maps (via incentive programs).</li> <li>Provide mapping and pest identification support to enhance data capture and monitoring outcomes among stakeholders.</li> <li>Collect landholder incentive program data, collate and store records to monitor implementation of surveillance, prevention, containment and best practice management programs and outcomes among stakeholders to define compliance with the Act.</li> <li>Conduct passive landholder survey and collate data to support review and/or evaluate LGA pests, programs, outcomes and stakeholder constraints.</li> <li>Establish data sharing arrangements to collect, collate and share among stakeholders (i.e. NRM and landholders).</li> </ul>	Ongoing	Pest distribution data has been collected for Council lands.  Pest control data is being captured and is transparent and suitable for review and evaluation.  Stakeholder pest data has been collected and collated for review.  LGA incentive program data has been collected and collated for review.  APDS data contributions are being made for the LGA.
(s48) Local Government must ensure IBM is managed within its LGA, in compliance with the Act. (GBO, restricted matter categories and prohibited matter responsibilities).	Implement "reasonable and practical" measures and available services to support compliance with obligations under the Act.	<ul> <li>Support the Biosecurity Queensland Annual Pest Distribution Survey (APDS).</li> <li>Implement compliance procedures under the Biosecurity Act 2014</li> <li>Council to authorise a Local Government "Authorised Officer" for the LGA under the Biosecurity Act 2014 and/or under Local Laws to facilitate compliance where required.</li> <li>Implement a surveillance program (under the Biosecurity Act or Local Laws) to support powers of entry and monitor compliance with the Act, confirm presence, absence or extent of invasive biosecurity matter, including monitoring the effects of measures taken in response to a biosecurity risk among stakeholder sectors, particularly those managing "significant" high risk pests, likely carriers, carrying out high risk activities, in contravene of local laws, restricted matter categories (1-7) or prohibited matter obligations (s36 and s37).</li> <li>Inspect local nurseries, markets and public gardens for sale of restricted biosecurity matter.</li> <li>Inspect transport companies and small businesses (stock feed, construction materials, earthworks etc.).</li> <li>Inspect properties without an agreement in place, where pests listed as a "Significant" risk are present (where necessary).</li> <li>Inspect residential properties under subordinate local laws and biosecurity synergies for dingoes, feral pigs or significant weeds in urban districts.</li> <li>Inspect Council staff and contractors operational activities to monitor adoption of prevention, surveillance, reporting and containment measures within high-risk areas or undertaking high-risk activities (i.e. conduct contractor inspections, clean downs and containment of new incursions at work sites or camps).</li> </ul>	Ongoing	Council officer has been authorised under the Biosecurity Act 2014.  Surveillance Program has been established and implemented.
		Implement compliance procedures under Local Laws as an alternative to compliance under the Biosecurity Act 2014.  • Declare all pests listed within the biosecurity plan (declared and non-declared) under local laws across urban and/or rural districts as defined by the PAG.  • Support urban district invasive pest plant and animal compliance through Local Laws.  • Ensure subordinate local laws and biosecurity synergies are implemented across urban and rural districts (i.e. Neem, Calotrope, keeping of dingoes etc) including health safety compliance where necessary (i.e. pigs in urban districts).	Ongoing	All Shire pests have been declared under local laws.  Local Laws have been adopted and implemented across urban areas.
		<ul> <li>Implement measures to support stakeholder Compliance under the Act.</li> <li>Implement and promote Council incentive programs to facilitate implementation of "reasonable and practical" catchment objectives, management of "Significant" pests and in accordance with (approved and</li> </ul>	Ongoing	Landholder incentive programs have been implemented and adopted across the LGA.

		registered) best practice pest plant and animal control measures to support stakeholder compliance across the LGA.  • Encourage QP&WS to implement the incentive program (good neighbour policy) for the management of dingoes moving outside of the park.  • Seek out and source external funding opportunities and corporate sponsorship to support catchment groups implementing incentive programs and / or targeting "significant" pests.  • Promote and support the release of state government biological controls (i.e. Parkinsonia, Rubber vine, Rabbits etc.).  • Establish an awards system linked to incentive programs for outstanding achievements in the LGA.		Available funding has been sought for landholders adopting incentive agreements and targeting significant pests.  State Government Bio-controls have been sourced, promoted and disseminated.  Awards system has been established.
		<ul> <li>Monitor, review and evaluate programs (Council and stakeholders) for compliance under the Act.</li> <li>Monitor Councils education and awareness program (including staff training) to ensure consistency with reasonably ought to know obligations (i.e. pest identification and understanding of GBO).</li> <li>Monitor Councils data collection and data management systems particularly for control programs, to ensure it is in an adequate format for transparent review and evaluation of programs and asset management outcomes.</li> <li>Monitor Council and stakeholder data (stakeholder surveys, pest maps, control program data and operational inspection data) to review and evaluate commitment to education, surveillance, prevention, containment and best practice in compliance with the Act.</li> <li>Monitor adoption of Councils landholder incentive programs to evaluate compliance across the LGA.</li> <li>PAG is to conduct an annual review and evaluation of catchment based commitment to roles and responsibilities within incentive agreements.</li> <li>PAG to conduct an annual review to evaluate the effectiveness of Council programs and actions to support ongoing improvements and stakeholder compliance under the Act.</li> <li>Council is to conduct an annual review to monitor and evaluate the effectiveness of Council programs (including incentive programs) and actions to support ongoing improvements and stakeholder compliance under the Act.</li> </ul>	Annually	Education material has been disseminated as defined in item 2 and relevant staff training is up to date.  Council's data collection and management systems have been established, implemented and are adequately transparent for review.  Landholder incentive agreements have been adopted among the greater LGA.  Section 6: Review and Evaluation has been complete by the PAG to determine levels of compliance across the LGA.  Council has reviewed annual program and budgets.
(s53) A Local Government must have a Biosecurity Plan for IBM in its LGA.	Implement "reasonable and practical" measures to ensure availability of Councils Biosecurity Plan.	<ul> <li>Submit the McKinlay Biosecurity Plan 2019 final draft for review, endorsement and adoption by Council.</li> <li>McKinlay Shire Biosecurity plan is to be made available for inspection, free of charge to members of the public in electronic (councils website) or written form at council's public office.</li> </ul>	Ongoing	Council Biosecurity plan is adopted and made available to the public.

# **Operational Program - Education and Awareness**

Table 42: Education and Awareness

# **Operational Program - Education and Awareness**

Includes education and awareness actions defined within Section 2: Strategic Programs. Actions support commitment to best practice measures for compliance with Local Government General Biosecurity Obligations ("Reasonably Ought to Know") under the Act.

Item No.	Management Obligation		Reasonable and Practical Action	Stakeholder	Communication Method	Timing	Performance Indicator
		Create oursesses for	Establish an education and awareness program targeting key stakeholders and communication methods.  Biosecurity Act (GBO) fact sheet.  Pest fact sheets.  Pest posters.  Restricted and Prohibited Matter obligations.  Catchment pest list.  Restricted and Prohibited biosecurity matter pest list.	Community, Visitors, Small Business, Transport Companies and Other	Council's website Facebook Email Public library Information centre Roadside signage	Annually	All relevant information has been made available to key stakeholder sectors listed, using communication platforms appropriate to the target audience.
	(s23) All persons who deal with Invasive Biosecurity	Create awareness of "reasonable and practical" measures to ensure stakeholders are aware of pests, their risks, impacts and General Biosecurity Obligations for management.	Establish an education and awareness program targeting key stakeholders and communication methods.  Biosecurity Act (GBO) fact sheet. Restricted and Prohibited matter obligations. Catchment pest list. Restricted and Prohibited biosecurity matter pest list.	All Landholders	Roadside signage Email PAG 1080 programs	January to April (Ongoing)	All relevant information has been disseminated to all landholders across the LGA using communication platforms as listed, appropriate to the target audience.
2	Matter, a carrier or carries out an activity posing a biosecurity risk has a General Biosecurity Obligation and must "reasonably ought to know".		<ul> <li>Pest fact sheets.</li> <li>Pest posters.</li> <li>Pest field guides.</li> <li>Pest maps.</li> <li>Pest animal SOP's and COP's.</li> </ul>	Council Supervisors, Operational Staff and Contractors	Email Contracts Toolbox talks	January to June (Ongoing)	All relevant information has been disseminated to supervisors, key staff and contractors using communication platforms appropriate to the target audience.
		Create awareness of "reasonable and practical" prevention measures to minimise the likelihood of spread by carriers or by carrying out an activity.	Establish an education program to promote awareness of operational prevention measures to prevent or minimise spread by high-risk carriers and activities.  Invasive Biosecurity Matter Hygiene Declarations.  Regional and local clean down sites.  Implementation of clean down protocol, practices and inspections of high-risk carriers (i.e. machinery, livestock, fodder, vehicles, visitors, hunters, pest	Community, Visitors, Small Business, Transport Companies and Other	Council's website Facebook Email Public library Information centre Roadside signage	Annually	Information has been disseminated to key stakeholders using communication platforms appropriate to the target audience.
			<ul> <li>contractors etc.).</li> <li>Property or site access signage.</li> <li>Removal of high-risk pests along high-risk access roads and holding paddocks.</li> <li>Stock holding periods for potentially contaminated stock.</li> <li>Best practice fodder containment (tarps) and feeding (designated area) measures.</li> <li>Restricted and Prohibited Matter spread prevention and reporting</li> </ul>	All Landholders	Email PAG 1080 programs	January to April (Ongoing)	Information has been disseminated to all landholders across the LGA using communication platforms appropriate to the target audience.

	responsibilities.				
	Promote awareness of high-risk pests, pathways, vectors, incursion areas associated with high-risk activities and likely spread triggers.  • High-risk pests or contaminants (i.e. P.acacia, Parthenium, GRT, Gamba, Sickle pod, Prohibited Matter etc.).  • High-risk pathways (i.e. state roads, local roads, property access roads).  • High-risk vectors or carriers (i.e. livestock, fodder, machinery, vehicles, tourists, hunters, or other carriers).  • High-risk incursion areas (i.e. roadsides, rest areas, tourist sites, stock yards, stock routes, stock feeding areas, stock water points, camp reserves etc.).  • High-risk activities (i.e. roadside slashing, road construction, earth works, tourism, the transport of fodder, cattle or contaminated thing).  • High-risk periods (i.e. post drought, flood, fire or post high-risk activity).	Council Supervisors, Operational Staff and Contractors	Email Contracts Toolbox talks	January to June (Ongoing)	Information has been disseminated to supervisors, key staff and contractors using communication platforms appropriate to the target audience.
	Establish an education program to promote awareness of surveillance and reporting measures through education programs for new or prohibited pests.  Promote Restricted and Prohibited matter obligations.  Promote pest alert list including reporting and containment protocol for potentially new or prohibited pests.  Promote Council pest identification and available mapping support services.  Promote regional and local clean down sites for high-risk carriers from high-risk areas.  Promote local law and biosecurity obligations and synergies (ie pigs in town, keeping of dingoes, responsible cat ownership).  Promote awareness of high-risk pests, pathways, vectors, incursion areas associated with high-risk activities and high-risk periods.	Community, Visitors, Small Business, Transport Companies and Other	Council's website Facebook Email Public library Information centre Roadside signage	Ongoing	Information has been disseminated across the LGA using communication platforms appropriate to the target audience.
Create awareness of "reasonable and practical" prevention, surveillance and reporting measures to minimise the likelihood of spread (entry and establishment) of potentially new or prohibited pests.	<ul> <li>Establish an education program to promote awareness of surveillance and reporting measures through education programs for new or prohibited pests.</li> <li>Promote Restricted and Prohibited matter obligations.</li> <li>Promote pest alert list including reporting and containment protocol for potentially new or prohibited pests.</li> <li>Promote Council pest identification and available mapping support services.</li> <li>Promote pest mapping (data collection) and monitoring among all stakeholders including landholders as part of on farm biosecurity plans.</li> <li>Promote regional and local clean down sites for high-risk carriers from high-risk areas.</li> <li>Promote implementation of prevention and surveillance measures such as clean downs and inspections during operational activities (mustering, road maintenance etc.).</li> <li>Promote awareness of high-risk pests, pathways, vectors, incursion areas associated with high-risk activities and high-risk periods (examples below).</li> <li>High-risk pests or contaminants (i.e. P.acacia, Parthenium, GRT, Gamba, Sickle pod, Prohibited Matter etc.).</li> <li>High-risk vectors or carriers (i.e. livestock, fodder, machinery, vehicles, tourists, hunters, or other carriers).</li> <li>High-risk activities (i.e. roadside slashing, road construction, earth works, tourism, the transport of fodder, cattle or contaminated thing).</li> <li>High-risk periods (i.e. post drought, flood, fire or post high-risk activity).</li> </ul>	All Landholders	Email PAG 1080 programs	January to April (Ongoing)	Information has been disseminated to all landholders across the LGA using communication platforms appropriate to the target audience.

		Establish an education program to promote awareness of surveillance and reporting measures through education programs for new or prohibited pests.  Promote Restricted and Prohibited matter obligations.  Promote pest alert list including reporting and containment protocol for potentially new or prohibited pests.  Promote Council pest identification and available mapping support services.  Promote regional and local clean down sites for high-risk carriers from high-risk areas.  Promote implementation of prevention, surveillance and reporting protocol such as clean downs and inspections within (RMPC, NDRRA etc.) State and local road maintenance activities to manage risk (entry, establishment, spread and liability) from new, Restricted or Prohibited Matter - as listed above in Item 1.  Promote awareness of high-risk pests, pathways, vectors, incursion areas associated with high-risk activities and high-risk periods (examples below).  High-risk pests or contaminants (i.e. P.acacia, Parthenium, GRT, Gamba, Sickle pod, Prohibited Matter etc.).  High-risk vectors or carriers (i.e. machinery, vehicles or other carriers).  High-risk incursion areas (i.e. roadsides, rest areas, tourist sites, camp reserves etc.).  High-risk periods (i.e. post drought, flood, fire or post high-risk activity).	Council Supervisors, Operational Staff and Contractors	Email Contracts Toolbox talks	January to June (Ongoing)	Information has been disseminated to supervisors, key staff and contractors using communication platforms appropriate to the target audience.
"r	Create awareness of "reasonable and practical" measures for preventing or minimising natural spread risk.  Create awareness of "reasonable and practical" best practice control measures to prevent or minimise (any and significant) adverse effects.	Establish an education program to promote awareness of landholder incentive programs inclusive of catchment based, site and property containment measures.  • Promote property Buffers and catchment management objectives (thresholds) for invasive pest plants.  • Promote control at critical focal points, critical habitats and along boundaries aligned with catchment management objectives (thresholds) for invasive pest animals.  Establish an education program to promote awareness of catchment based management objectives and best practice measures.  • Promote landholder (pest plant and pest animal) incentive programs and actions.  • Promote best practice Invasive pest plant management information (registered herbicides, approved methods, timing, data capture, cost per ha).  • Promote best practice Invasive pest animal welfare and human control information such as SOP's and COP's (approved methods, registered products, applications, timing, data capture, cost per animal).  • Promote catchment pest list, fact sheets, research, risk assessments and best practice management guides.  • Promote weed week among landholders across the LGA (similar to 1080 programs) which aims to incorporate annual support from a pest task force for those who have adopted agreements.	All Landholders	Email PAG 1080 programs	January to April (Ongoing)	Information has been disseminated to all landholders across the LGA using communication platforms appropriate to the target audience.
or			Council Contractors	Email Contracts Toolbox talks	January to June (Ongoing)	Information has been disseminated to supervisors, key staff and contractors using communication platforms appropriate to the target audience.
"r be			All Landholders	Landholder emails 1080 programs	January to April (Ongoing)	Information has been disseminated to all landholders across the LGA using communication platforms appropriate to the target audience.
m sig			Council Contractors	Email Contracts Toolbox talks	January to June (Ongoing)	Information has been disseminated to supervisors, key staff and contractors using communication platforms appropriate to the target audience.

		<ul> <li>Promote awareness of available training and licencing such as workshops, field days, forums which showcase best practice management herbicides and pesticide applications.</li> </ul>	All stakeholders	Email Facebook Other	Ongoing	Information has been disseminated across the LGA using communication platforms appropriate to the target audience.
	Create awareness of "reasonable and practical" measures and available services to support compliance with obligations under the Act.	Establish an education program to promote awareness of available programs, support services and program success.  Promote and maintain the Pest Advisory Group.  Promote access to relevant education material, training, accreditation and licencing among staff and stakeholders available through regional training programs, forums, workshops and extension field days (pest identification, GBO, best practice use of herbicides, pesticides, clean down practices etc.).  Promote Councils 5 year Biosecurity (weed and pest animal) programs.  Promote catchment management objectives, restricted and prohibited matter obligations.  Promote reasonable and practical landholder incentive programs (weeds and pest animals) to facilitate compliance with the Act. i.e. 1080 programs, scalp bounty, herbicides, applicators, purchase of bulk chemicals etc.  Promote pest identification and mapping services to support early detection and monitoring.  Promote Invasive Biosecurity Matter Hygiene Declaration.  Promote pest alert list for surveillance and reporting.  Promote local and regional clean down sites, protocol and practices among stakeholders, staff and contractors.  Promote funding opportunities for catchment groups implementing incentive programs and / or targeting "significant" pests.  Promote support for local projects and disseminate research and pest updates.  Promote and support the release of state government biological controls (i.e. Parkinsonia, Rubber vine, Rabbits etc.).  Promote weed week similar to 1080 programs.  Promote weed week similar to 1080 programs.  Promote relevant education and training is available and maintained among staff and stakeholders through regional training programs, forums, workshops and extension field days (pest identification, GBO, herbicides, pesticides, clean down practices etc.).	All Stakeholders	Council's website Facebook Public library Information centre Roadside signage Email PAG Contracts Toolbox talks Other	January to June (Ongoing)	Information has been disseminated across the LGA using communication platforms appropriate to the target audience.
	Create awareness of "reasonable and practical" measures to ensure availability of Councils Biosecurity Plan.	Promote availability of Councils Biosecurity Plan electronically and in hard copy at Councils public office.	All Stakeholders	Council's Office Council's website	Ongoing	The McKinlay Shire Biosecurity plan 2019 is made available to the public.

# **McKinlay Shire - Control Programs**

Control programs have been established from reasonable and practical actions defined in Section 4: Pest Programs to meet Local Government obligations, in compliance with the *Biosecurity Act 2014* and linking frameworks.

# **Invasive Pest Plants Program: Urban Districts (Local Government Lands and Trustee Reserves)**

Table 43: Invasive Pest Plants Program: Urban Districts

# Invasive Pest Plants Program: Urban Districts - Local Government Lands and Trustee Reserves - (Budget Item No. 3)

• Julia Creek Township (Town Common, Waste Facility, Sewer Facility and Horse Paddocks): Target Prickly acacia regrowth to protect clean areas, including the control of new or isolated invasive pest plants listed within the Biosecurity plan.

invasive pest plants listed within the Biosecurity plan.									
Management Obligation	Reasonable and Practical Actions	Performance Indicator							
(s23) All persons who deal with Invasive Biosecurity Matter, a carrier or carries out an activity posing a biosecurity risk has a General Biosecurity Obligation and must "reasonably ought to know".	Implement "reasonable and practical" measures to comply with ("reasonably ought to know") General Biosecurity Obligations.  • Map invasive pest plant populations to define and monitor the distribution and density on Council lands.	Pest communities are mapped to define distribution and density.							
(s23) Prevent or minimise the likelihood of spread (entry and	<ul> <li>Implement "reasonable and practical" prevention measures to minimise the likelihood of spread by carriers or by carrying out an activity.</li> <li>Implement property and /or site access biosecurity signage.</li> <li>Establish clean down sites and implement clean down protocol and practices.</li> <li>Remove high-risk pests along high-risk roads or areas posing risk by carriers.</li> <li>Prevent the deliberate keeping or intentional transport, sale, dispersal or disposal.</li> </ul>	Prevention measures (clean downs, site signage) have been implemented.  Risk of spread by carriers has been mitigated.							
establishment) by carriers or carrying out an activity (biosecurity event).	Implement "reasonable and practical" prevention, surveillance and reporting measures to minimise the likelihood of spread (entry and establishment) of potentially new or prohibited pests.  • Implement prevention, surveillance and reporting protocol for new Restricted or Prohibited Matter.  • Report and contain suspected Prohibited Matter or potentially new invasive biosecurity matter incursions.	New pest incursions reported to Councils Authorised Officer are mapped, contained and prevented from establishing on Council lands.							
(s23) Prevent or minimise the likelihood of spread (biosecurity risk) by natural processes and adverse effects (biosecurity event) to a biosecurity consideration.	Implement "reasonable and practical" measures for preventing or minimising natural spread risk.  Implement property and site containment measures for invasive pest plant incursions in accordance with catchment based management objectives.  Implement site containment measures: (for pests listed under Prevention, Eradication and Containment A only)  NA  Implement property containment measures: (All pests)  Implement a weed free, property boundary buffer zone to contain and minimise natural spread from outside of the property boundary: minimum of 40m from all boundaries, including minimum 10m either side of the bed and banks of a watercourse, 250m upstream from a property boundary.	Boundaries of Council lands are free of all pests.  Pests are not spreading outside of Council lands.							

### Implement "reasonable and practical" best practice control measures to prevent or minimise (any and significant) adverse effects.

• Target invasive pest plants listed as "Significant" (Prickly acacia) in accordance with catchment based management objectives.

### **Catchment Management Objectives:**

### Containment (B) - Outlier Management and Progressive Reduction; (Prickly acacia)

- o Take all reasonable and practical measures to remove scattered individuals or isolated outlier communities and contain a widespread population to a core, designated area at a property level. Progressively reduce the core, designated area to minimise spread risk (by carriers and natural processes) from a contained area or the property boundary and reduce impacts to priority assets (biosecurity considerations).
- Implement catchment management objectives in accordance with legislated requirements and best practice management (registered herbicides, approved methods and applications, timing, cost benefit, etc.).

Catchment management objectives have been implemented to minimise ("Significant" or "any") risk of spread and impacts.

### **Best Practice Management:**

Target Prickly acacia seed trees to prevent seed dispersal and remove regrowth to protect clean areas.

### **Basal Bark Applications**

- o Adopt basal bark applications for isolated Prickly acacia, low density prickly acacia communities <50mm or where adjacent to a water source.
- o Read pest fact sheets and herbicide product label to ensure consistency with approved methods and registered applications.
- o Apply basal bark applications (Access & Diesel) to the trunk of Prickly acacia plants <100mm @ 60:1 to a height of 30cm, to the point of run off.
- o Apply herbicide applications higher up the trunk for Prickly acacia plants 50mm-150mm diameter.
- o Contain pest communities to core areas of plants >100mm 150mm, in which cut and paste, granular products or mechanical control may be required pending distribution, density and site suitability.

Registered products and approved methods were implemented in accordance with product labels and no misuse or off target impacts reported. Best practice measures are

implemented as described.

Kill rates observed are >80%.

### **Granular Applications**

- o Adopt hand applied granular applications (Graslan) for large isolated Prickly acacia or localised medium to high density Prickly acacia communities which are not located near a water source.
- o Read pest fact sheets and herbicide product label to ensure consistency with approved methods and registered applications.
- o Adopt aerial applied granular applications (Graslan) for widespread isolated Prickly acacia >1.5m (helidrop) or widespread and high density Prickly acacia communities (fixed wing).
- o Apply Graslan herbicide applications according to the plant size, label rate and site suitability to minimise herbicide movement and off target damage.
- o Apply to Prickly acacia at a rate of 1.5 gm/m2.

(s48) Local Government must ensure IBM is managed within its LGA, in compliance with the Act. (GBO, restricted matter categories and prohibited matter responsibilities).

(s23) Prevent or minimise adverse

effects (any and significant) to a

biosecurity consideration.

• Collect invasive pest plant control data in an adequate format for transparent asset management review and evaluation of council funded programs.

Control data has been collected, collated and provided in a format appropriate for transparent review and evaluation of council programs across Council lands.

Item No	Catchment Management Area	Target Area	Pest	Catchment Management Objective	Best Practice Control Methods	Timing	Plant, Labour And Materials	Unit	Costing	Quantity	Sub Total	Oncost	Totals	Budget
							Vehicle and Operator	hr						
2	Urban Districts (Local Government	Julia Creek - waste facility, sewer	Prickly acacia	Containment (B) - Outlier Management	Basal bark applied	September to	(Knapsack)	km						
3	Lands and Trustee Reserves)	facility and horse paddocks	(regrowth)	and Progressive Reduction	herbicide applications	December	Access (5ltr)	ltr						
							Diesel	ltr						

# **Invasive Pest Plants Program: Rural Districts (Local Government Lands and Trustee Reserves)**

Table 44: Invasive Pest Plants Program: Rural Districts

# Invasive Pest Plants Program: Rural Districts - Local Government Lands and Trustee Reserves - (Budget Item No. 4)

- Julia Creek Town Common & Julia Creek DPI paddocks: (Prickly acacia seed trees and regrowth to establish and protect clean areas)
- Sedan Dip Reserve: (Rubber vine & Calotrope outlier control and containment)
- Nelia Reserve: (Prickly acacia remaining seed trees and regrowth to protect clean areas)
- McKinlay Reserve: (Mesquite and Neem in the McKinlay River regrowth to protect clean areas)
- McKinlay Oorindi Reserve: (Mesquite and Prickly acacia control of seed trees and regrowth to establish clean areas)
- Kynuna Reserve: (Prickly acacia and Mesquite regrowth to protect clean areas)

\*These programs aim to control outliers, seed trees and regrowth to contain spread, establish clean areas and progressively reduce core areas. Programs also include the control of new or isolated invasive pest plants listed within the Biosecurity plan.

Management Obligation	Reasonable and Practical Actions	Performance Indicator
(s23) All persons who deal with Invasive Biosecurity Matter, a carrier or carries out an activity posing a biosecurity risk has a General Biosecurity Obligation and must "reasonably ought to know".	Implement "reasonable and practical" measures to comply with ("reasonably ought to know") General Biosecurity Obligations.  • Map invasive pest plant populations to define and monitor the distribution and density on Council lands.	Pest communities are mapped to define distribution and density.
(s23) Prevent or minimise the likelihood of spread (entry and establishment) by carriers or carrying		Prevention measures (clean downs, site signage) have been implemented.  Risk of spread by carriers has been mitigated.
out an activity (biosecurity event).	<ul> <li>Implement "reasonable and practical" prevention, surveillance and reporting measures to minimise the likelihood of spread (entry and establishment) of potentially new or prohibited pests.</li> <li>Implement prevention, surveillance and reporting protocol for new Restricted or Prohibited Matter.</li> <li>Report and contain suspected Prohibited Matter or potentially new invasive biosecurity matter incursions.</li> </ul>	New pest incursions reported to Councils Authorised Officer are mapped, contained and prevented from establishing on Council lands.
(s23) Prevent or minimise the likelihood of spread (biosecurity risk) by natural processes and adverse effects (biosecurity event) to a biosecurity consideration.	Implement "reasonable and practical" measures for preventing or minimising natural spread risk.  Implement property and site containment measures for invasive pest plant incursions in accordance with catchment based management objectives.  Implement site containment measures: (for pests listed under Prevention, Eradication and Containment A only)  Calotrope, Mesquite, Neem, Rubber vine (Containment A – Intensive Management).  Implement property containment measures: (All pests)  Implement a weed free, property boundary buffer zone to contain and minimise natural spread from outside of the property boundary: minimum of 40m from all boundaries, including minimum 10m either side of the bed and banks of a watercourse, 250m upstream from a property boundary.	Calotrope, Mesquite, Neem, Rubber vine have been contained to core, designated areas.  Boundaries of Council lands are free of all pests.  Pests are not spreading outside of Council lands.

### Implement "reasonable and practical" best practice control measures to prevent or minimise (any and significant) adverse effects. • Target invasive pest plants listed as "Significant" (Prickly acacia and Rubber vine) in accordance with catchment based management objectives. **Catchment Management Objectives:** Containment A - Intensive Management; (Calotrope, Mesquite, Neme, Rubber vine) o Take all reasonable and practical measures to contain a localised population within a designated area. Intensively reduce the distribution, density and reproductive ability of the contained, localised population with the aim of progressing to eradication. Containment (B) - Outlier Management and Progressive Reduction; (Prickly acacia, Mesquite - Kyuna only) o Take all reasonable and practical measures to remove scattered individuals or isolated outlier communities and contain a widespread population to a core, designated area at a property level. Progressively reduce the core, designated area to minimise spread risk (by carriers and natural processes) from a contained area or the property boundary and reduce impacts to priority assets (biosecurity considerations). Catchment management objectives have been implemented to minimise Containment (C) - Asset Protection and Impact Reduction; (Prickly acacia – Nelia only) ("Significant" or "any") risk of spread o Take all reasonable and practical measures to contain a widespread population and establish pest free areas at a property level. Minimise and impacts. spread risk (by carriers and natural processes) from a contained area or the property boundary and protect pest free areas and priority assets (biosecurity considerations). Pests listed for Eradication and Containment A. have been contained • Implement catchment management objectives in accordance with legislated requirements and best practice management (registered herbicides, and reduced in distribution and density. (s23) Prevent or minimise adverse approved methods and applications, timing, cost benefit, etc.). effects (any and significant) to a Registered products and approved biosecurity consideration. methods were implemented in **Best Practice Management: Basal Bark** Applications accordance with product labels and no misuse or off target impacts reported. o Adopt basal bark applications for isolated plants, low density communities <50mm or where adjacent to a water source. Read pest fact sheets and herbicide product label to ensure consistency with approved methods and registered applications. o Apply basal bark applications (Access & Diesel) to the trunk of Calotrope, Mesquite, Neme, Rubber vine and Prickly acacia <50mm @ 60:1 to a Best practice measures are implemented as described. height of 30cm, to the point of run off. o Apply herbicide applications higher up the trunk for Mesquite and Prickly acacia plants 50mm-100mm diameter. o Contain pest communities to core areas of plants >100mm - 150mm, in which cut and paste, granular products or mechanical control may be Kill rates observed are >80%. required pending distribution, density and site suitability. **Granular Applications** o Adopt hand applied granular applications (Graslan) for large isolated Prickly acacia or localised medium to high density Prickly acacia communities which are not located near a water source. o Read pest fact sheets and herbicide product label to ensure consistency with approved methods and registered applications. o Adopt aerial applied granular applications (Graslan) for widespread isolated Prickly acacia >1.5m (helidrop) or widespread and high density Prickly acacia communities (fixed wing). o Apply to Prickly acacia and Rubber vine at a rate of 1.5 gm/m2. o Apply Graslan herbicide applications according to the plant size, label rate and site suitability to minimise herbicide movement and off target damage. (s48) Local Government must ensure Control data has been collected, collated IBM is managed within its LGA, in and provided in a format appropriate for compliance with the Act. (GBO, Collect invasive pest plant control data in an adequate format for transparent asset management review and evaluation of council funded programs. transparent review and evaluation of restricted matter categories and council programs across Council lands.

prohibited matter responsibilities).

Item No	Catchment Management Area	Target Area	Pest	Catchment Management Objective	Best Practice Control Methods	Timing	Plant, Labour And Materials	Unit	Costing	Quantity	Sub Total	Oncost	Totals	Budget
	Lower Cloncurry	Julia Creek Town Common	Prickly acacia (regrowth)	Containment (B):				hr						
	Lower Cloncurry	Julia Creek DPI paddocks	Prickly acacia (regrowth and targeted control of stage 3)	Containment (B):			Vehicle and Operator (Knapsack)	km						
	Lower Cloncurry	Sedan Dip Reserve	Rubber vine & Calotrope	Containment A:	Basal bark and granular herbicide applications	September to December	Access (5ltr)	ltr						
4	Flinders / Saxby	Nelia Reserve	Prickly acacia (target all seed trees by end of 2019 and regrowth there after)	Containment (C):			Diesel	ltr						
	Upper Cloncurry	McKinlay Reserve	Mesquite and Neem	Containment A:			Aerial Graslan Application (Helidrop)	hr						
	Upper Cloncurry	McKinlay Oorindi Reserve	Mesquite and Prickly acacia (seed trees and regrowth)	Containment A: Mesquite Containment (B): Prickly acacia			Graslan	kg						
	Eyre / Diamentina	Kynuna Reserve	Prickly acacia and Mesquite (regrowth)	Containment (B):			Grasian							

# **Invasive Pest Plants Program: Rural Districts (Stock Routes)**

Table 45: Invasive Pest Plants Program: Rural Districts (Stock Routes)

# Invasive Pest Plants Program: Rural Districts – Stock Routes - (Budget Item No. 5)

• All Stock Routes within the Local Government Area: Targeting Prickly acacia at water points, regrowth to protect clean areas of stock routes and other operational and control measures (in collaboration with DNRM) for seed spread mitigation. This program also includes all new or isolated invasive pest plants listed within the Biosecurity plan.

(in collaboration with DNR	M) for seed spread mitigation. This program also includes all new or isolated invasive pest plants listed within the Biosecurity plan.	
Management Obligation	Reasonable and Practical Actions	Performance Indicator
(s23) All persons who deal with Invasive Biosecurity Matter, a carrier or carries out an activity posing a biosecurity risk has a General Biosecurity Obligation and must "reasonably ought to know".	Implement "reasonable and practical" measures to comply with ("reasonably ought to know") General Biosecurity Obligations.  • Map invasive pest plant populations to define and monitor the distribution and density on Council lands.	Pest communities are mapped to define distribution and density.
(s23) Prevent or minimise the likelihood of spread (entry and establishment) by carriers or carrying out an activity (biosecurity event).	Implement "reasonable and practical" prevention measures to minimise the likelihood of spread by carriers or by carrying out an activity.  Use Invasive Biosecurity Matter Hygiene Declarations for livestock entering or exiting stock route corridors.  Take reasonable and practical measures to minimise movement of contaminated livestock containing Prickly acacia seed.  (*DNR is to implement reasonable and practical measures to minimise livestock spreading Prickly acacia seed from stock routes).  Implement property and /or site access biosecurity signage.  Establish clean down sites and implement clean down protocol and practices.  Remove high-risk pests along high-risk roads or areas posing risk by carriers.  Prevent the deliberate keeping or intentional transport, sale, dispersal or disposal.	Prevention measures (clean downs, site signage, stock holding periods/decontamination measures etc.) have been implemented.  Risk of spread by carriers has been mitigated.
out an activity (bioseculity event).	Implement "reasonable and practical" prevention, surveillance and reporting measures to minimise the likelihood of spread (entry and establishment) of potentially new or prohibited pests.  Implement prevention, surveillance and reporting protocol for new Restricted or Prohibited Matter.  Report and contain suspected Prohibited Matter or potentially new invasive biosecurity matter incursions.	New pest incursions reported to Councils Authorised Officer are mapped, contained and prevented from establishing on Council lands.
(s23) Prevent or minimise the likelihood of spread (biosecurity risk) by natural processes and adverse effects (biosecurity event) to a biosecurity consideration.	Implement "reasonable and practical" measures for preventing or minimising natural spread risk.  Implement property and site containment measures for invasive pest plant incursions in accordance with catchment based management objectives.  Implement site containment measures: (for pests listed under Prevention, Eradication and Containment A only)  NA  Implement property containment measures: (All pests)  Implement a weed free, property boundary buffer zone to contain and minimise natural spread from outside of the property boundary: minimum of 40m from all boundaries, including minimum 10m either side of the bed and banks of a watercourse, 250m upstream from a property boundary. (*DNR is to implement reasonable and practical measures to minimise natural seed spread outside of stock routes).	Boundaries of Stock routes are free of all pests.  Pests are not spreading outside of Stock route reserves.
(s23) Prevent or minimise adverse effects (any and significant) to a biosecurity consideration.	<ul> <li>Implement "reasonable and practical" best practice control measures to prevent or minimise (any and significant) adverse effects.</li> <li>Target invasive pest plants listed as "Significant" (Prickly acacia) in accordance with catchment based management objectives.</li> <li>Catchment Management Objectives:         <ul> <li>Containment (B) - Outlier Management and Progressive Reduction; (Prickly acacia)</li> <li>Take all reasonable and practical measures to remove scattered individuals or isolated outlier communities and contain a widespread population to a core, designated area at a property level. Progressively reduce the core, designated area to minimise spread risk (by carriers and natural processes) from a contained area or the property boundary and reduce impacts to priority assets (biosecurity considerations).</li> </ul> </li> <li>Containment (C) - Asset Protection and Impact Reduction; (Prickly acacia – Flinders / Saxby Only)</li> <li>Take all reasonable and practical measures to contain a widespread population and establish pest free areas at a property level. Minimise spread risk (by carriers and natural processes) from a contained area or the property boundary and protect pest free areas and priority assets</li> </ul>	Catchment management objectives have been implemented to minimise ("Significant" or "any") risk of spread and impacts.  Registered products and approved methods were implemented in accordance with product labels and no misuse or off target impacts reported.

(biosecurity considerations).

• Implement catchment management objectives in accordance with legislated requirements and best practice management (registered herbicides, approved methods and applications, timing, cost benefit, etc.).

Best practice measures are implemented as described.

Kill rates observed are >80%.

### **Best Practice Management:**

Target Prickly acacia seed trees at water points to prevent seed dispersal and remove regrowth to protect clean areas.

### **Basal Bark Applications**

- o Adopt basal bark applications for isolated Prickly acacia, low density Prickly acacia communities <50mm or where adjacent to a water source.
- o Read pest fact sheets and herbicide product label to ensure consistency with approved methods and registered applications.
- o Apply basal bark applications (Access & Diesel) to the trunk of Prickly acacia plants <100mm @ 60:1 to a height of 30cm, to the point of run off.
- o Apply herbicide applications higher up the trunk for Prickly acacia plants 50mm-150mm diameter.
- o Contain pest communities to core areas of plants >100mm 150mm, in which cut and paste, granular products or mechanical control may be required pending distribution, density and site suitability.

### **Granular** Applications

- o Adopt hand applied granular applications (Graslan) for large isolated Prickly acacia or localised medium to high density Prickly acacia communities which are not located near a water source.
- o Read pest fact sheets and herbicide product label to ensure consistency with approved methods and registered applications.
- o Adopt aerial applied granular applications (Graslan) for widespread isolated Prickly acacia >1.5m (helidrop) or widespread and high density Prickly acacia communities (fixed wing).
- o Apply Graslan herbicide applications according to the plant size, label rate and site suitability to minimise herbicide movement and off target damage.
- o Apply to Prickly acacia at a rate of 1.5 gm/m2.

(s48) Local Government must ensure IBM is managed within its LGA, in compliance with the Act. (GBO, restricted matter categories and prohibited matter responsibilities).

• Collect invasive pest plant control data in an adequate format for transparent asset management review and evaluation of council funded programs.

Control data has been collected, collated and provided in a format appropriate for transparent review and evaluation of council programs across Council lands.

Item No	Catchment Management Area	Target Area	Pest	Catchment Management Objective	Best Practice Control Methods	Timing	Plant, Labour And Materials	Unit	Costing	Quantity	Sub Total	Oncost	Totals	Budget
				Vehicle and Operator hr	hr									
			Prickly acacia	Containment (B):			(Knapsack)	km						
5	All Catchments	All Stock Routes	(Seed trees at water points and	Containment (C): (Flinders / Saxby	Basal bark and Granular herbicide applications	September to December	Access (5ltr)	ltr						
			regrowth)	vth) Catchment Only)	oppor		Diesel	ltr						
							Graslan	kg						

# **Invasive Pest Plants Program: Rural Districts (Rural Roads)**

Table 46: Invasive Pest Plants Program: Rural Districts (Rural Roads)

# Invasive Pest Plants Program: Rural Districts - Rural Roads - (Budget Item No. 6)

• Local Government Road Reserves: Targeting Prickly acacia regrowth to protect clean areas within the road reserve. This program also includes all new or isolated invasive pest plants listed within the Biosecurity plan.

Management Obligation	Reasonable and Practical Actions	Performance Indicator
(s23) All persons who deal with Invasive Biosecurity Matter, a carrier or carries out an activity posing a biosecurity risk has a General Biosecurity Obligation and must "reasonably ought to know".	Implement "reasonable and practical" measures to comply with ("reasonably ought to know") General Biosecurity Obligations.  • Map invasive pest plant populations to define and monitor the distribution and density on Council road reserves.	Pest communities are mapped to define distribution and density.
(s23) Prevent or minimise the likelihood of spread (entry and establishment) by carriers or	Implement "reasonable and practical" prevention measures to minimise the likelihood of spread by carriers or by carrying out an activity.  Use Invasive Biosecurity Matter Hygiene Declarations for livestock grazing (entering or exiting) road corridors.  Take reasonable and practical measures to minimise livestock movement of Prickly acacia seed.  Implement property and /or site access biosecurity signage.  Establish clean down sites and implement clean down protocol and practices.  Remove high-risk pests along high-risk roads or areas posing risk by carriers.  Prevent the deliberate keeping or intentional transport, sale, dispersal or disposal.	Prevention measures (clean downs, site signage) have been implemented.  Risk of spread by carriers has been mitigated.
carrying out an activity (biosecurity event).	Implement "reasonable and practical" prevention, surveillance and reporting measures to minimise the likelihood of spread (entry and establishment) of potentially new or prohibited pests.  Implement prevention, surveillance and reporting protocol for new Restricted or Prohibited Matter.  Report and contain suspected Prohibited Matter or potentially new invasive biosecurity matter incursions.	New pest incursions reported to Councils Authorised Officer are mapped, contained and prevented from establishing on Council lands.
(s23) Prevent or minimise the likelihood of spread (biosecurity risk) by natural processes and adverse effects (biosecurity event)	Implement "reasonable and practical" measures for preventing or minimising natural spread risk.  Implement property and site containment measures for invasive pest plant incursions in accordance with catchment based management objectives.  Implement site containment measures: (for pests listed under Prevention, Eradication and Containment A only)  Widespread Prickly acacia communities are contained to core designated areas.  Prickly acacia seed trees are removed from 30m road reserves.	Prickly acacia seed trees have been removed from rural road reserves.  Boundaries of road reserves are free of all pests.
to a biosecurity consideration.	Implement <u>property</u> containment measures: (All pests)  o Implement a weed free, property boundary buffer zone to contain and minimise natural spread from outside of the property boundary:	Pests are not spreading outside of Council road reserves.
	Implement "reasonable and practical" best practice control measures to prevent or minimise (any and significant) adverse effects.  • Target invasive pest plants listed as "Significant" (Prickly acacia) in accordance with catchment based management objectives.	Catchment management objectives have been implemented to minimise ("Significant" or "any") risk of spread and
(s23) Prevent or minimise adverse effects (any and significant) to a biosecurity consideration.	Catchment Management Objectives:  Containment (B) - Outlier Management and Progressive Reduction; (Prickly acacia)  Take all reasonable and practical measures to remove scattered individuals or isolated outlier communities and contain a widespread population to a core, designated area at a property level. Progressively reduce the core, designated area to minimise spread risk (by carriers and natural processes) from a contained area or the property boundary and reduce impacts to priority assets (biosecurity considerations).  Containment (C) - Asset Protection and Impact Reduction; (Prickly acacia – Flinders / Saxby Only)  Take all reasonable and practical measures to contain a widespread population and establish pest free areas at a property level. Minimise spread risk (by carriers and natural processes) from a contained area or the property boundary and protect pest free areas and priority assets	impacts.  Registered products and approved methods were implemented in accordance with product labels and no misuse or off target impacts reported.  Best practice measures are implemented as

(biosecurity considerations). • Implement catchment management objectives in accordance with legislated requirements and best practice management (registered herbicides, Kill rates observed are >80%. approved methods and applications, timing, cost benefit, etc.). **Best Practice Management:** Target Prickly acacia seed trees to prevent seed dispersal and remove regrowth to protect clean areas. **Basal Bark** Applications o Adopt basal bark applications for isolated Prickly acacia, low density Prickly acacia communities <50mm or where adjacent to a water source. o Read pest fact sheets and herbicide product label to ensure consistency with approved methods and registered applications. o Apply basal bark applications (Access & Diesel) to the trunk of Prickly acacia plants <100mm @ 60:1 to a height of 30cm, to the point of run off. o Apply herbicide applications higher up the trunk for Prickly acacia plants 50mm-150mm diameter. o Contain pest communities to core areas of plants >100mm – 150mm, in which cut and paste, granular products or mechanical control may be required pending distribution, density and site suitability. (s48) Local Government must ensure IBM is managed within its Control data has been collected, collated LGA, in compliance with the Act. • Collect invasive pest plant control data in an adequate format for transparent asset management review and evaluation of council funded programs. and provided in a format appropriate for (GBO, restricted matter categories transparent review and evaluation of and prohibited matter council programs across Council lands. responsibilities).

Item No	Catchment Management Area	Target Area	Pest	Catchment Management Objective	Best Practice Control Methods	Timing	Plant, Labour And Materials	Unit	Costing	Quantity	Sub Total	Oncost	Totals	Budget
	Lower Cloncurry	Baroona- Taldora Julia Ck-Old Ntn–Baroona Dalgonally Lane		Containment (B):			Vehicle and Operator (Knapsack)	hr km						
6	Flinders / Saxby	Julia Creek-Punch Bowl Punch Bowl-Malpas Nelia –Bunda	Prickly acacia	Containment (C): (Flinders / Saxby Catchment Only)	Basal bark herbicide applications	September to December	Access (5ltr)	ltr						
	Upper Cloncurry	Gilliat Mckinlay Mckinlay-Cannington					Diesel	ltr						

# Invasive Pest Animals Program: Urban Districts (Local Government Lands, Trustee Reserves and Residential Local Law Compliance)

Table 47: Pest Animals Program: Urban Districts

# Pest Animals Program: Urban Districts (Local Government Lands, Trustee Reserves and Residential Local Law Compliance) - (Budget Item No. 7 & 8)

- Urban Pest Animal Compliance within the Community: Targeting Feral pigs, Dingoes and Cat ownership in the community in compliance with local laws and the Biosecurity Act 2014.
- Urban Pest Animal Control on Council Lands: Targeting asset protection and impact reduction associated with Singapore ants in council owned residential dwellings, lands, parks and reserves

reserves.		
Management Obligation	Reasonable and Practical Actions	Performance Indicator
(s23) All persons who deal with Invasive Biosecurity Matter, a carrier or carries out an activity posing a biosecurity risk has a General Biosecurity Obligation and must "reasonably ought to know".	Implement "reasonable and practical" measures to comply with ("reasonably ought to know") General Biosecurity Obligations.  • Implement surveillance measures to define and monitor the distribution and density of pest animal populations throughout the community and Council lands.  • Support Councils education and awareness program to ensure all stakeholders within the community are aware of pests, their risks (i.e. disease), impacts and General Biosecurity Obligations (i.e. keeping of restricted matter such as Dingoes and Feral pigs).  • Ensure Council officers (local laws/pests officers) are aware of Authorised officer powers under Local Laws and surveillance programs under the Biosecurity Act 2014, including (but not limited to) processes for entry, seizure, animal welfare and human control.	Urban pest animals are mapped to define distribution on Council lands.  Urban pests and permits within the community are defined and recorded on Councils system.  Council's cat and dog register is maintained.  Authorised officers have supported implementation of a community education and awareness program.  Authorised officers are aware of compliance procedures.
(s23) Prevent or minimise the likelihood of spread (entry and	Implement "reasonable and practical" prevention measures to minimise the likelihood of spread by carriers or by carrying out an activity.  • Prevent the deliberate keeping or intentional transport, sale, dispersal or disposal.  Implement "reasonable and practical" prevention, surveillance and reporting measures to minimise the likelihood of spread (entry and establishment)	Risk of spread by carriers has been mitigated through local law compliance procedures.  New pest incursions identified or reported to Councils Authorised
establishment) by carriers or carrying out an activity (biosecurity event).	<ul> <li>of potentially new or prohibited pests.</li> <li>Implement prevention, surveillance and reporting protocol for new Restricted or Prohibited Matter.</li> <li>Report and contain suspected Prohibited Matter or potentially new invasive biosecurity matter incursions.</li> </ul>	Officer are mapped / recorded, contained and managed in accordance with Local Laws and/or the Biosecurity Act 2014.
(s23) Prevent or minimise the likelihood of spread (biosecurity risk) by natural processes and adverse effects (biosecurity event) to a biosecurity consideration.	Implement "reasonable and practical" measures for preventing or minimising natural spread risk.  • Implement property and site containment measures for invasive pest animal incursions in accordance with catchment based management objectives.  • Implement compliance across urban districts in the community under local laws to support biosecurity synergies (i.e. keeping of dingoes etc) including health safety compliance where necessary (i.e. pigs in urban districts) to prevent risk and impacts.  • Contain pest animals spread risk from Council lands.	Pest animal incursions and spread risk has been removed within the urban community.  Pest animal spread risk has been mitigated on Council lands.
	Implement "reasonable and practical" best practice control measures to prevent or minimise (any and significant) adverse effects.  • Target invasive pest plants listed as "Significant" (Feral pig and Singapore ants) in accordance with catchment based management objectives.	Catchment management objectives have been implemented to minimise ("Significant" or "any")
(s23) Prevent or minimise adverse effects (any and significant) to a biosecurity consideration.	Catchment Management Objectives:  Prevention; (Dingoes)  O Take all reasonable and practical measures to prevent the entry of new Invasive Biosecurity Matter into the Local Government Area or catchment management area.	risk of spread and impacts.  Local Laws compliance procedures are implemented for urban district pest animals kept in the community
	Containment A - Intensive Management; (Feral Pigs)  O Take all reasonable and practical measures to contain a localised population within a designated area. Intensively reduce the distribution, density and reproductive ability of the contained, localised population with the aim of progressing to eradication.	and records are collected and collated.

### Containment (C) - Asset Protection and Impact Reduction; (Feral Cats and Singapore ants)

- Take all reasonable and practical measures to contain a widespread population and establish pest free areas at a property level. Minimise spread
  risk (by carriers and natural processes) from a contained area or the property boundary and protect pest free areas and priority assets (biosecurity
  considerations).
- Implement catchment based management objectives for all invasive pest animals in accordance with pest animal welfare legislation and best practice management (approved methods, registered products and applications, timing, cost benefit, etc.).

# Registered products and approved methods were implemented in accordance with product labels and no misuse or off target impacts reported.

Best practice measures are implemented as described.

### **Best Practice Management:**

### Local Laws Compliance - (Item 8)

Implement compliance within the community under local laws to support biosecurity synergies (i.e. keeping of dingoes etc) including health safety compliance where necessary (i.e. pigs in urban districts) to prevent risk and impacts.

### Feral Pig ("Significant "Pest)

Implement compliance program under local laws to prevent health safety risk in the community where necessary. Remove all feral pig populations from within the urban community (under local laws) to prevent disease risk.

### o Dingo

Implement compliance programs under local laws to support biosecurity synergies (3: not to be distributed or disposed 4: not to be moved, 5: not to be kept, 6: not to be fed) within the community where necessary.

Remove Dingoes from within the urban community (under local laws) unless a permit is obtained.

#### o Feral Cat

Implement compliance programs under local laws to support to support responsible cat ownership.

Take all reasonable and practical measures to (trap) control and contain domestic / feral cat populations.

### Pest Animals on Council lands - (Item 9)

### Singapore ants ("Significant" Pest)

Take all reasonable and practical measures to (bait) control and contain Singapore ant populations to establish pest free areas and minimise spread risk (Council dwellings & reserves).

Ensure insecticide applications are consistent with registered product labels and approved application methods.

Compliance and control data has been collected, collated and provided in a format appropriate for transparent review and evaluation of council programs across Council lands.

Dog and cat registration data is being collected and maintained.

# (s48) Local Government must ensure IBM is managed within its LGA, in compliance with the Act. (GBO, restricted matter categories and prohibited matter responsibilities).

- Collect invasive pest animal control data in an adequate format for transparent asset management review and evaluation of council funded programs.
- Collect and maintain local cat and dog registrations on Council systems.
- Collect and collate compliance data.

Item No	Catchment Management Area	Target Area	Pest	Catchment Management Objective	Best Practice Control Methods	Timing	Plant, Labour And Materials	Unit	Costing	Quantity	Sub Total	Oncost	Totals	Budget
		Community residents:	Dingos	Prevention	Local Laws compliance targeting Feral pigs and Cat ownership in									
7	Urban Districts	(Julia Creek, McKinlay, Kynuna and Nelia	Feral Pigs	Containment (A)	residential areas including the keeping and feeding of dingos	Ongoing	Operational Program (Local Laws / Animal	Ор	Operational Budget (Local Lav budget)			s / Animal Control	NA	
		Townships)	Feral/Domestic Cats	Containment (C)	without a permit under the Biosecurity Act 2014		Control Services)							
8	Urban Districts	Local Government Lands and Trustee Reserves: (Julia Creek, McKinlay, Kynuna and Nelia Townships)	Singapore ants	Containment (C)	Pest control insecticide applications for Council owned housing, parks and reserves.	Ongoing	Operational Program (Pest Control Services)		Operatio	nal Budge	t (Pest Con	trol budge	et)	NA

# **APPENDIX 8: MCKINLAY SHIRE LANDHOLDER INCENTIVE PROGRAMS**

### **Background to Invasive Pest Plant and Animal Incentive Programs**

The McKinlay Shire Landholder Incentive Programs have been establish to facilitate a reasonable and practical level of commitment, for the effective management of invasive biosecurity matter across the Local Government Area, in compliance with obligations listed under the *Biosecurity Act 2014*.

The Landholder Incentive Programs have been developed through the collective input of obligated landholders from all sectors across the Local Government Area (McKinlay Shire Pest Advisory Group).

The programs consist of agreed, reasonable and practical (feasible and achievable) operational and on ground actions, collated from Sections 2, 3 and 4 of the plan to form programs and voluntary agreements among obligated stakeholders.

Programs are delivered through voluntary agreements and incentivised through Local Government budgets to reward the (ownership, adoption and commitment) due diligence of active landholders with best practice tools, services or economic reward. Additionally existing programs (i.e. 1080 and bounty programs) are supported by best practice methodology to maximise outcomes from current Local Government incentive investments.

Landholder incentive programs and agreements create a "carrot before the stick" approach and a preliminary alternative to Local Government compliance tools and powers listed under the Act.

Incentive programs and agreements will provide an ideal tool for monitoring compliance and directing biosecurity investments to achieve effective management of invasive biosecurity matter among all landholders across the Local Government Area, in compliance with obligations listed under the *Biosecurity Act 2014*.

Variations to incentive programs or use of agreements can be applied as multi species programs, single species programs, companies, single properties and or incorporate differing incentives to achieve obligations or a particular management objective at a catchment or property level.

It is envisaged that Landholder incentive agreements, accompanied by the Local Government Area Pest Alert List, Invasive Biosecurity Matter Hygiene Declaration and priority pest fact sheets will also facilitate (s48 and s23) integrated links to responsibilities with On Farm Biosecurity Plans in the Local Government Area.

McKinlay Shire Landholder Incentive Programs includes:

- Pest Plant Incentive Program (registered and approved herbicides, applicators and funding support).
- Pest Animal Incentive Program (1080 service, aerial support, scalp bounties and funding support).

# McKinlay Shire Council Invasive Pest Plants Incentive Program

The McKinlay Shire Invasive Pest Plant Incentive Program has been established to facilitate a (shared) reasonable and practical level of commitment for the effective management of invasive pest plants across the Local Government Area.

The Invasive Pest Plant Incentive Program has been developed through the collective input of obligated landholders from across the Local Government Area (McKinlay Shire Pest Advisory Group) during the McKinlay Shire Biosecurity Plan 2019 consultation and planning process (Sections 2, 3 and 4).

The Program defines agreed, reasonable and practical (feasible and achievable) actions to set clear direction among all landholders to effectively manage the risk and impacts of invasive pest plants under a multi species, catchment based prevention, containment and management system, which is consistent with obligations listed under the *Biosecurity Act 2014* and linking overarching frameworks.

# Responsibilities under the *Biosecurity Act 2014*:

- General Biosecurity Obligation (s23): All persons who deals with Invasive Biosecurity Matter or a carrier, or carries out an activity that poses or is likely to pose a biosecurity risk, if the person knows or reasonably ought to know, has a General Biosecurity Obligation. Obligated persons must take all reasonable and practical measures to prevent or minimise that biosecurity risk (entry, establishment, spread) and any adverse effects from dealing with that invasive biosecurity matter.
- (s48), Local Government is responsible for ensuring invasive biosecurity matter is managed within its Local Government Area, in compliance with the Act.
- (s53) Local Government must have a biosecurity plan in place for the management of Invasive Biosecurity Matter within its Local Government Area.
- Invasive Biosecurity Matter includes those listed in Schedule 1 Prohibited Matter (parts 3 & 4) and Schedule 2 Restricted Matter (part 2), categories 1-7. The GBO also applies to locally declared and non-declared Invasive Biosecurity Matter.

The Invasive Pest Plant Incentive Program will provide Local Government with a voluntary agreement, as a preliminary alternative to biosecurity compliance procedures (carrot before the stick). Actions will be supported by Local Government incentives as to reward the active due diligence of participating landholders with the provision of best practice tools and or services (herbicides, applicators, funding support etc.).

Landholder adoption and commitment to the Local Government incentive program, particularly among catchment based neighbours is envisaged to automatically create (non-incorporated) catchment based landholder groups who are actively implementing best practice to address biosecurity obligations. Therefore, greatly increase the potential for attracting further incentive funding (Local, State or Commonwealth) by means of presenting a collaborative, low risk, high return and protected catchment based biosecurity investment.

Local Government will allow two years for Shire landholders to sign and implement the incentive agreement (or other agreed measures) prior to implementation of biosecurity compliance procedures under the Act where necessary. Individual landholders or companies may negotiate on variations to the program and still become eligible for potential incentives where variations remain consistent with best practice and obligations under the *Biosecurity Act 2014*.

The Pest Advisory Group (PAG) will monitor, review and evaluate the effectiveness of the incentive program, its actions and incentive investments annually.

# McKinlay Shire Council Invasive Pest Plants Incentive Program Agreement

To participate in the Invasive Pest Plant Incentive Program, landholders will be required to complete an Invasive Pest Plant Incentive Program Agreement, which commits landholders to the adoption of its actions and obligations under the *Biosecurity Act 2014*. On signing the agreement, landholders will be eligible for incentive tools, herbicides and funding support services.

Name:	Property Name / PIC):	
Position Title:	Address:	
Phone:	Email:	

Table 48: Landholders Invasive Pest Plants Incentive Program

	Landholders Invasive Pest Plants Incentive Program
Management Obligation	Reasonable and Practical Actions
(s23) All persons who deal with Invasive Biosecurity Matter, a carrier or carries out an activity posing a biosecurity risk has a General Biosecurity Obligation and must "reasonably ought to know".	Implement "reasonable and practical" measures to ensure stakeholders ("reasonably ought to know") are aware of pests, their risks, impacts and General Biosecurity Obligations for management (i.e. defined protocol, practices and actions for prevention, surveillance, reporting, monitoring, containment, best practice management and available services).  • Establish an education and awareness program targeting employees, contractors, visitors etc. to promote pest awareness, including protocol, practices and actions to facilitate compliance with general biosecurity obligations.  I. Disseminate educational materials such as Biosecurity fact sheets, pest fact sheets, pest posters, field guides, best practice guides and available services or incentives as listed below.  II. Disseminate educational material via toolbox talks, email lists, offices, rec rooms, social media platforms, property signage or by other means as necessary.  (*Education and awareness actions are further described in the McKinlay Shire Biosecurity Plan 2019 (Section 2: strategic Program 6 - Education and awareness)  • Implement a pest data capture program to support "reasonably ought to know" and on farm biosecurity plans.  I. Map invasive pest plants to define pest presence and monitor pest distribution and density.  II. Collect invasive plant plants control data adequate for asset management review and evaluation.  • Support staff training, accreditation and licensing (herbicides, clean downs, workshops etc.).
(s23) Prevent or minimise the likelihood of spread (entry and establishment) by carriers or carrying out an activity (biosecurity event).	Implement "reasonable and practical" prevention measures to minimise the likelihood of spread by carriers or by carrying out an activity.  Use Invasive Biosecurity Matter Hygiene Declarations (Appendix 9) for carriers entering or exiting the property or shire.  Implement property and /or site access biosecurity signage.  Establish clean down sites and implement clean down protocol and practices for staff, contractors and visitors (high-risk carriers).  Conduct inspections of high-risk carriers (i.e. Contractors machinery, vehicles, livestock, fodder, visitors, hunters etc.).  Contain fodder to designated feeding areas.  Implement stock holding periods for potentially contaminated stock.  Remove high-risk pests along high-risk roads or areas posing risk by carriers.  Prevent the deliberate keeping or intentional transport, sale, dispersal or disposal of Restricted or Prohibited Matter.  Implement "reasonable and practical" prevention, surveillance and reporting measures to minimise the likelihood of spread (entry and establishment) of potentially new or prohibited pests.  Implement prevention, surveillance and reporting protocol for new Restricted or Prohibited Matter into general operational activities (mustering, maintenance programs etc).  Report and or contain suspected Prohibited Matter or potentially new invasive biosecurity matter incursions.
(s23) Prevent or minimise the likelihood of spread (biosecurity risk) by natural processes and adverse effects (biosecurity event) to a biosecurity consideration.	<ul> <li>Implement "reasonable and practical" measures for preventing or minimising natural spread risk.</li> <li>Implement a weed free, property boundary buffer zone to contain and minimise natural spread (of all invasive pest plants listed within the McKinlay Shire Biosecurity plan 2019) from outside of the property boundary: minimum of 40m from all boundaries, including minimum 10m either side of the bed and banks of a watercourse, 250m upstream from a property boundary.</li> <li>Implement property and site containment measures for new (Restricted, locally declared and non-declared) invasive pest plant incursions in accordance with catchment based management objectives (Prevention, Eradication and Containment A) as listed within the McKinlay Shire Biosecurity Plan 2019, Section 4: Pest Programs.</li> </ul>
(s23) Prevent or minimise adverse effects (any and significant) to a biosecurity consideration.	<ul> <li>Implement "reasonable and practical" best practice control measures to prevent or minimise (any and significant) adverse effects.</li> <li>Target invasive pest plants listed as "Significant" within McKinlay Shire Biosecurity plan 2019 in accordance with catchment based management objectives (Section 4: Pest Programs).</li> <li>Implement catchment management objectives for all invasive pest plants in accordance with legislated requirements and best practice management (registered herbicides, approved methods and applications, timing, cost benefit, etc.).</li> <li>Participate in Local Government incentive programs in collaboration with neighbours to form catchment groups, align commitments and attract funding.</li> </ul>

/We, of of of am the person responsible for management of the	property described above and hereby agree to
participate in the McKinlay Shire Council Invasive Pe actions listed above in Table 48. I acknowledge signi	est Plant Incentive Program and commit to adopting its ing the agreement and implementation of its actions in the risk and adverse effects of invasive pest plants of
iignature:	Date:
Local Gover	nment Checklist
Local Government is to provide:	
Reasonable and practical actions list (Table 48).	
☐ Invasive Biosecurity Matter Hygiene Declaration (Ap	pendix 9). ment objectives including the linking continuum of activity
and threshold matrix (Figure 6).	ment objectives including the linking continuum of activity
☐ Catchment based Invasive Pest list (Appendix 5) and	McKinlay Shire Catchment Map (Figure 3).
<ul><li>McKinlay Shire Pest Alert List (Appendix 10).</li><li>Biosecurity Act fact sheets (GBO, Restricted and Prol</li></ul>	hibited Matter obligations).
☐ Pest fact sheets. (https://www.daf.qld.gov.au/business-priorities/biosecurity/inva	
Landholder is to provide:	
<ul><li>Signed agreement.</li><li>Property map (from on farm biosecurity plan) showi plants.</li></ul>	ng existing distribution and density of invasive pest
Incentives available to landholders:	
Registered herbicide for approved application metho	
<ul><li>Herbicide applicator to support application of registe</li><li>Funding support.</li></ul>	erea nerbiciaes.
*Available to Shire landholders/landholdings or catchment group	is participating in incentive programs and targeting "Significant" pest external funding opportunities become available to Local Government.
Name of Council's Authorised Officer	
	Date:
*Local Government will collect and collate signed property agreement	ts, maps and record incentives provided on a register to be stored within

# McKinlay Shire Council Invasive Pest Animals Incentive Program

The McKinlay Shire Invasive Pest Animal Incentive Program has been established to facilitate a (shared) reasonable and practical level of commitment for the effective management of invasive pest animals across the Local Government Area.

The Invasive Pest Animal Incentive Program has been developed through the collective input of obligated landholders from across the Local Government Area (McKinlay Shire Pest Advisory Group) during the McKinlay Shire Biosecurity Plan 2019 consultation and planning process (Sections 2, 3 and 4).

The Program defines agreed, reasonable and practical (feasible and achievable) actions to set clear direction among landholders for the effective management of risk and impacts associated with invasive pest animals, consistent with obligations listed under the *Biosecurity Act 2014* and linking overarching frameworks.

# Responsibilities under the Biosecurity Act 2014:

- General Biosecurity Obligation (s23): All persons who deals with Invasive Biosecurity Matter or a carrier, or carries out an activity that poses or is likely to pose a biosecurity risk, if the person knows or reasonably ought to know, has a General Biosecurity Obligation. Obligated persons must take all reasonable and practical measures to prevent or minimise that biosecurity risk (entry, establishment, spread) and any adverse effects from dealing with that invasive biosecurity matter.
- (s48), Local Government is responsible for ensuring invasive biosecurity matter is managed within its Local Government Area, in compliance with the Act.
- (s53) Local Government must have a biosecurity plan in place for the management of Invasive Biosecurity Matter within its Local Government Area.
- Invasive Biosecurity Matter includes those listed in Schedule 1 Prohibited Matter (parts 3 & 4) and Schedule 2 Restricted Matter (part 2), categories 1-7. The GBO also applies to locally declared and non-declared Invasive Biosecurity Matter.

The Invasive Pest Animal Incentive Program will provide Local Government with a means to facilitate consistency with the Act and enhance best practice delivery to maximise outcomes from existing Local Government invasive pest animal incentive investments (1080 baiting services, scalp bounty and funding support etc.).

Individual landholders or companies may negotiate on variations to the program and still become eligible for incentives where variations remain consistent with best practice and obligations under the Act. Local Government will allow two years for Shire landholders to implement the incentive program (or other agreed measures) prior to Local Government review of incentive investment allocations.

Landholder adoption and commitment to the Local Government incentive program and its delivery methodology, particularly among catchment based neighbours is envisaged to automatically create (non-incorporated) catchment based landholder groups who are actively implementing best practice to address biosecurity obligations. Therefore, (where targeting catchment based "Significant" pests) will greatly increase the potential for attracting further incentive funding (Local, State or Commonwealth) by means of presenting a collaborative, low risk, high return and protected catchment based biosecurity investment.

The Pest Advisory Group (PAG) will monitor, review and evaluate the effectiveness of the incentive program, its actions and incentive investments annually.

# McKinlay Shire Council Invasive Pest Animals Incentive Program Agreement

To participate in the Invasive Pest Animals Incentive Program, landholders will be required to complete an Invasive Pest Animals Incentive Program Agreement, which commits landholders to the adoption of its actions, obligations under the Biosecurity Act 2014 and legal requirements pertaining to the implementation of Local Government incentives such as; animal welfare (Animal Care and Protection Act 2001), best practice pest animal control methods (COP's and SOP's) and ethical use of pesticides (Health (Drugs and Poisons) Regulation 1996).

Name:	Property Name / PIC):
Position Title:	Address:
Phone:	Email:

	ers Invasive Pest Animals Incentive Program  Invasive Pest Animals Incentive Program
Adama and Obligation	
Management Obligation	Reasonable and Practical Actions  Implement "reasonable and practical" measures to ensure stakeholders ("reasonably ought to know") are aware of pests, their risks, impacts and General Biosecurity Obligations for management (i.e. defined protocol, practices and actions for prevention,
(s23) All persons who deal with Invasive Biosecurity Matter, a carrier or carries out an activity posing a biosecurity risk has a General Biosecurity Obligation and must "reasonably ought to know".	<ul> <li>surveillance, reporting, monitoring, containment, best practice management and available services).</li> <li>Establish an education and awareness program targeting employees, contractors, visitors etc. to promote pest awareness, including protocol, practices and actions to facilitate compliance with general biosecurity obligations.</li> <li>I. Disseminate educational materials such as <i>Biosecurity Act 2014</i> fact sheets, pest fact sheets, best practice research, SOP's, COP's, available services and best practice delivery methodology as listed below.</li> <li>II. Disseminate educational material via toolbox talks, during 1080 programs, email lists, offices, rec rooms, social media platforms, property signage or by other means as necessary.</li> <li>Implement a pest data capture program to support "reasonably ought to know" and on farm biosecurity plans.</li> <li>I. Map invasive pest animals to define pest presence and monitor pest distribution and density.</li> <li>II. Collect invasive plant animal impact and control data adequate for an asset management review and evaluation.</li> <li>Support staff training, accreditation and licensing (i.e. Pest identification, herbicides, pesticides, clean downs, best practice etc.).</li> </ul>
(s23) Prevent or minimise the likelihood of spread (entry and establishment) by carriers or carrying out an activity (biosecurity event).	<ul> <li>Implement "reasonable and practical" prevention measures to minimise the likelihood of spread by carriers or by carrying out an activity.</li> <li>Use Invasive Biosecurity Matter Hygiene Declarations (Appendix 9) for carriers entering or exiting the property or shire.</li> <li>Implement property and /or site access biosecurity signage.</li> <li>Establish clean down sites and implement clean down protocol and practices for staff, contractors and visitors (high-risk carriers).</li> <li>Conduct inspections of high-risk carriers (i.e. Contractors machinery, vehicles, livestock, fodder, visitors, hunters etc.</li> <li>Prevent the deliberate keeping or intentional transport, sale, dispersal or disposal of Restricted or Prohibited Matter.</li> <li>Implement "reasonable and practical" prevention, surveillance and reporting measures to minimise the likelihood of spread (entrand establishment) of potentially new or prohibited pests.</li> <li>Implement prevention, surveillance and reporting protocol for new Restricted or Prohibited Matter into general operational activities (mustering, maintenance programs etc).</li> <li>Report and or contain suspected Prohibited Matter or potentially new invasive biosecurity matter incursions.</li> </ul>
(s23) Prevent or minimise the likelihood of spread (biosecurity risk) by natural processes and adverse effects (biosecurity event) to a biosecurity consideration.	Implement "reasonable and practical" measures for preventing or minimising natural spread risk.  Implement pest animal control programs (baiting / trapping / Shooting) targeting critical habitats (wild dogs and feral pigs) and critical focal points (wild dogs) of pest animals with consideration to (home range) property boundaries to minimise connectivity and natural spread outside property boundaries.  Implement property and site containment measures for new (Restricted, locally declared and non-declared) invasive pest animal incursions in accordance with catchment based management objectives (Prevention, Eradication and Containment A) as listed within the McKinlay Shire Biosecurity Plan 2019, Section 4: Pest Programs.
(s23) Prevent or minimise adverse effects (any and significant) to a biosecurity consideration.	<ul> <li>Implement "reasonable and practical" best practice control measures to prevent or minimise (any and significant) adverse effect:</li> <li>Target invasive pest animals listed as "Significant" within the McKinlay Shire Biosecurity plan 2019 in accordance with catchment based management objectives (Section 4: Pest Programs).</li> <li>Implement catchment based management objectives for all invasive pest animals in accordance with pest animal welfare legislation and best practice management (approved methods, registered products and applications, timing, cost benefit, etc.).</li> <li>Implement council incentive programs (1080 programs) in accordance with best practice delivery methodology.</li> <li>Feral Pigs - Target protein deficient periods (Sept-Dec). Utilise and contain available proteins such as grains or existing carcasses as permitted under the Act (S46(A)(6)(b)(2)). Conglomerate 500gm meat baits (and or dyed grains) within the contained pre feed area or pig only feeding device to exclude livestock and non-target species from accessing bait material. Target areas with consideration to connectivity (home range during protein deficient periods, distance from waters and ideal habitat) and environmental variables (night-time wind direction).</li> <li>Wild Dogs - Target optimal periods such as mating (March-May) or pup dispersal (Sept-Dec). Consider connectivity to critical focal points (intersections, carcasses, yards, water points etc.) including roads at or adjacent to critical habitats (ridges, creeks, rivers, areas of high resources, etc.) with consideration to environmental factors (night-time wind direction, seasonal use of habitats). Use 125gm baits, prepared using gloves to minimise scent, place baits (preferably buried or replicating a cache site) at active focal point: Use of dog urine or curiosity lures is recommended.</li> <li>Feral Cat - Target specific programs require optimum periods for efficiency (seeking of carrion in drought or post fire). Use 125gm baits,</li></ul>

articipate in the McKinlay S actions listed above in Ta tions in their entirety will est animals on lands under	of, declared for management of the property described above and hereby agrees. Shire Council Invasive Pest Animal Incentive Program and commit to able 49. I acknowledge signing the agreement and implementation of be a means to prevent or minimise the risk and adverse effects of in my responsibility in accordance my obligations under the <i>Biosecurit</i> as for animal welfare and the ethical use of pesticides.	e to adoptin f its ivasive
gnature:	Date:	
		$\overline{}$
Local Government Che	ecklist	
Local Government is to p	provide:	
Reasonable and practic		
	atter Hygiene Declaration (Appendix 9). ent based) threshold management objectives including the linking continuu	m of
activity and threshold n		111 01
	sive Pest list (Appendix 5) and McKinlay Shire Catchment Map (Figure 3).	
☐ McKinlay Shire Pest Ale	ert List (Appendix 10). eets, Pest animal fact sheets, COP's, SOP's and best practice research.	
	/business-priorities/biosecurity/invasive-plants-animals/fact-sheets).	
Landholder is to provide	e:	
☐ Signed agreement.		
	farm biosecurity plan) showing existing pest distribution and density.	
☐ Wild dog impact data (i	ir available).	
Incentives available to la	andholders:	
■ 1080 Baiting Services  *Available to Shire landholde	ers/landholdings (>5km from townships) as a Local Government incentive. Aerial baiting must	he in
	leration of best practice on ground baiting methodology as defined above.	
☐ Aerial Baiting Service		
*An aeroplane will be made a	available to all Shire landholders (as an additional Local Government incentive) for the distribu und bait delivery methodology as defined above.	ution of
· · · · · · · · · · · · · · · · · · ·	and balt delivery methodology as defined above.	
☐ Wild Dog Scalps  *Available to all Shire landbol	olders/landholdings participating in the incentive program agreement (\$32).	
_	ndersynantanionaligs participating in the incentive program agreement (\$52).	
	ers/landholdings or catchment groups participating in incentive programs and targeting "Signif Kinlay Shire Biosecurity Plan 2019, as external funding opportunities become available to Local	
Name of Council's Autho	orised OfficerSigned:	

# **APPENDIX 9: INVASIVE BIOSECURITY MATTER DECLARATION**

# **INVASIVE BIOSECURITY MATTER DECLARATION**

# PART 1: DETAILS OF OBLIGATED PERSON (s23)

The person dealing with invasive biosecurity matter, a carrier (s17) or carrying out an activity posing a biosecur	ity
risk (s16), of causing a biosecurity event (s14) under the Biosecurity Act 2014.	

Name:	Bı	Business Name/Property):					
osition Title:	Ac	Address: State:					
Phone: Email:							
RT 2: BIOSECURITY RISK activity and carrier posing							
The "Activity" posing a b	iosecurity risk:						
The "Carrier" posing a bi	osecurity risk:						
Person Truck	Machinery	Vehicle Livestock	Fodder Seed/Grain				
Gravel/Sand/Soil	Mulch Wate	er 🔲 Other					
_	_	_					
s the carrier been; in conta	ct with, moved through		used in a place where invasive				
the carrier been; in contacts as the carrier been; in contacts as carrier.  To the best of your know Biosecurity Matter:  Yes Likely N  If "Yes" or "Likely" then In	ct with, moved through tive material) is present ledge, are one or more to, I certify carrier(s) to ist the carrier(s) and do	e "Carriers" likely to be co	ed, attached to or be contained in, ontaminated with Invasive aminants and biosecurity risk.				
the carrier been; in contasecurity matter (reproduct carrier.  To the best of your know Biosecurity Matter:	ct with, moved through live material) is present ledge, are one or more	e "Carriers" likely to be co	ed, attached to or be contained in, ontaminated with Invasive aminants and biosecurity risk.				
the carrier been; in contains the carrier been; in contains the carrier been; in contains the carrier.  To the best of your know Biosecurity Matter:  Yes Likely N  If "Yes" or "Likely" then be	ct with, moved throughtive material) is present ledge, are one or more lo, I certify carrier(s) to list the carrier(s) and de Likelihood of conta	e "Carriers" likely to be co	ed, attached to or be contained in, ontaminated with Invasive aminants and biosecurity risk.				
s the carrier been; in contacts of the carrier.  To the best of your know Biosecurity Matter:  Yes Likely N  If "Yes" or "Likely" then In	ct with, moved throughtive material) is present ledge, are one or more lo, I certify carrier(s) to list the carrier(s) and de Likelihood of conta	e "Carriers" likely to be co	ed, attached to or be contained in, ontaminated with Invasive aminants and biosecurity risk.				
To the best of your know Biosecurity Matter:  Yes Likely N  If "Yes" or "Likely" then I	ct with, moved throughtive material) is present ledge, are one or more lo, I certify carrier(s) to list the carrier(s) and de Likelihood of conta	e "Carriers" likely to be co	ed, attached to or be contained in, ontaminated with Invasive aminants and biosecurity risk.				
s the carrier been; in contacts of the carrier.  To the best of your know Biosecurity Matter:  Yes Likely N  If "Yes" or "Likely" then In	ct with, moved throughtive material) is present ledge, are one or more lo, I certify carrier(s) to  ist the carrier(s) and de  Likelihood of conta  High Medium	te "Carriers" likely to be combined be clean and free of contact the likelihood included incl	ed, attached to or be contained in, ontaminated with Invasive aminants and biosecurity risk.  ding the potential contaminants: asive Biosecurity Matter				

# **PART 4: PREVENTION MEASURES**

If answered	"Yes" or	"Likely"	in Part 3:	Contaminan	t, what	"reasonab	le and Prac	ctical"	measures	have bee	n taken
to prevent o	r minim	ise the bi	iosecurity	risk and like	lv conse	auences o	f the biose	curity	event.		

Prevention Measures taken  Wash/Clean down Quarantine period Chemical treated Covered Enclosed  Certified clean and inspected Nil Other List actions:  Actions Requested by Recipient:
If answered "Yes" and "high" likelihood in Part 3: Contaminant.  Do you have a permit to keep, move, distribute or dispose of the invasive biosecurity matter?
Yes No  Permit Description:
PART 5: MOVEMENT DETAILS
Movement Date (from):to:to:
Movement Location (from):
(to):
PART 6: DECLARATION
I, of
Signature: Date:
PART 7: INSPECTION AND CERTIFICATION (Inspector/landholder/employer use only).
Certified Clean Contaminated (Details)
Name of Inspector (Signed): Date of Inspection:

# **APPENDIX 10: MCKINLAY SHIRE PEST ALERT LIST**

Report New Non Declared, Restricted or Prohibited pests to McKinlay Shire Council's, Authorised Officer – Colin Malone (07) 47 467 166.

# **McKinlay Shire Pest Alert List**

Table 50: McKinlay Shire Pest Animal Alert List

Invasive Pest Animal Alert List					
Invasive Biosecurity Matter	Pest Name	Biosecurity Act 2014 and Local law Declaration	Description, Risk and Current Distribution		
	Singapore Ant (Monomorium destructor)	Not Declared (This is not a pest alert species although a pest to watch)	<ul> <li>Singapore ants are 2-3mm long with six legs and have a nasty bite that will burn skin.</li> <li>Singapore ants predominantly seek out high protein food sources although will also feed on fats and sugars.</li> <li>Singapore ants can chew through fabrics, rubber and plastics to source food.</li> <li>They pose significant risk through their ability to damage electrical insulation and electrical components of homes, cars and electrical appliances. They have also been known to cause house fires.</li> <li>Singapore ants have been known to be spread by contaminated carriers such as transportation of groceries, household goods, also by vehicles, caravans, trailers and other materials containing nests.</li> <li>Singapore ants are currently present in Julia creek urban areas and are found in most rural townships across the Gulf region.</li> </ul>		

Table 51: McKinlay Shire Pest Plant Alert List

Invasive Pest Plant Alert List					
Invasive Biosecurity Matter	Pest Name	Biosecurity Act 2014 and Local law Declaration	Description, Risk and Current Distribution		
	Belly-ache bush (Jatropha gossypiifolia)	Restricted (Category 3)	<ul> <li>Bellyache bush is a sticky shrub 2.5–4 m tall, leaves are purple in colour when young with 3 lobes and turning bright green with up to 5 lobes when mature. The flowers are small, red with yellow centres, with seeds being 12mm oval shaped, sticky and explode which spreads seed up to 5m.</li> <li>Belly-ache bush forms dense stands along creeks and rivers and the fruits are poisonous to humans and animals.</li> <li>Belly-ache bush is spread by fruit eating birds, water, sticking to livestock, native animals or spread by machinery and by people for use as an ornamental plant.</li> <li>Belly-ache bush is present in the Flinders, Richmond, Cloncurry, Carpentaria and Burke Shire Council Local Government Areas. It is currently within the upper catchment of the Flinders River both in the Flinders and Richmond Shires.</li> </ul>		
	Giant rats tail grass (Sporobolus pyramidalis & S. natalensis)	Restricted (Category 3)	<ul> <li>Giant rats tail grass is a robust, tufted, perennial grass which grows 0.6–1.7 m tall with a seed head of up to 45 cm long and 3 cm wide. Seed head shape changes from a 'rat's tail' when young to an elongated pyramid shape at maturity. It can be difficult to distinguish from other pasture grasses before maturity. The seed heads can produce over 80,000 seeds per spike.</li> <li>Giant rats tail grass can affect cattle health and reduce pasture productivity due to its low palatability when mature. It rapidly dominates and out-competes desirable pastures and can be difficult to control.</li> <li>Giant rats tail grass is commonly spread through fodder, by livestock and contaminated seed.</li> <li>Giant rats tail grass is present in the Mareeba and Tablelands Shire Council areas where it is commonly bailed with fodder. It is also currently in the Richmond Shire Council Local Government Area.</li> </ul>		
	Salvinia (Salvinia molesta)	Restricted (Category 3)	<ul> <li>Salvinia is a free-floating aquatic fern, with small, spongy, green leaves positioned in pairs along a stem. Young leaves are 12mm wide, when mature the leaves become thick and fold at the mid-rib. Leaves form root trails which resemble wet hair.</li> <li>Salvinia affects water quality, forms heavy weed cover and can cause up to four times more water evaporation lost by transpiration through the leaves during summer. Irrigation and water flow is reduced due to the restrictive action of the roots, which in turn increase pumping times and costs. Dense mats interfere with swimming, make fishing impossible and it displaces native aquatic plants, birds and animals.</li> <li>Salvinia is mainly spread by boats or water sport equipment and by people who empty aquariums and ponds into waterways.</li> <li>Salvinia is currently present in Mt Isa and many coastal Local Government areas.</li> </ul>		

# APPENDIX 11: MCKINLAY SHIRE COUNCIL BIOSECURITY SURVEILLANCE PROGRAM

TBC